

WASHINGTON COUNTY OREGON

PROPOSED LAND USE ORDINANCE NO. 897 Individual and General Notice 2023-03 July 21, 2023

The Washington County Planning Commission and Board of Commissioners will soon consider proposed **Ordinance No. 897**. Listed below is a description of the ordinance, hearing dates and other relevant information. If you have any questions about the ordinance, or if you would like additional information, please contact Long Range Planning at 503-846-3519 or lutplan@washingtoncountyor.gov.

ORDINANCE PURPOSE AND SUMMARY:

Ordinance No. 897 would amend the Comprehensive Framework Plan for the Urban Area (CFP), Rural/Natural Resource Plan (RNRP), and Bull Mountain Community Plan to reflect a recent Metro Urban Growth Boundary (UGB) land exchange resulting in a UGB expansion in Washington County to add land known as River Terrace 2.0.

Who is Affected

Residents, businesses and property owners in unincorporated Washington County.

What Land is Affected

Entirety of River Terrace West and South Urban Reserve Area (also known as Urban Reserve Area 6C).

PUBLIC HEARING INFORMATION:

Hearings are scheduled for the dates and times below. For information about the meetings and how to testify, please see the following webpages or call 503-846-3519.

Planning Commission: <u>https://www.washingtoncountyor.gov/lut/planning/planning-</u> <u>commission</u>

Board of Commissioners: https://washingtoncounty.civicweb.net/Portal

Planning Commission 6:30 p.m. Board of Commissioners

6:30 p.m. (Aug. 16, 2023) **10 a.m.** (Oct. 3, 2023)

Planning Commission meetings are conducted virtually on Zoom and Board meetings are hybrid (in person and virtually on Zoom). Check one week prior to the meeting date to confirm meeting location details.

In person hearings are in the auditorium of the Charles D. Cameron Public Services Building, 155 N. First Ave., Hillsboro

Department of Land Use & Transportation Planning and Development Services • Long Range Planning 155 N First Ave, Suite 350, MS14, Hillsboro, OR 97124-3072 phone: 503-846-3519 | www.washingtoncountyor.gov/lut | lutplan@washingtoncountyor.gov At its Oct. 3 public hearing, the Board may choose to adopt the ordinance, make changes to it, continue the hearing to a future date, or reject the ordinance. If adopted Oct. 3, it would become effective Nov. 3, 2023.

KEY PROVISIONS:

- Removes designations for land use districts, Goal 5 resources and urban reserves in UGB expansion areas from the RNRP.
- Adds designation for land use district, significant natural and cultural resources and parking maximum in UGB expansion areas to the Bull Mountain Community Plan and associated subarea.
- Makes minor amendments to the CFP to reflect the addition of UGB expansion areas to the urban area.

AFFECTED LAND USE PLANNING DOCUMENTS:

Comprehensive Framework Plan for the Urban Area

Policy 41, Urban Growth Boundary Expansions

Rural/Natural Resource Plan

- Rural Land Use Districts Map
- Goal 5 Resources Map
- Urban and Rural Reserves Map

Community Plan(s)

Bull Mountain

HOW TO SUBMIT COMMENTS:

Washington County is committed to broad community engagement and transparency of government. For meetings that are conducted via Zoom, advance registration is recommended to provide testimony on agenda items or additional communication at designated times.

For Planning Commission registration and contact information, please visit the Planning Commission webpage: https://www.washingtoncountyor.gov/lut/planning/planning-commission

For Board registration instructions and contact information, please visit the How to Testify webpage: <u>Board of County Commissioners (BCC)</u> | <u>Washington County, OR (washingtoncountyor.gov)</u>

Staff Contact

Todd Borkowitz, Associate Planner, todd_borkowitz@washingtoncountyor.gov, 503-846-3593

The ordinance is available for review on the Land Use Ordinances webpage: <u>https://www.washingtoncountyor.gov/lut/land-use-ordinances-progress</u>

The ordinance will be available for review at the following locations:

- Department of Land Use & Transportation
- Cedar Mill Community Library and Tigard Public Library
- Community Participation Organizations (CPOs), call 503-846-6288

			JUL 1 2 2023				
1	BEFORE THE BOARD OF COU	Washington County County Clerk					
2	FOR WASHINGTON COUNTY, OREGON						
3	An Ordinance Amending the Comprehensive						
4	ORDINANCE 897	Framework Plan for the Urban Area, the Rural/Natural Resource Plan and Bull Mountain Community Plan to Reflect the River Terrace					
5			owth Boundary Expansion Area.				
6	The Board of County Commissioners of Washington County, Oregon ("Board")						
7	ordains as follows:						
8	SECTION 1						
9	A. The Board recognizes that the Comprehensive Framework Plan for the Urban						
10	Area (Volume II) was readopted with amendments on September 9, 1986, and subsequently						
11	amended by Ordinance Nos. 343, 382, 432, 459, 471, 480, 483, 516-517, 526, 551, 555, 561,						
12	571-572, 588, 590, 598, 608-610, 612-615, 620, 624, 631-632, 637, 643, 649, 662, 666, 669,						
13	671, 683, 686, 694, 712, 726, 730, 732-733, 739, 742, 744-745, 753, 758, 764, 769, 771, 775,						
14	785, 788-790, 796, 799, 802, 805, 809, 813-814, 820, 822, 828, 838, 843, 857, 865, 866, 886,						
15	and 889.						
16	B. The Board recognizes that the Rural	/Natural Resource Plan Elemer	nt of the				
17	Comprehensive Plan (Volume III) was readopted with amendments, by way of Ordinance						
18	No. 307, and subsequently amended by Ordinance Nos. 342, 383, 411-412, 458-459, 462,						
19	480, 482, 499, 539, 547, 572, 574, 578, 588, 598, 606, 609, 615, 628-631, 637, 643, 648-649,						
20	653, 662, 671, 686, 733, 740, 753, 764, 772, 776, 785, 796, 809, 813-814, 822, 824, 828, 840,						
21	854, 865, and 869.						
22	///						
Page	1 – ORDINANCE 897		23-8697				

WASHINGTON COUNTY COUNSEL 155 N. First Avenue, suite 340, ms24 HILLSBORO, OR 97124 PHONE: 503 846-8747 - FAX: 503 846-8636

FILED

1

2

3

C. The Board recognizes that the Bull Mountain Community Plan was adopted by Ordinance Nos. 263 and 265 and subsequently amended by Ordinance Nos. 368, 420, 480, 487, 547, 551, 552, 588, 610, 615, 659, 666, 783, 785, 799, 865, and 869.

D. As part of its ongoing planning efforts Washington County staff identified the need to update the Comprehensive Framework Plan for the Urban Area, Rural/Natural Resource Plan and Bull Mountain Community Plan to reflect recent decisions by Metro Council (Ordinance 23-1488) and the Department of Land Conservation and Development (Order #001934) regarding expansion of the Urban Growth Boundary (UGB) in the River Terrace 2.0 area in Washington County. The Board recognizes that such changes are necessary from time to time for the benefit and welfare of the residents of Washington County, Oregon.

E. Under the provisions of Washington County Charter Chapter X, the Department of Land Use and Transportation has carried out its responsibilities, including preparation of notices, and the County Planning Commission has conducted one or more public hearings on the proposed amendments and has submitted its recommendations to the Board. The Board finds that this Ordinance is based on those recommendations and any modifications made by the Board, as a result of the public hearings process.

F. The Board finds and takes public notice that it is in receipt of all matters and information necessary to consider this Ordinance in an adequate manner and finds that this Ordinance complies with the Statewide Planning Goals, the standards for legislative plan adoption as set forth in Chapters 197 and 215 of the Oregon Revised Statutes, the Washington ///

Page 2 – ORDINANCE 897

WASHINGTON COUNTY COUNSEL 155 N. First Avenue, suite 340, ms24 Hillsboro, OR 97124 Phone: 503 846-8747 - Fax: 503 846-8636 23-8697

1	County Charter, the Washington County Community Development Code, and the Washington				
2	County Comprehensive Plan.				
3	SECTION 2				
4	The following exhibits, attached hereto and incorporated herein by reference, are				
5	adopted as amendments to the designated documents as follows:				
6	A. Exhibit 1 (1 page), amends the Comprehensive Framework Plan for the				
7	Urban Area, Policy 41, Urban Growth Boundary Expansions, Map A: Future Development				
8	Areas.				
9	B. Exhibit 2 (3 pages), amends the following maps of the Rural/Natural Resource Plan:				
10	1. 'Rural Land Use Districts' Map;				
11	2. 'Goal 5 Resources' Map; and				
12	3. 'Urban and Rural Reserves' Map.				
13	C. Exhibit 3 (6 pages), amends portions of the Bull Mountain Community Plan:				
14	1. 'Background Summary' and 'Subareas' text;				
15	2. 'Subareas' Map;				
16	3. 'Land Use Districts' Map;				
17	4. 'Significant Natural and Cultural Resources' Map; and				
18	5. 'Parking Maximum Designations' Map.				
19	SECTION 3				
20	All other Comprehensive Plan provisions that have been adopted by prior ordinance,				
21	which are not expressly amended or repealed herein, shall remain in full force and effect.				
22	///				
Page	23-8697 23-8697				
	WASHINGTON COUNTY COUNSEL				

155 N. First Avenue, suite 340, ms24 Hillsboro, OR 97124 Phone: 503 846-8747 – Fax: 503 846-8636 1

2

3

4

5

6

7

8

SECTION 4

All applications received prior to the effective date shall be processed in accordance with ORS 215.427.

SECTION 5

If any portion of this Ordinance, including the exhibits, shall for any reason be held invalid or unconstitutional by a body of competent jurisdiction, the remainder shall not be affected thereby and shall remain in full force and effect.

SECTION 6

9 The Office of County Counsel and Department of Land Use and Transportation are authorized to prepare planning documents to reflect the changes adopted under Section 2 of 10 this Ordinance, including deleting and adding textual material and maps, renumbering pages 11 or sections, and making any technical changes not affecting the substance of these 12 amendments as necessary to conform to the Washington County Comprehensive Plan format. 13 14 <u>///</u> /// 15 16 17 18 19 20 21 22 Page 4 – ORDINANCE 897

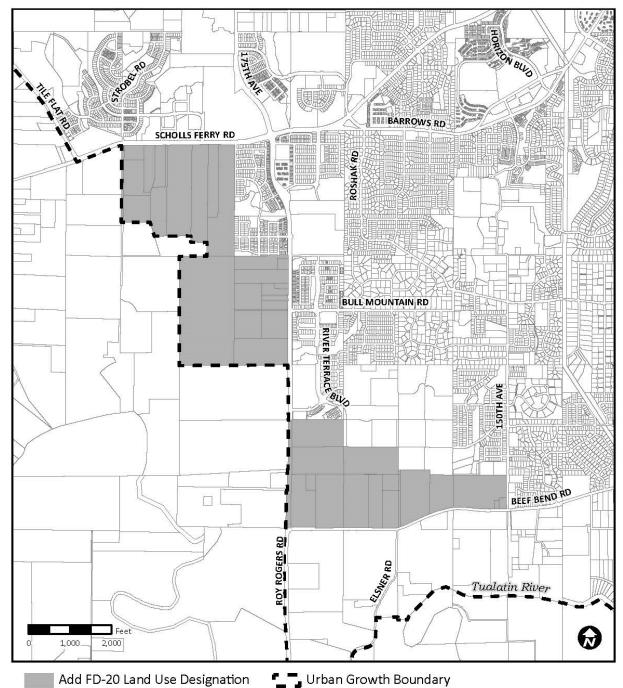
> WASHINGTON COUNTY COUNSEL 155 N. FIRST AVENUE, SUITE 340, MS24 HILLSBORO, OR 97124 PHONE: 503 846-8747 - FAX: 503 846-8636

23-8697

1	SECTION 7							
2	This Ordinance shall take effect thirty (30) days after adoption.							
3	ENACTED this	day of	, 20	, being the	reading			
4	and public hearing before the Board of County Commissioners of Washington							
5	County, Oregon.							
6				JNTY COMMISS FON COUNTY, C				
7		re	K WASHING		KEGON			
8	CHAIR KATHRYN HARRINGTON							
9								
10		RECORDING SECRETARY						
11	READING		<u>PUBLIC H</u>	<u>HEARING</u>				
12	First Second	Fii Se	rst					
13	Third Fourth	Th	1rd					
14	FifthSixth	Fit	th					
15	Vote: <i>Aye:</i>							
16	Recording Secretary:		-					
17	<i></i>							
18								
19								
20								
21								
22								
Page	5 – ORDINANCE 897				23-8697			

WASHINGTON COUNTY COUNSEL

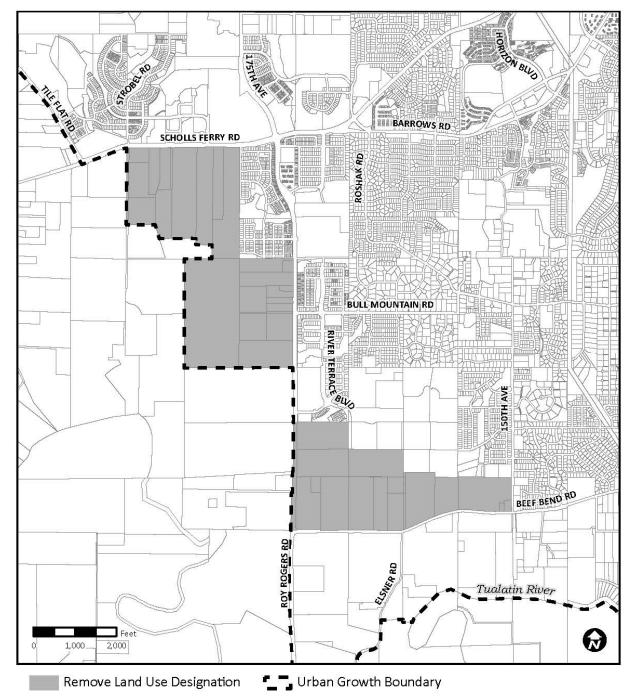
155 N. First Avenue, suite 340, ms24 Hillsbord, OR 97124 Phone: 503 846-8747 – Fax: 503 846-8636 The 'MAP A Future Development Areas' in Policy 41, Urban Growth Boundary Expansions, of the WASHINGTON COUNTY COMPREHENSIVE FRAMEWORK PLAN FOR THE URBAN AREA is amended to reflect the River Terrace 2.0 UGB expansion area as shown:



<u>abcdef</u> Proposed additions <u>abcdef</u> Proposed deletions

Ordinance No. 897 Exhibit 2 July 12, 2023 Page 1 of 3

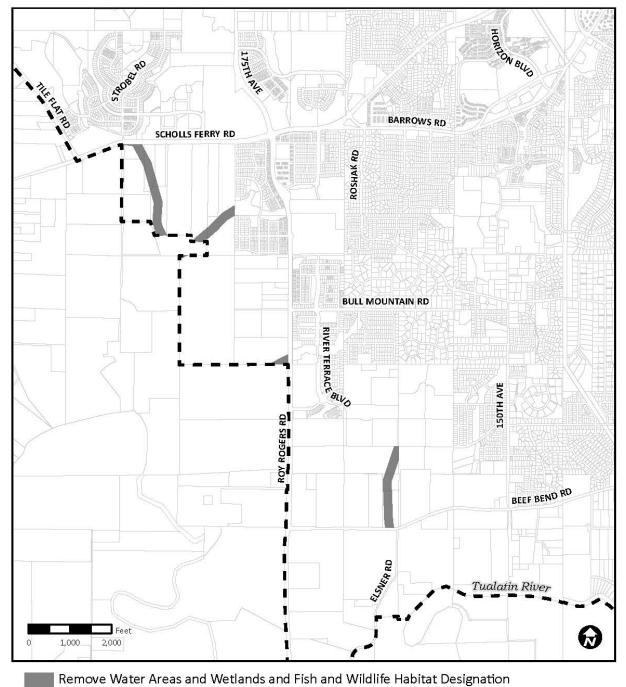
The 'Rural Land Use Districts' Map of the RURAL/NATURAL RESOURCE PLAN is amended to reflect the River Terrace 2.0 UGB expansion area as shown:



<u>abcdef</u> Proposed additions abcdef Proposed deletions

Ordinance No. 897 Exhibit 2 July 12, 2023 Page 2 of 3

The 'Goal 5 Resources' Map of the RURAL/NATURAL RESOURCE PLAN is amended to reflect the River Terrace 2.0 UGB expansion area as shown:

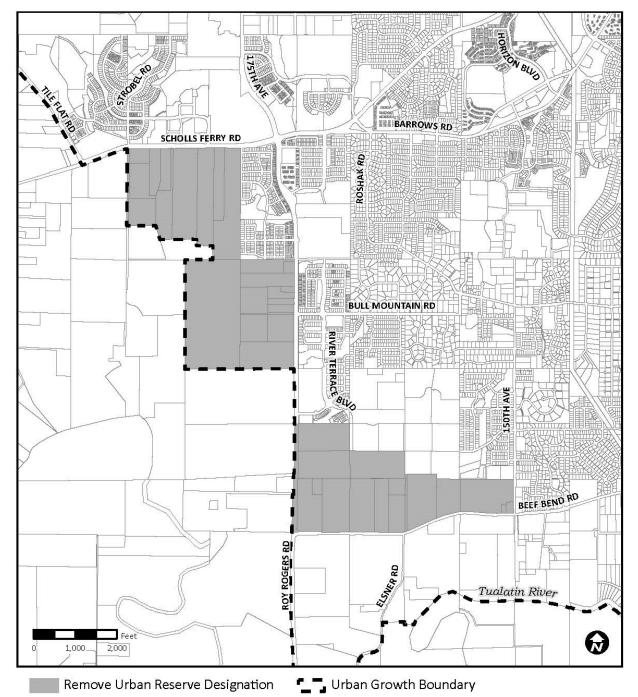


<u>abcdef</u> Proposed additions abcdef Proposed deletions

Urban Growth Boundary

Ordinance No. 897 Exhibit 2 July 12, 2023 Page 3 of 3

The 'Urban and Rural Reserves' Map of the RURAL/NATURAL RESOURCE PLAN is amended to reflect the River Terrace 2.0 UGB expansion area as shown:



<u>abcdef</u> Proposed additions <u>abcdef</u> Proposed deletions Sections of the BULL MOUNTAIN COMMUNITY PLAN are amended to reflect the following:

Background Summary

Planning Area

At the time the Community Plan was adopted in 1982, the planning area encompassed approximately 3.4 square miles and had a 1980 population of 2,158. Between 1983 and 20<u>2318</u>, the planning area was reduced by city annexations and increased by UGB expansions. In 2018, Metro expanded the UGB in <u>2018</u> to include the Beef Bend South Urban Reserve area (also known as Urban Reserve Area 6D) and in 2023 to include River Terrace 2.0 (also known as Urban Reserve Area 6C). This These areas, approximately <u>1.60.82</u> square miles, area has beenwere added to the western portion of the planning area.

Land Use

In 1982, t<u>T</u>he Bull Mountain Community Planning Area was largely undeveloped at this time in 1982. Some large lot residential subdivisions were scattered along the crest of the mountain off Bull Mountain Road; a few more existed along SW 150th Avenue and at the foot of the north slope around Fern Street. Mobile homes and multi-family dwellings were located south of Fischer Road. The only commercial activity in the <u>p</u>Planning <u>a</u>Area was located along Pacific Highway southeast of King City. There was no industrial activity. Most of the area consisted of farms, forests, vacant land and rural homes.

In 1982, 1,290 acres of land was vacant and buildable, i.e., undeveloped, excluding powerline easements, and not in floodplain or steep slope. Various UGB expansions and annexations have occurred since 1982. The 2018 UGB expansion was 528 acres, including environmentally sensitive areas and about 400 developable acres. The 2023 UGB expansion was 508 acres, including environmentally sensitive areas and about 350 developable acres.

Natural Features

The 2018 <u>and 2023 UGB expansions</u> included County--identified Goal 5 resources near the Tualatin River, and mapped Metro Title 13 Type I and Type II Riparian Wildlife Habitat and Class A and Class B Upland Wildlife Habitat. The <u>2018 UGB</u> expansion area also included a small portion of Goal 5 resource designated "Mining District B" off the Pacific Highway near the Tualatin River National Wildlife Refuge.

Transportation

The primary roadways serving this area include Highway 99W, Scholls Ferry-Road, Roy Rogers, Beef Bend and Bull Mountain Roads. A new connection between Murray Boulevard and Highway 99W along Walnut and Gaarde has been identified and is being improved, and improvements to Roy Rogers Road, a major north-south Arterial connection, have been completed. Over time, Iimprovements have also been were made to Roy Rogers, Bull Mountain and Beef Bend Roads, and to Fischer and 131st <u>Avenues</u> east of the planning area.

<u>abcdef</u> Proposed additions abcdef Proposed deletions

Ordinance No. 897 Exhibit 3 July 12, 2023 Page 2 of 6

Bikeway and sidewalk improvements have been completed as part of major roadways projects in and near the Bull Mountain area-during recent years (e.g., Roy Rogers Road and portions of Bull Mountain and Beef Bend Roads). Future bikeway and pedestrian projects will be completed, either as part of larger projects or stand-alone projects, as the Transportation System Plan priorities direct and as resources allow. The Transportation System Plan calls for bicycle and pedestrian routes on Arterials and Collectors in the planning area.

Services

Sewer service to the <u>unincorporated</u> Bull Mountain area is provided by the Clean Water Services (CWS). Sewer service to areas newly annexed into the UGB or currently in the UGB but undeveloped will receive sewer service through the private development process. Small areas consisting of 3 to 15 homes in the previously developed area do not have public sewer available. The areas south of Beef Bend Road, on the eastern edge of the planning area along Bull Mountain Road and on the north in the vicinity of 135th Avenue and Scholls Ferry Road have or shortly will have access to CWS sewers. <u>Public s</u>ewer <u>extensions service</u> to the rest of these areas can be completed through depends on development interest and the formation of Local Improvement Districts and/or Reimbursement Districts initiated by property owners or CWS to finance extensions of major lines. <u>A CWS-owned pump station will be required when</u> serving multiple lots that are unable to be served by a gravity sewer system Pumping will be necessary on the western portion of the mountain.

Water service for the <u>p</u>Planning <u>a</u>Area is available from the Tigard Water District. The <u>d</u>District has sufficient storage and distribution capacity to meet <u>year 2000</u> requirements for the entire area. Lines can be readily extended to areas within the <u>d</u>District which currently do not have service. Since water must be pumped to the top of the mountain, emergency storage in the event of a prolonged electrical power outage is a concern. <u>To help alleviate this, Tigard plans to acquire property in the adjacent River Terrace area that can be used for the construction of additional storage to serve the 2023 UGB expansion areas. The primary long-term source of water will continue to be the Clackamas River via the city of Lake Oswego with a backup supply from Portland's Bull Run system.</u>

Subareas

Western Slopes

The Over time, all of the original Western Slopes Subarea and areas added to it through UGB expansions between 2002 and 2018 have annexed to Tigard. is approximately 536 acres. In 2002, 485 of these acres were added to the Regional Urban Growth Boundary (UGB) through Metro Ordinance 02-969B. In 2011, two parcels comprising 51 acres were added to the UGB through Metro Ordinance 11-1264B and confirmed by legislation in 2014 through House Bill 4078. In 2023, 508 acres were added to the UGB through Metro Ordinance 23-1488, creating a reconfigured Western Slopes Subarea. The new subarea is bordered to the north by Scholls Ferry Road and to the south by Beef Bend Road. Vandermost Road is the westernmost boundary of the subarea and 150th Avenue is the easternmost boundary. Roy Rogers Road and Bull Mountain Road are the major transportation corridors within the subarea.

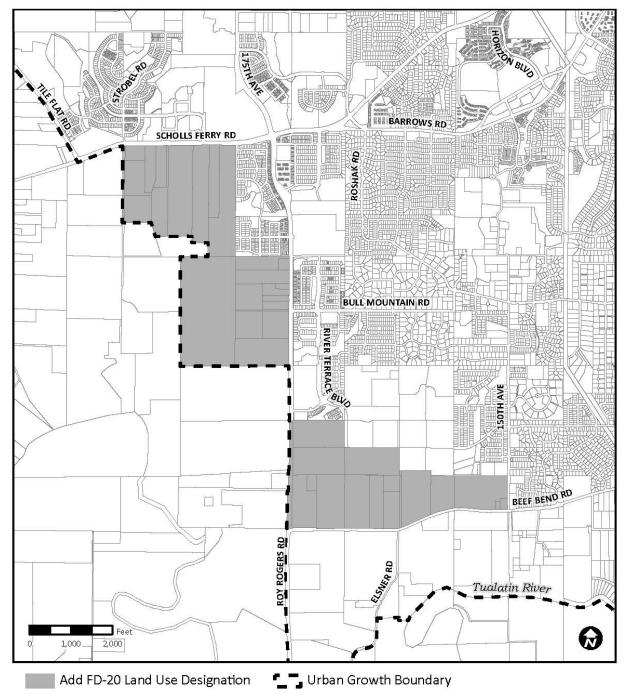
The predominant use of this subarea is agricultural with limited single, <u>family-detached</u> residences. This <u>area!t</u> is designated Future Development - 20 Acres (FD-20), <u>which allows limited land uses and is</u> <u>considered an urban holding district until properties are annexed to a city</u>.-and will maintain this <u>designation until the planning for this new urban area is complete</u>. The planning for this area shall be <u>consistent with the requirements of the Comprehensive Plan and Title 11 of Metro's Urban Growth Management Functional Plan.</u>

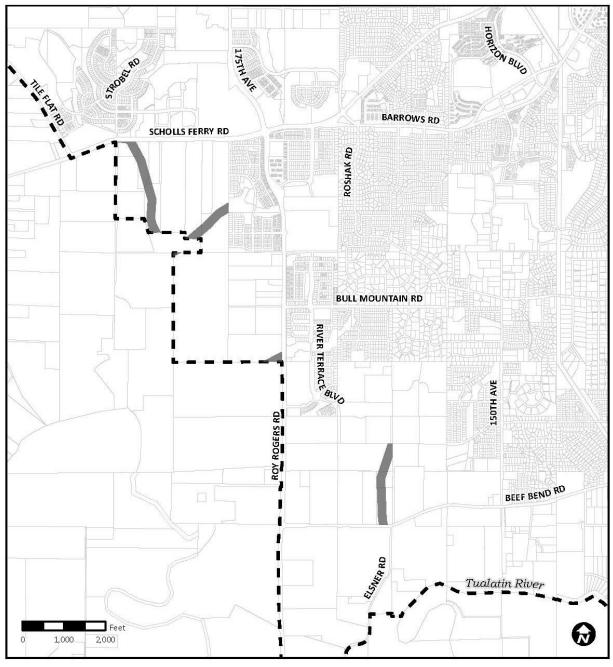
<u>abcdef</u> Proposed additions abcdef Proposed deletions

L25th Ave 210 Murray Blvd SV SW. SW 175th / Northern SW Walnut St Triangle SW Gaarde St Vesteri SW Durham SW Beef Bend Rd Rd Southern Low lands SW Pacific Hwy П SW Sc Ш 124th Ave Feet 0 1,000 2,000 ///, UGB Expansion Area to be Added to Subarea Other Community Plan Area Urban Growth Boundary Bull Mountain Community Plan Subareas

The 'Subareas' Map of the BULL MOUNTAIN COMMUNITY PLAN is amended to reflect the River Terrace 2.0 UGB expansion area as shown:

The 'Land Use Districts' Map of the BULL MOUNTAIN COMMUNITY PLAN is amended to reflect the River Terrace 2.0 UGB expansion area as shown:





The 'Significant Natural and Cultural Resources' Map of the BULL MOUNTAIN COMMUNITY PLAN is amended to reflect the River Terrace 2.0 UGB expansion area as shown:

Add Water Areas and Wetlands and Fish and Wildlife Habitat Designation

Urban Growth Boundary

The 'Parking Maximum Designations' Map of the BULL MOUNTAIN COMMUNITY PLAN is amended to reflect the River Terrace 2.0 UGB expansion area as shown:

