



# Saltzman Road Improvement Project

(Laidlaw Road to Bayonne Lane)

October 22, 2020 Project Advisory Committee Meeting #3

## Alignment Alternatives



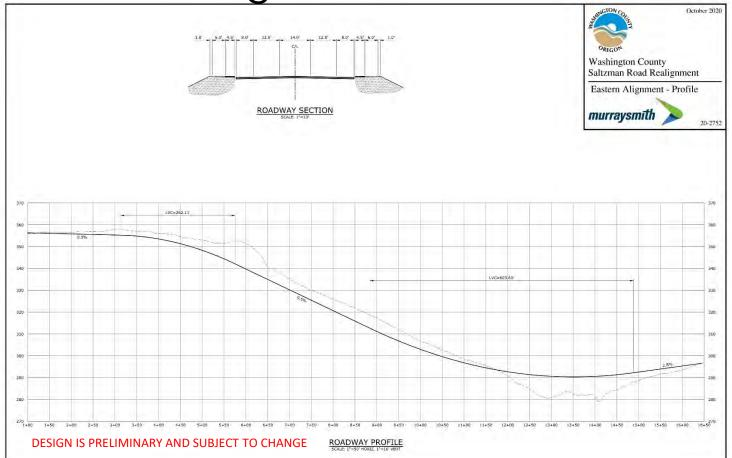


Eastern Alignment – Plan



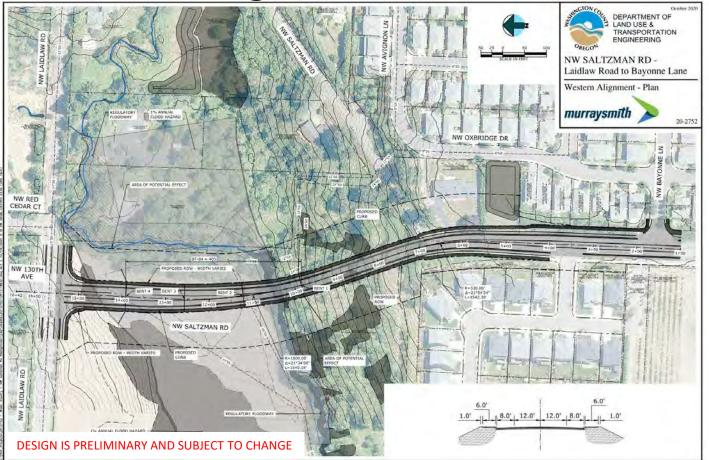


Eastern Alignment – Profile



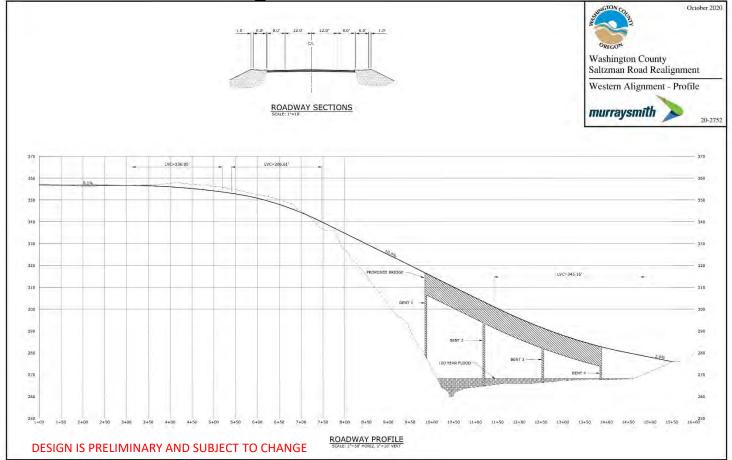


# Western Alignment – Revised Plan





Western Alignment – Revised Profile





#### Western Alternative – Revisions

- Reduced size of beams
- Two span to Three span bridge
- 360' to 405' long bridge
- Reduced bridge girder height
- Reduced bridge deck width



## Alternative Comparison Summary

Comparison Criteria <sup>1</sup>	Eastern Alignment	Western Alignment
<b>Environmental Permitting</b>	**	* * * *
Stormwater Management	* * * *	* * * *
Structures	**	* * * *
Traffic	*	***
Utilities	**	* * * *
Right-of-Way	* * *	* * * *
Trees	* * *	**
Traffic Control	* * * *	**
Safety	*	*
<b>Estimated Total Project Cost</b>	\$10.6 m	\$19.1 m



<sup>&</sup>lt;sup>1</sup> = Low impact potential = \*, High impact potential = \*\*\*\*