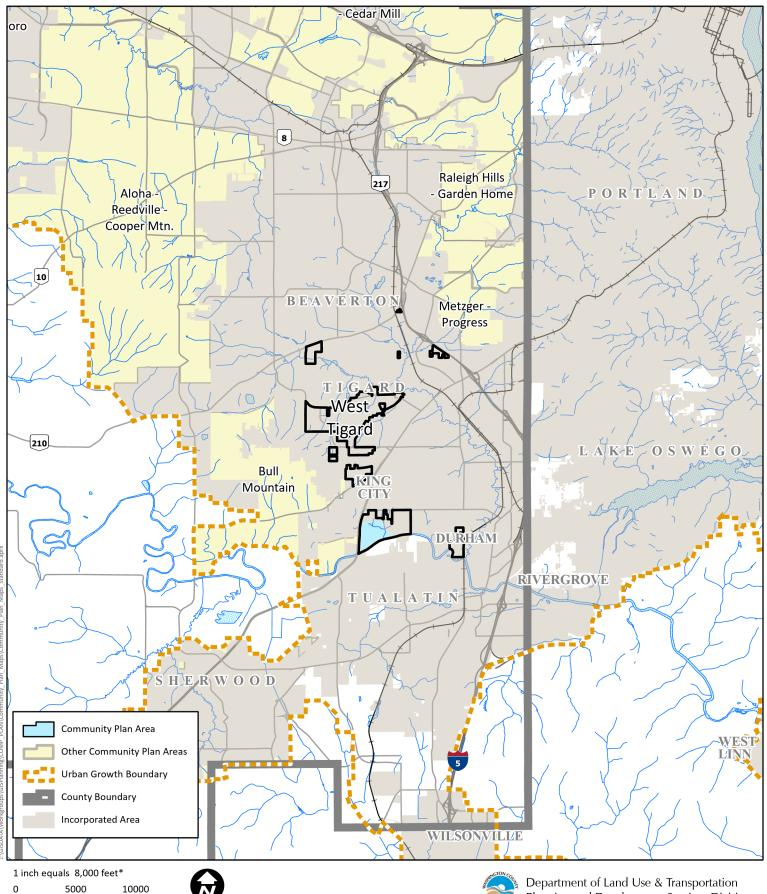


# West Tigard **Community Plan**

### Map 1 Vicinity Map



🛛 Feet \* Printing map at a size other than 8.5x11 will affect stated scale.



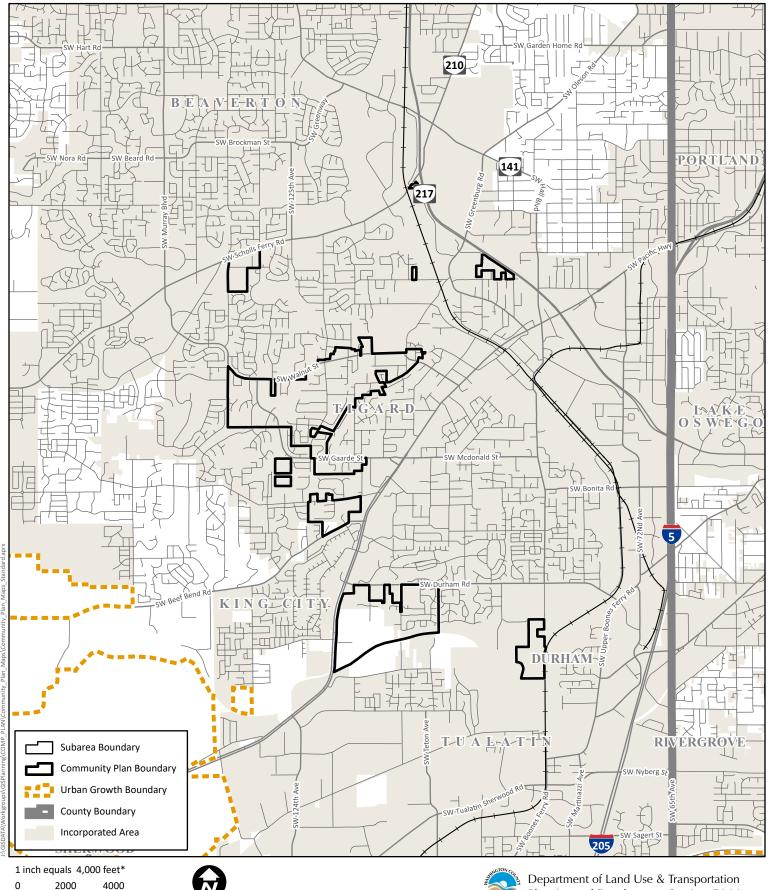
Department of Land Use & Transportation Planning and Development Services Division

0



# West Tigard **Community Plan**

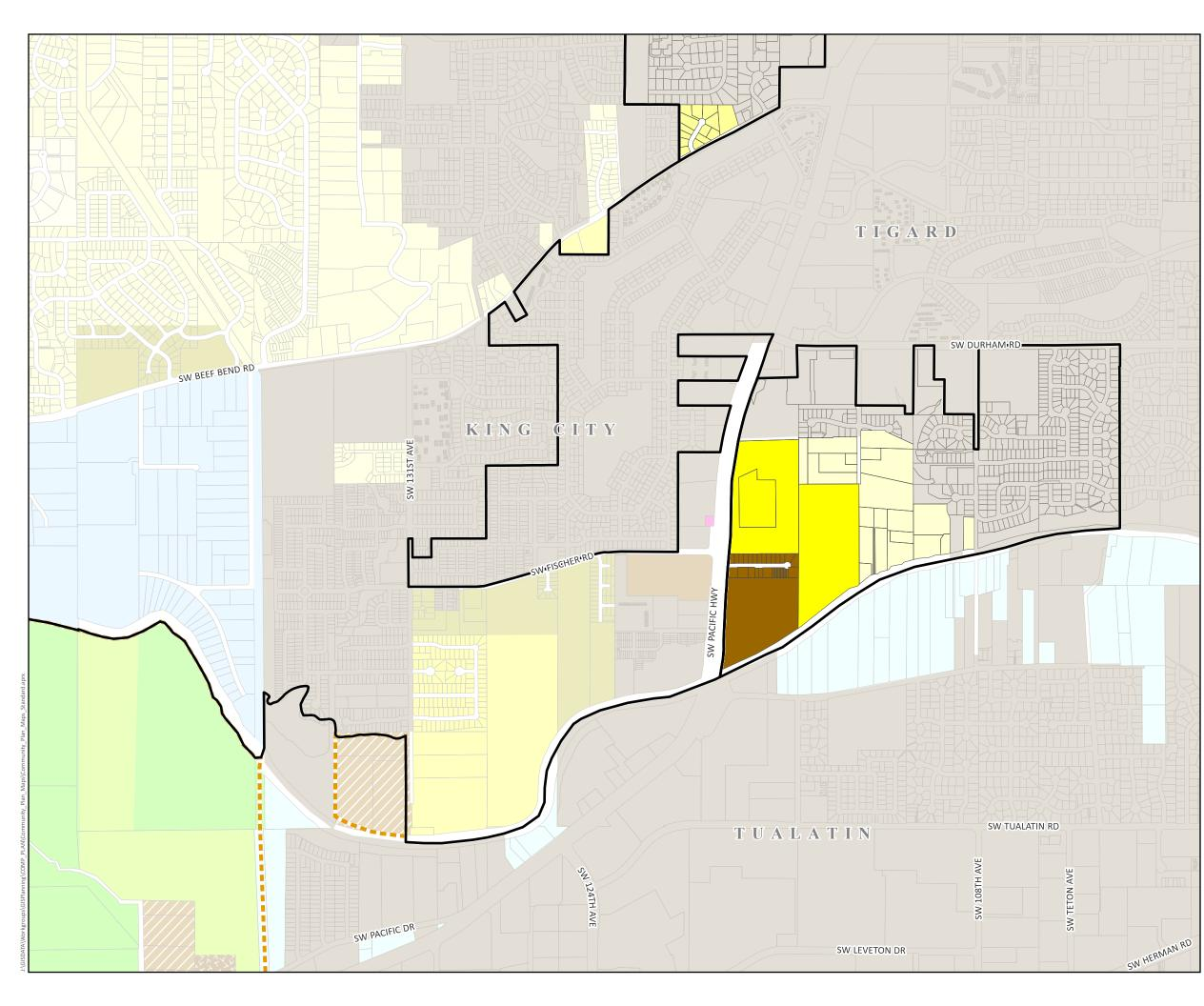
#### Map 2 Subareas Map



Feet \* Printing map at a size other than 8.5x11 will affect stated scale.



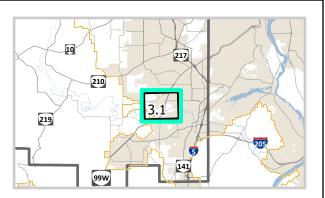
Department of Land Use & Transportation Planning and Development Services Division





Map 3.1

### West Tigard Community Plan



# Land Use Districts

#### Urban Districts

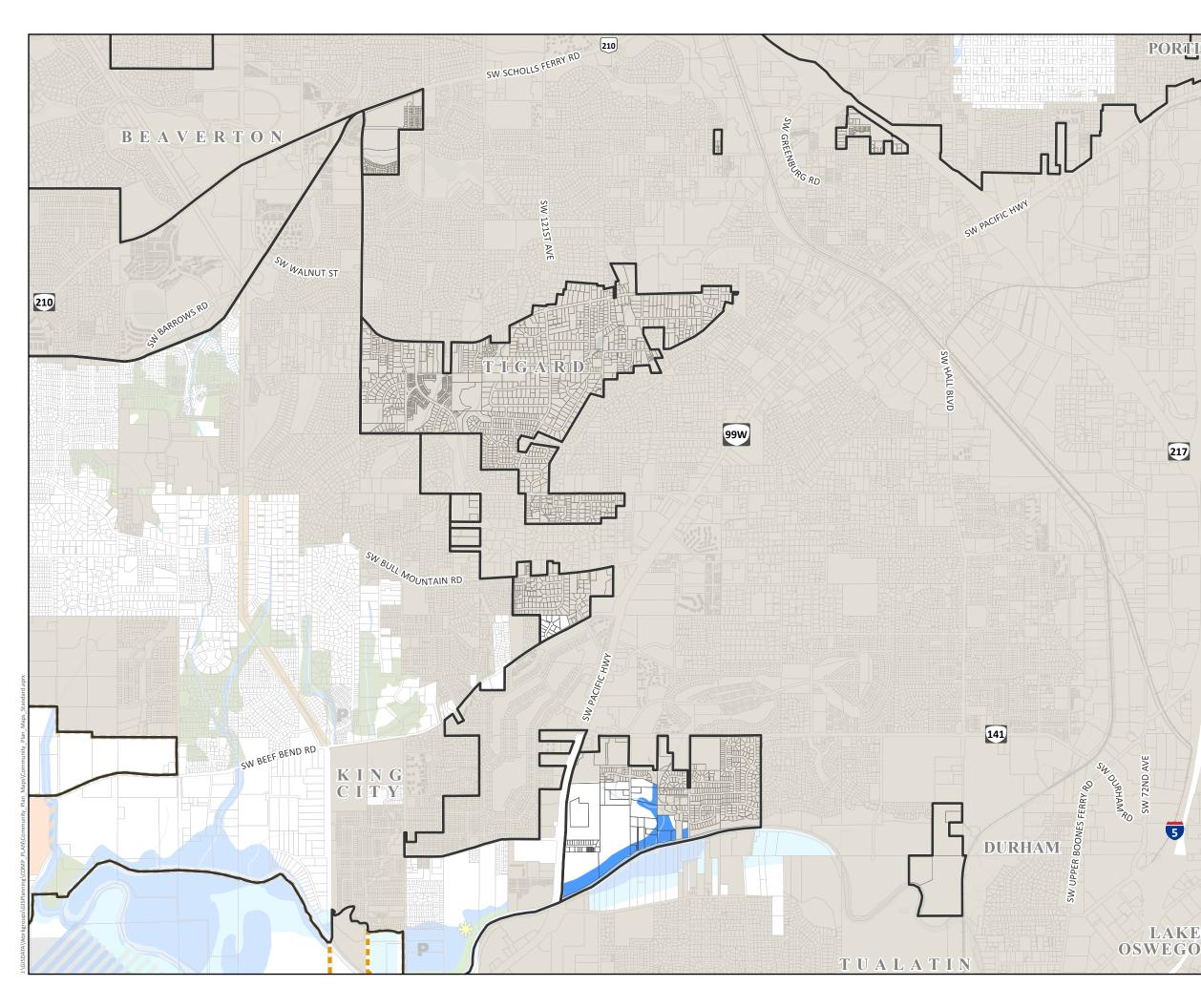
	Residential District - 5 units per acre
	Residential District - 6 units per acre
	Residential District - 9 units per acre
	Residential District - 15 units per acre
	Residential District - 24 units per acre
	Community Business District
	Future Development - 10 acre minimum
	Future Development - 20 acre minimum
Rural	Districts
	Rural Residential - 5 acre minimum
ম্বয	Agriculture and Forest - 5 acre minimum
	Agriculture and Forest - 20 acre minimum
	Exclusive Farm Use
	Community Plan Boundary
100 C	Urban Growth Boundary
-	County Boundary
	Incorporated Area
	Taxlots
	1 inch equals 1,000 feet*
	0 1000 2000
	Feet



\* Printing map at a size other than 11 x 17 will affect stated scale.

Department of Land Use & Transportation Planning and Development Services Division

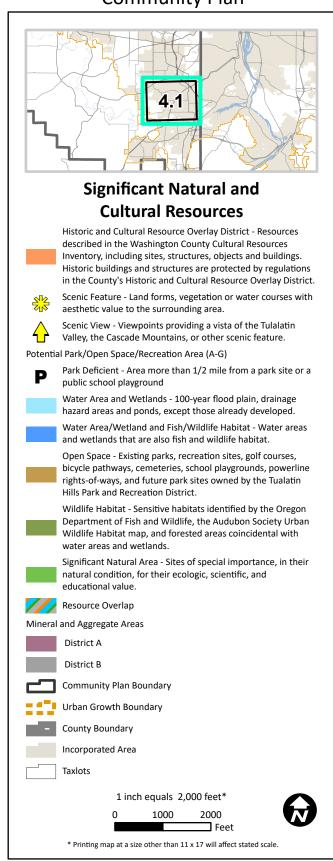
Printed: 10/25/2022





Map 4. 1

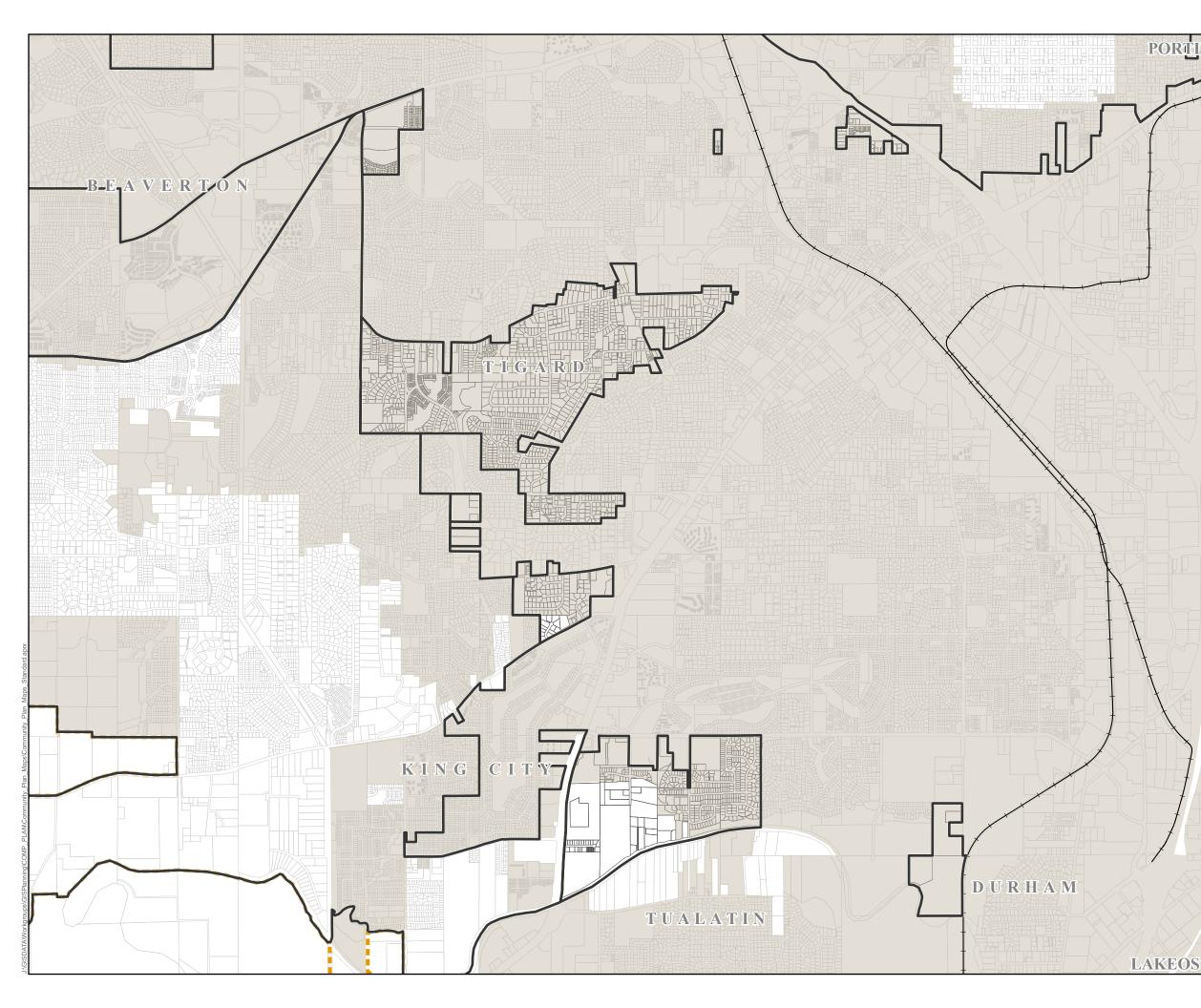
#### West Tigard Community Plan





Department of Land Use & Transportation Planning and Development Services Division

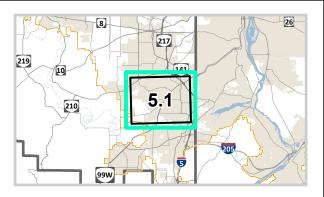
Printed: 7/17/2023





Map 5.1

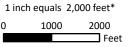
### West Tigard Community Plan



# **Areas of Special Concern**



Area of Special Concern Community Plan Boundary Urban Growth Boundary County Boundary Incorporated Area Taxlots



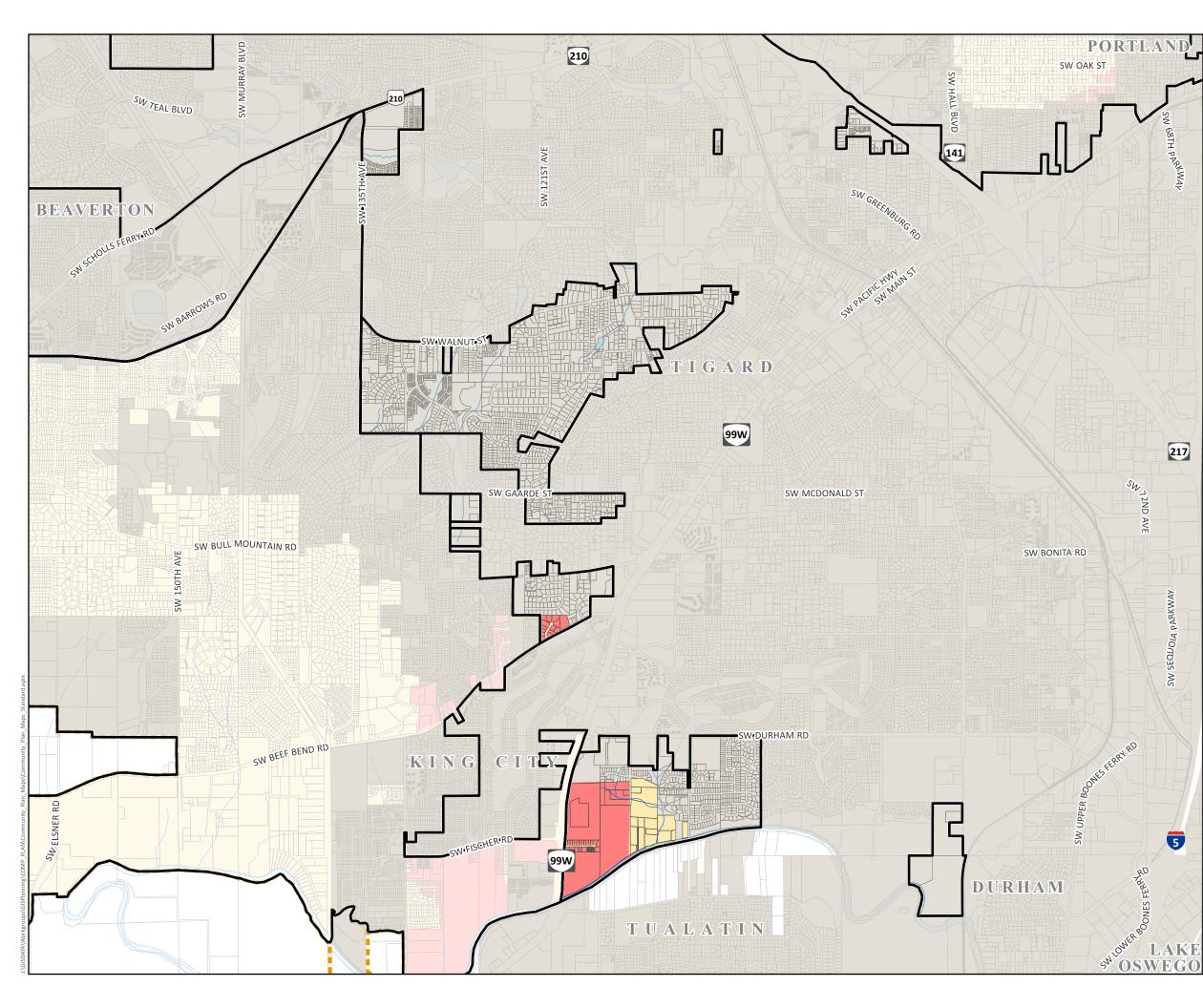




\* Printing map at a size other than 11 x 17 will affect stated scale.

0

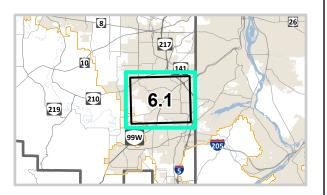
Department of Land Use & Transportation Planning and Development Services Division





Map 6.1

#### West Tigard Community Plan



# **Parking Maximum Designations**



Zone A - Frequent Transit Area Zone B - Remaining Urban Unincorporated Areas



Community Plan Boundary




- County Boundary

Incorporated Area



Taxlots

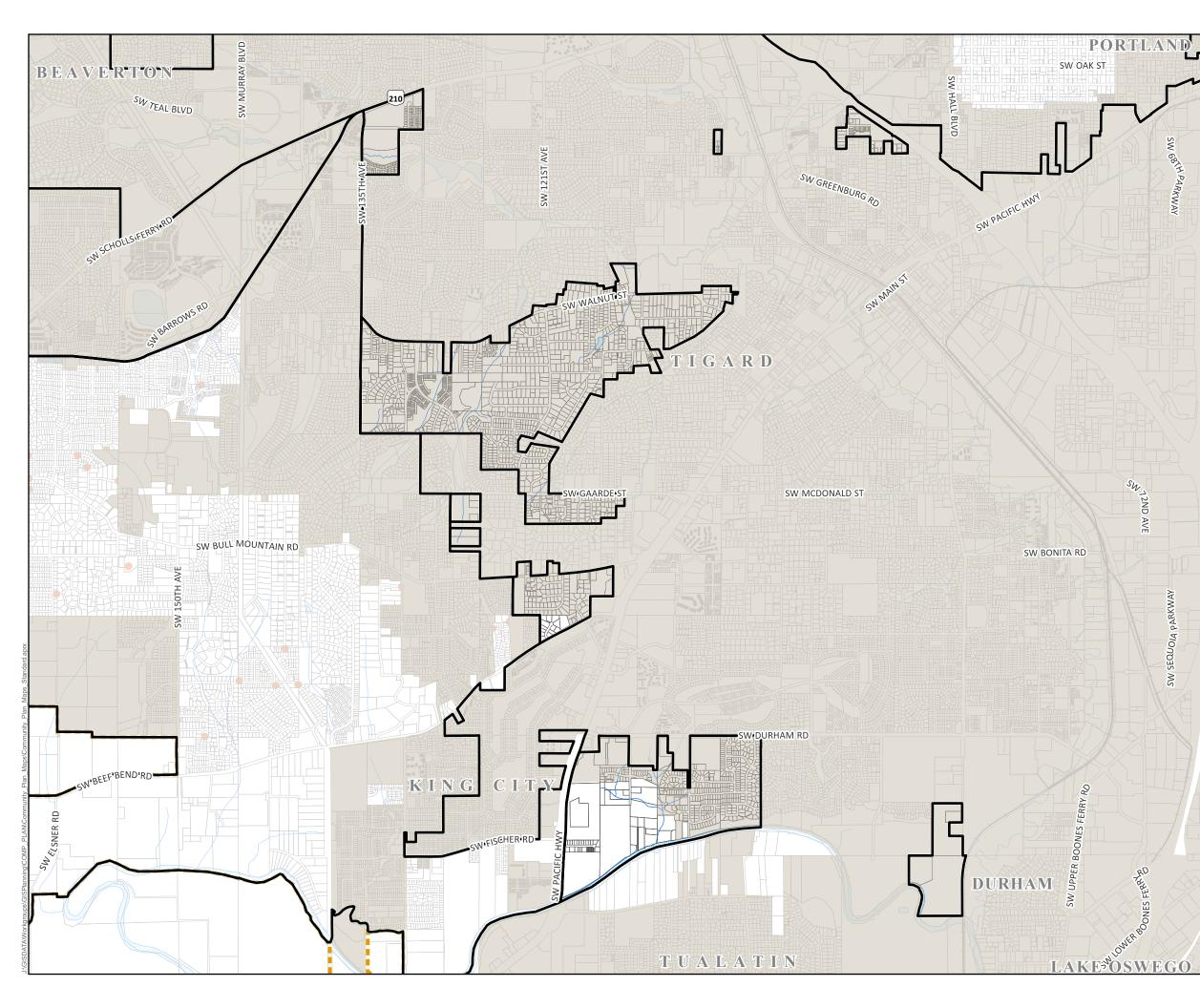




\* Printing map at a size other than 11 x 17 will affect stated scale.



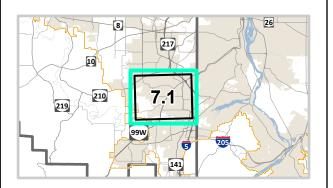
Department of Land Use & Transportation Planning and Development Services Division





Map 7.1


#### West Tigard Community Plan



## Local Street Connectivity



**Required Street Connection** Local Street Connectivity Lands Community Plan Boundary Urban Growth Boundary County Boundary Incorporated Area Taxlots

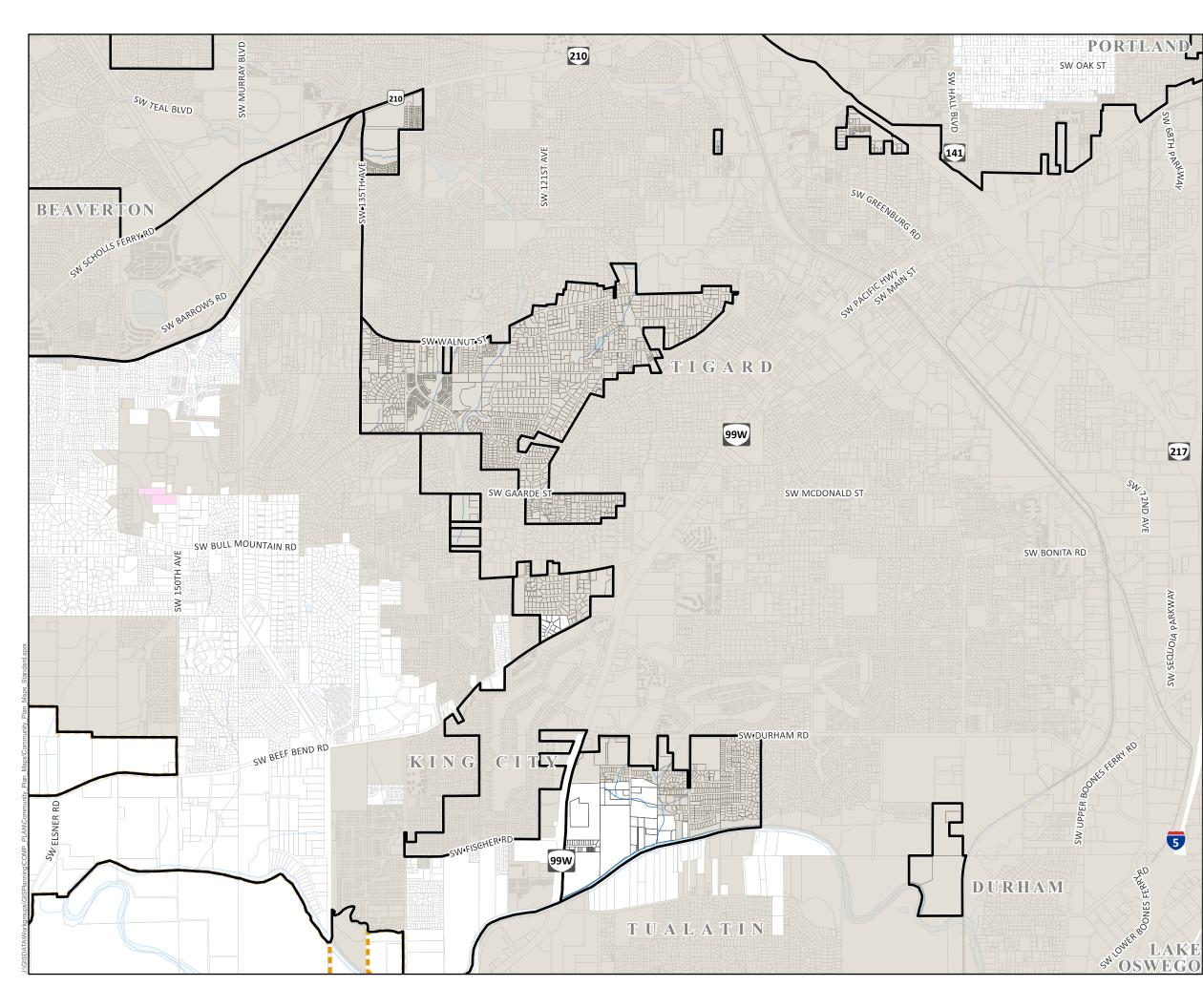




\* Printing map at a size other than 11 x 17 will affect stated scale.



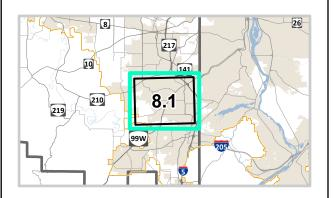
Department of Land Use & Transportation Planning and Development Services Division





Map 8.1

### West Tigard Community Plan



# **Pedestrian Connectivity**



Urban Growth Boundary - County Boundary

Incorporated Area



1 inch equals 2,000 feet\* 1000 2000 Λ 🗌 Feet



\* Printing map at a size other than 11 x 17 will affect stated scale.



Department of Land Use & Transportation Planning and Development Services Division