

Department of Assessment & Taxation

Summary of Assessment and Tax Roll







Photo courtesy of Washington County Visitors Association

Preface

The 2020-21 RMV now includes exempt properties (i.e. government buildings and charitable organizations).

The 2020-21 Property Value (by Class) (Page 9) now includes a Non-Assessable & Misc. Category. It also has combined the categories of Farm, Forest, and Rural Residential into Rural Residential.

The page numbers of this document have been adjusted so that the digital and printed versions match.

Table of Contents

General Information

Your Tax Dollar at Work	6
Average Tax Rate Countywide	7
Property Taxes Imposed Countywide	8
Property Value Countywide (by Property Class)	9
Average Residential RMV and Assessed Value	10
Total County Value and Total Taxes	11
Measure 5 Compression Loss by District	12
History of Real Market Value and Assessed Value	13
Top 20 Taxpayers in Washington County	14

Information by District

County, Regional, Special	
Washington County	30
Washington County - After 10/06/01	31
Washington County - After 01/01/13	32
Enhanced Sheriff Patrol District	
Urban Road Maintenance District	
North Bethany County Service District	35
Rainbow Lanes Special Road District	
Metro Service District	
Metro Service District - After 10/06/01	

Metro Service District - After 01/01/13	39
Tri-Met	40
Port of Portland	41
Tualatin Hills Park & Recreation District	42
Tualatin Hills Park & Recreation District - After 10/06/01	43
Tigard/Tualatin Aquatic District	44
West Multnomah Soil & Water Conservation District	45
Tualatin Soil & Water Conservation District	46

Urban Renewal

Prosper Portland.	 1

Cities

City of Banks	
City of Banks - After 01/01/13	
City of Beaverton	
City of Beaverton - After 10/06/01	
City of Cornelius	
City of Cornelius - After 01/01/13	
City of Durham	
City of Forest Grove	
City of Forest Grove - After 10/06/01	
City of Gaston	
City of Hillsboro	
City of Hillsboro - After 10/06/01	
City of King City	
City of King City - Phase-In 201761	
City of Lake Oswego - Operating	
City of Lake Oswego - After 10/06/0163	
City of North Plains	
City of Portland65	
City of Portland - After 10/06/01	
City of Portland - After 01/01/1367	
City of Rivergrove	
City of Sherwood	
City of Tigard70	
City of Tigard - After 10/06/0171	
City of Tigard - Phase-In 2018	
City of Tigard - After 10/06/01 - Phase-In 2018	
City of Tualatin	
City of Wilsonville	

Fire Districts

Banks Rural Fire Protection District	.76
Banks Rural Fire Protection District - After 01/01/13	.77
Cornelius Rural Fire Protection District	. 78
Forest Grove Rural Fire Protection District	.79
Gaston Rural Fire Protection District	. 80
Tualatin Valley Fire & Rescue	.81
Tualatin Valley Fire & Rescue - After 10/06/01	. 82
Tualatin Valley Fire & Rescue - After 01/01/13	. 83

Water Districts

Clean Water Services	84
Raleigh Water District	85
Rivergrove Water District	86
Tualatin Valley Water District	87
West Slope Water District	88
Wolsborn Water District	89

Community College

Portland Community College	90
Portland Community College - After 10/06/01	91

Education Service Districts

Clackamas ESD	92
Multnomah ESD	93
NW Regional ESD	94
Willamette ESD	95

School Districts

Banks School District	96
Banks School District - After 10/06/01	
Beaverton School District	98
Beaverton School District - After 10/06/01	99
Forest Grove School District	100
Forest Grove School District - After 10/06/01	101

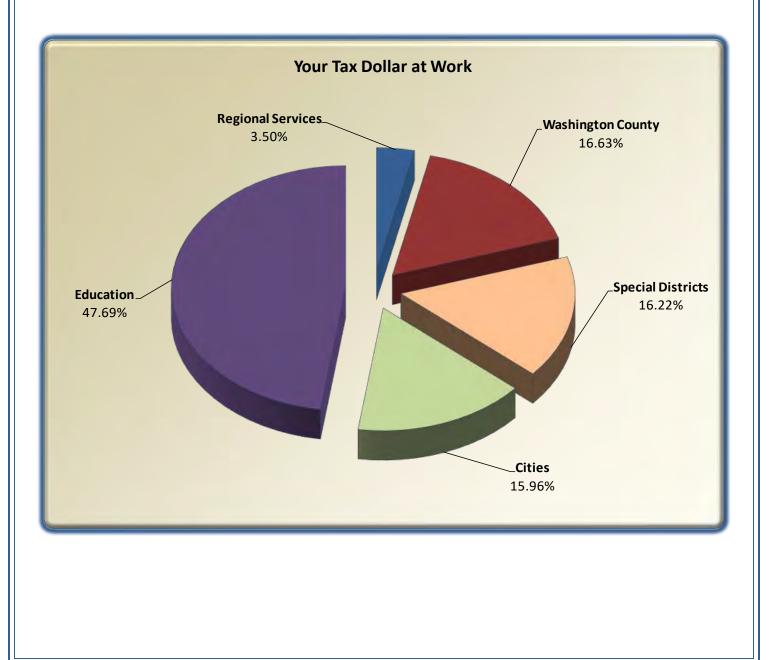
School Districts (Continued)

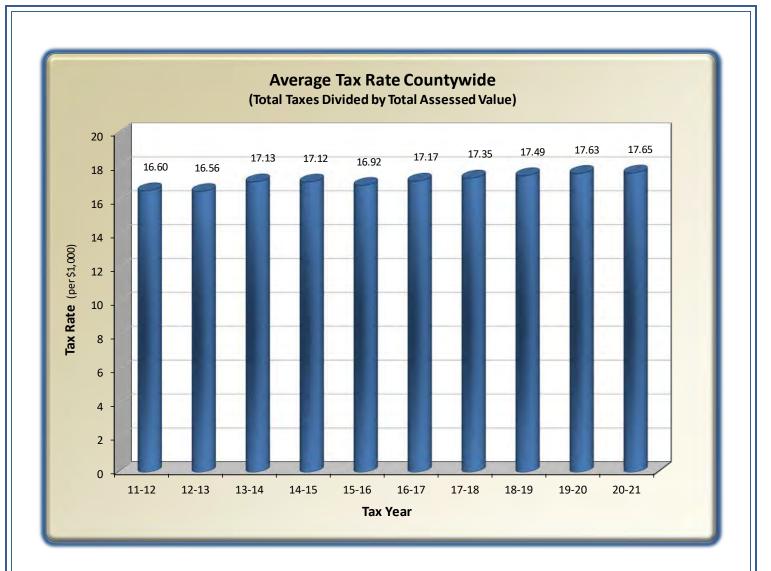
Gaston School District	.02
Hillsboro School District	.03
Hillsboro School District - After 10/06/011	.04
Hillsboro School District - Bond - After 10/06/011	.05
Lake Oswego School District1	.06
Lake Oswego School District - After 10/06/011	.07
Lake Oswego School District - After 01/01/131	.08
Newberg School District1	.09
Newberg School District - After 10/06/011	.10
Portland School District1	.11
Portland School District - After 10/06/011	.12
Portland School District - After 01/01/131	.13
Scappoose School District1	.14
Scappoose School District - After 01/01/131	.15
Sherwood School District1	.16
Sherwood School District - After 10/06/011	.17
Tigard-Tualatin School District1	.18
Tigard-Tualatin School District - After 10/06/011	.19
Vernonia School District1	.20
West Linn-Wilsonville School District1	.21
West Linn-Wilsonville School District - After 10/06/011	.22
Grand Total for all Districts1	.23

Information by Tax Code Area	
Tax Codes - Detail of Districts and Rates	125-237
Tax Rates by Code Area	238-249

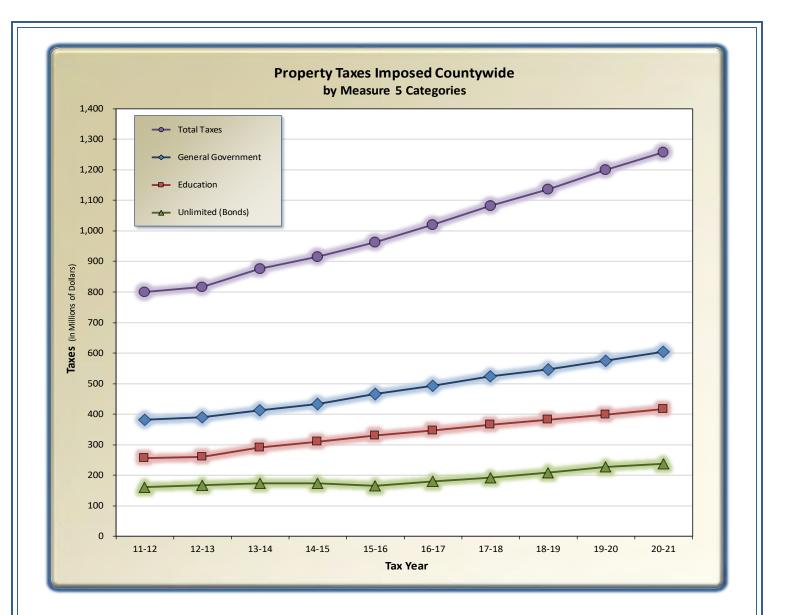
References and Guides	
Listing of Tax Code Prefixes for School Districts in Washington County	250
Listing of Tax Code Areas for Cities in Washington County	251
Glossary of Terminology	252-253

Department of Assessment & Taxation Summary of Assessment and Tax Roll 2020-2021

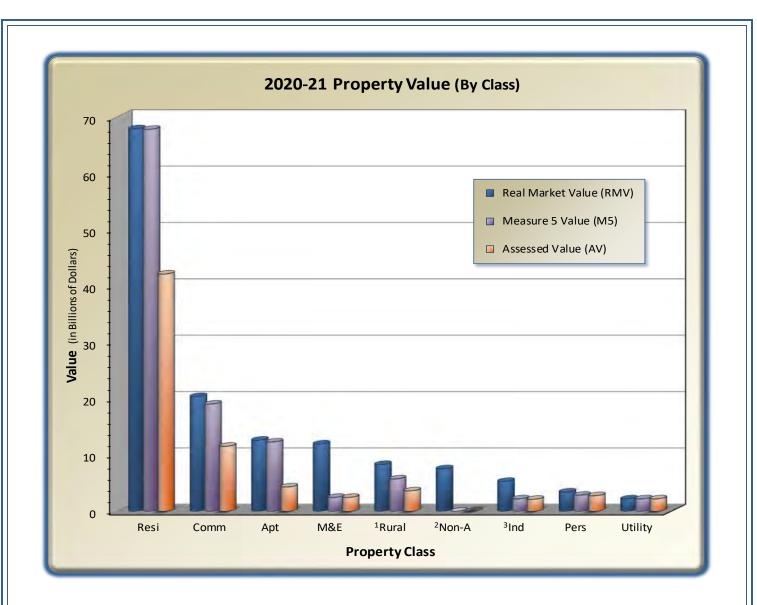




Tax Year	Property Taxes Levied	Tax Increase	Assessed Value	Value Increase	Tax Rate (per \$1,000)
20-21	\$1,257,993,592	4.9%	\$71,273,364,154	4.8%	17.65
19-20	\$1,199,410,118	5.6%	\$68,032,356,127	4.7%	17.63
18-19	\$1,136,109,030	5.1%	\$64,974,312,732	4.2%	17.49
17-18	\$1,081,328,939	5.9%	\$62,340,647,387	4.9%	17.35
16-17	\$1,020,651,805	6.0%	\$59,446,698,455	4.5%	17.17
15-16	\$962,850,377	5.1%	\$56,910,892,240	6.3%	16.92
14-15	\$915,946,763	4.5%	\$53,515,861,950	4.6%	17.12
13-14	\$876,876,619	7.3%	\$51,181,916,090	3.7%	17.13
12-13	\$817,381,673	2.1%	\$49,355,659,075	2.3%	16.56
11-12	\$800,942,462	2.3%	\$48,236,782,163	3.1%	16.60



Tax Year	General Government	Education	Unlimited (Bonds)	Total Taxes
20-21	\$603,597,842	\$416,279,524	\$238,116,226	\$1,257,993,592
19-20	\$574,449,536	\$398,559,683	\$226,400,899	\$1,199,410,118
18-19	\$545,655,493	\$381,063,346	\$209,390,191	\$1,136,109,030
17-18	\$523,646,888	\$365,757,882	\$191,924,169	\$1,081,328,939
16-17	\$492,624,739	\$347,398,232	\$180,628,834	\$1,020,651,805
15-16	\$466,855,383	\$330,891,001	\$165,103,993	\$962,850,377
14-15	\$432,552,190	\$310,600,507	\$172,794,066	\$915,946,763
13-14	\$412,571,651	\$290,241,977	\$174,062,991	\$876,876,619
12-13	\$390,099,665	\$260,006,408	\$167,275,600	\$817,381,673
11-12	\$382,122,775	\$256,705,782	\$162,113,905	\$800,942,462

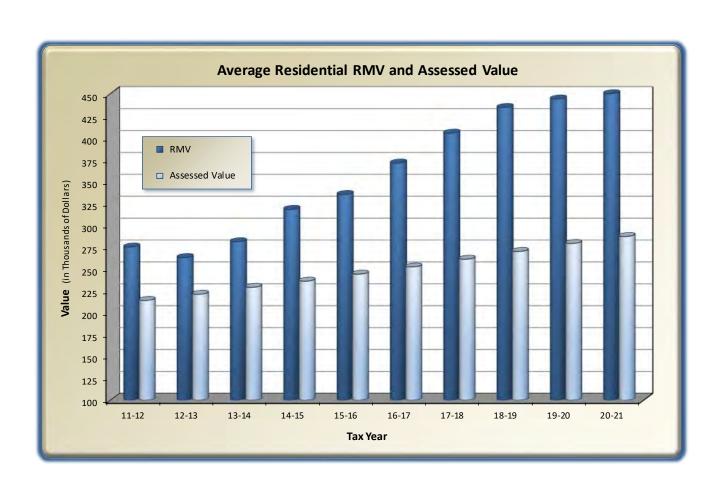


Property Class Grouping	2020-21 RMV	2020-21 M5	2020-21 AV
Residential	\$67,880,298,730	\$67,794,122,680	\$42,113,412,060
Commercial	\$20,373,637,898	\$19,030,875,428	\$11,551,578,920
Apartment	\$12,631,240,530	\$12,305,841,300	\$4,330,546,660
Machinery & Equipment	\$11,961,863,780	\$2,492,786,350	\$2,487,112,140
¹ Rural Residential	\$8,328,414,210	\$5,762,154,580	\$3,650,533,930
² Non-Assessable & Misc.	\$7,561,397,520	\$13,910,350	\$11,362,720
³ Industrial (State Appraised)	\$5,306,909,300	\$2,214,464,460	\$2,139,294,690
Personal Property	\$3,441,910,893	\$2,871,671,845	\$2,776,800,234
Utility	\$2,219,393,227	\$2,219,393,227	\$2,212,722,800
Total	\$139,705,066,088	\$114,705,220,220	\$71,273,364,154

¹ Categories of Farm, Forest, and Rural are consolidated for 2020-21

² Non-Assessable & Misc. Category added for 2020-21

³ Industrial is state appraised



Tax Year	Average Real Market Value	Average Assessed Value
20-21	\$457,064	\$287,220
19-20	\$444,299	\$279,432
18-19	\$434,305	\$270,208
17-18	\$405,308	\$261,070
16-17	\$370,842	\$252,294
15-16	\$334,712	\$244,150
14-15	\$317,934	\$236,139
13-14	\$280,904	\$228,700
12-13	\$262,556	\$220,644
11-12	\$274,786	\$214,362

Typical residential properties are used to calculate the averages for Real Market Value, and Assessed Value each year. These are improved residential properties with a living area greater than 100 sq. ft. that are in residential neighborhoods. This list excludes properties with partial construction, exempt property, code-split accounts, pro-rated accounts, property with special use value, rural property, tract property and plexes.

Total County Value

Property Type	Real Market Value	Measure 5 Value	Taxable Assessed Value
Real Property	\$133,766,797,218	\$109,341,868,448	\$66,176,834,400
Personal Property	\$3,441,910,893	\$2,871,671,845	\$2,776,800,234
Manufactured Structures	\$276,964,750	\$272,286,700	\$107,006,720
Utility	\$2,219,393,227	\$2,219,393,227	\$2,212,722,800
Total	\$139,705,066,088	\$114,705,220,220	\$71,273,364,154

• For complete definitions of "Real Market Value", "Measure 5 Value", and "Taxable Assessed Value", please see the Glossary.

• The Assessment Date is January 1, 2020.

• Not reduced by Urban Renewal Excess Value.

Total Taxes

Property Type	Number of Accounts	Taxes
Real Property	194,071	\$1,171,168,819.10
Personal Property	23,156	\$48,506,992.61
Manufactured Structures	5,079	\$1,816,394.37
Utility	1,492	\$36,501,386.03
Total	223,798	\$1,257,993,592.11

• Includes all levies, special assessments, fees, and charges included in the tax statements.

Measure 5 Compression Loss by District

Education

School Districts	Tax Reduction
Banks School District	21,474.40
Beaverton School District	5,090,675.00
Forest Grove School District	71,816.78
Gaston School District	7,639.47
Hillsboro School District	969,052.45
Lake Oswego School District	32,121.61
Newberg School District	1,704.82
Portland School District	132,259.71
Scappoose School District	248.48
Sherwood School District	87,377.41
Tigard-Tualatin School District	2,595,503.59
Vernonia School District	149.23
West Linn School District	33,534.29

General Government

County, Regional, Special	Tax Reduction
Washington County	536,245.27
Urban Road Maintenance District	0.70
Enhanced Sheriff Patrol District	44.45
Metro Service District	79,766.76
Port of Portland	59.42
Tualatin Hills Park & Recreation	810.86
Tigard/Tualatin Aquatic District	0.31
North Bethany Service District	3.09
Tualatin Soil & Water District	80.51

Cities	Tax Reduction
Gaston	138.76
Hillsboro	345.83
Portland	12,409.10

Fire	Tax Reduction
Gaston RFPD	1,864.18
Tualatin Valley Fire & Rescue	366,969.22

Urban Renewal Agencies	Tax Reduction
Portland UR	1,045.17
Portland Special Levy	181.49

Local Improvement Districts and Special Assessments						
Manufactured Home Dwelling Fee	10.07					
Road Maintenance LID	1,462.87					
Service District Lighting #1	395.32					

Clackamas ESD	93.04
Multnomah ESD	581.21
NW Regional ESD	58,790.87
Willamette ESD	108.51

Education Total:

Community Colleges

Portland Community College

Education Service Districts

\$9,211,746.00

Tax Reduction

Tax Reduction

108,615.13

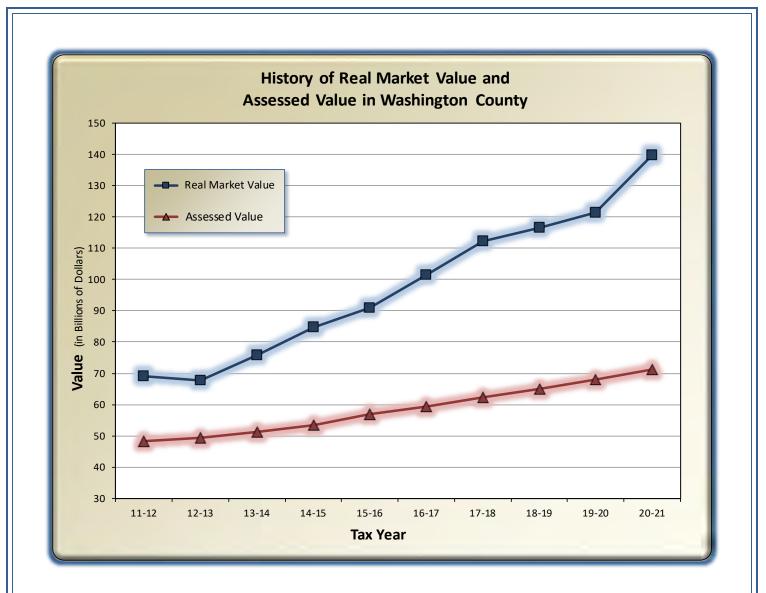
Government Total:

\$1,001,833.38

Compression - Reduction in taxes required by the Measure 5 property tax rate limits approved in 1990. County assessors calculate compression as a dollar amount, but it can also be expressed as a tax rate. Compression is done on a property-by-property basis.

Measure 5 - Constitutional tax rate limitations passed by voters in November 1990, which can be found at Article XI, Section 11b, of the Oregon Constitution. Measure 5 limited school taxes to \$15 per \$1,000 of assessed value and non-school taxes to \$10 per \$1,000 of assessed value starting in 1991-92. The school limit fell by \$2.50 per \$1,000 each year until it reached \$5 per \$1,000 in 1995-96. The non-school limit remains at \$10 per \$1,000. Levies to pay bond principal and interest for capital construction projects are outside the limitation. The Measure 5 rate limits still apply under the provisions of Measure 50, passed in 1997, but now apply to M5 value.

Source: Oregon Property Tax Statistics, Oregon Dept. of Revenue (Rev. 8-02)



Tax Year	Real Market Value	Assessed Value
20-21	\$139,705,066,088	\$71,273,364,154
19-20	\$121,502,775,736	\$68,032,356,127
18-19	\$116,500,832,935	\$64,974,312,732
17-18	\$112,236,653,907	\$62,340,647,387
16-17	\$101,500,233,033	\$59,446,698,455
15-16	\$90,947,468,656	\$56,910,892,240
14-15	\$84,758,606,553	\$53,515,861,950
13-14	\$75,751,760,754	\$51,181,916,090
12-13	\$67,614,912,187	\$49,355,659,075
11-12	\$69,045,256,354	\$48,236,782,163

Rank	Owner Information	M50 Assd Value	Levied Taxes	
1	INTEL CORPORATION	1,941,050,338	32,617,489.35	
2	NIKE INC	1,435,297,509	25,048,946.53	
3	PORTLAND GENERAL ELECTRIC CO	819,111,924	13,308,138.18	
4	PACIFIC REALTY ASSOCIATES	417,932,187	7,282,172.10	
5	NORTHWEST NATURAL GAS CO	408,827,140	6,557,809.66	
6	VERIZON COMMUNICATIONS INC	299,376,000	5,064,127.86	
7	GENENTECH INC	273,303,730	4,640,669.08	
8	COMCAST CORPORATION	263,248,000	4,563,313.90	
9	LAM RESEARCH CORPORATION	198,542,849	3,173,676.81	
10	BV CENTERCAL LLC	155,910,754	2,720,552.67	
11	FRONTIER COMMUNICATIONS	162,261,000	2,693,941.00	
12	PPR WASHINGTON SQUARE LLC	146,100,715	2,592,317.33	
13	MAXIM INTEGRATED PRODUCTS INC	153,532,610	2,531,133.45	
14	FRED MEYER STORES INC	140,639,674	2,521,510.47	
15	WAL-MART	115,195,752	2,079,532.37	
16	WORKDAY INC	109,295,594	1,855,510.40	
17	LINCOLN CENTER LLC	105,641,669	1,838,103.09	
18	BEAVERTON LLC	108,820,030	1,792,675.19	
19	PROVIDENCE HEALTH & SERVICES-OREGON	97,451,845	1,732,412.62	
20	POLYGON WLH LLC	88,522,455	1,617,910.72	

2020-21 Top Taxpayers in Washington County

Wash	Washington County										
	Real	Personal	Mfd Str	Utility	Total	%	Change				
RMV	133,766,797,218	3,441,910,893	276,964,750	2,219,393,227	139,705,066,088	+	15.0%				
M5	109,341,868,448	2,871,671,845	272,286,700	2,219,393,227	114,705,220,220	+	5.3%				
AV	66,176,834,400	2,776,800,234	107,006,720	2,212,722,800	71,273,364,154	+	4.8%				

Enha	Enhanced Sheriff Patrol											
	Real	Personal	Mfd Str	Utility	Total	%	Change					
RMV	39,422,589,938	451,726,849	126,463,470	412,009,294	40,412,789,551	+	10.0%					
M5	36,860,236,678	414,351,094	124,044,710	412,009,294	37,810,641,776	+	4.8%					
AV	22,213,953,920	405,945,190	45,465,550	411,645,900	23,077,010,560	+	5.0%					

Urba	Urban Road Maintenance											
	Real	Personal	Mfd Str	Utility	Total	% (Change					
RMV	39,424,858,468	451,726,849	126,463,470	412,009,294	40,415,058,081	+	10.0%					
M5	36,862,505,208	414,351,094	124,044,710	412,009,294	37,812,910,306	+	4.8%					
AV	22,214,633,530	405,945,190	45,465,550	411,645,900	23,077,690,170	+	5.0%					

Raint	Rainbow Lanes										
	Real	Personal	Mfd Str	Utility	Total	% (Change				
RMV	28,843,840	109,313	210,960	1,068,800	30,232,913	+	6.0%				
M5	24,442,900	109,313	210,960	1,068,800	25,831,973	-	0.4%				
AV	13,907,810	99,724	132,850	1,068,800	15,209,184	+	4.0%				

Metr	Metro											
	Real	Personal	Mfd Str	Utility	Total	%	Change					
RMV	124,731,569,878	3,341,974,112	251,503,210	1,959,824,332	130,284,871,532	+	15.3%					
M5	102,541,348,008	2,780,591,508	247,213,730	1,959,824,332	107,528,977,578	+	5.3%					
AV	61,941,931,900	2,688,350,452	93,908,040	1,953,506,700	66,677,697,092	+	4.7%					

Port	Port of Portland										
	Real	Personal	Mfd Str	Utility	Total	%	Change				
RMV	133,766,797,218	3,441,910,893	276,964,750	2,219,393,227	139,705,066,088	+	15.0%				
M5	109,341,868,448	2,871,671,845	272,286,700	2,219,393,227	114,705,220,220	+	5.3%				
AV	66,176,834,400	2,776,800,234	107,006,720	2,212,722,800	71,273,364,154	+	4.8%				

Tri-M	Tri-Met										
	Real	Personal	Mfd Str	Utility	Total	%	Change				
RMV	125,003,681,358	3,309,041,316	256,339,630	1,999,155,632	130,568,217,936	+	15.3%				
M5	102,701,651,878	2,747,271,004	252,008,780	1,999,155,632	107,700,087,294	+	5.3%				
AV	62,031,314,170	2,655,176,346	94,952,210	1,992,838,000	66,774,280,726	+	4.7%				

North	North Bethany Service District										
	Real	Personal	Mfd Str	Utility	Total	% Change					
RMV	1,444,457,610	115,272	0	9,735,000	1,454,307,882	+ 39.0%					
M5	1,167,274,420	115,272	0	9,735,000	1,177,124,692	+ 13.4%					
AV	695,761,600	109,917	0	9,735,000	705,606,517	+ 13.4%					

Tuala	Tualatin Hills Park & Recreation									
	Real	Personal	Mfd Str	Utility	Total	% Change				
RMV	48,929,480,488	885,805,205	85,647,880	708,812,991	50,609,746,564	+ 12.5%				
M5	45,548,053,828	874,650,799	84,769,040	708,812,991	47,216,286,658	+ 5.2%				
AV	26,821,395,980	823,878,058	32,658,880	708,263,500	28,386,196,418	+ 5.0%				

Aqua	Aquatic District (Tigard/Tualatin)									
	Real	Personal	Mfd Str	Utility	Total	% (Change			
RMV	19,622,071,730	468,472,098	47,939,700	312,488,896	20,450,972,424	+	10.6%			
M5	18,406,324,320	463,997,770	46,401,050	312,488,896	19,229,212,036	+	4.4%			
AV	11,418,508,800	448,571,392	16,847,020	311,993,600	12,195,920,812	+	4.1%			

West	West Multnomah Soil & Water Conservation District									
	Real	Personal	Mfd Str	Utility	Total	% Change				
RMV	193,243,680	433,987	2,460	1,767,000	195,447,127	+ 46.1%				
M5	193,243,390	433,987	2,460	1,767,000	195,446,837	+ 46.1%				
AV	109,449,080	432,123	0	1,767,000	111,648,203	+ 51.0%				

Tuala	Tualatin Soil & Water Conservation District									
	Real	Personal	Mfd Str	Utility	Total	%	Change			
RMV	133,573,553,538	3,441,476,906	276,962,290	2,217,626,227	139,509,618,961	+	14.9%			
M5	109,148,625,058	2,871,237,858	272,284,240	2,217,626,227	114,509,773,383	+	5.3%			
AV	66,067,385,320	2,776,368,111	107,006,720	2,210,955,800	71,161,715,951	+	4.7%			

Clear	Clean Water Services									
	Real	Personal	Mfd Str	Utility	Total	%	Change			
RMV	123,503,820,848	3,267,612,713	234,698,080	1,901,877,724	128,908,009,365	+	15.4%			
M5	101,629,607,708	2,705,990,140	230,671,330	1,901,877,724	106,468,146,902	+	5.4%			
AV	61,354,237,130	2,614,364,049	86,390,860	1,895,569,200	65,950,561,239	+	4.7%			

Portla	Portland Community College									
	Real	Personal	Mfd Str	Utility	Total	%	Change			
RMV	133,766,797,218	3,441,910,893	276,964,750	2,219,393,227	139,705,066,088	+	15.0%			
M5	109,341,868,448	2,871,671,845	272,286,700	2,219,393,227	114,705,220,220	+	5.3%			
AV	66,176,834,400	2,776,800,234	107,006,720	2,212,722,800	71,273,364,154	+	4.8%			

Clack	Clackamas ESD									
	Real	Personal	Mfd Str	Utility	Total	%	Change			
RMV	386,644,440	12,699,538	14,380	6,524,800	405,883,158	+	5.6%			
M5	372,208,680	12,603,287	14,380	6,524,800	391,351,147	+	2.8%			
AV	187,068,770	12,444,629	0	6,524,800	206,038,199	+	4.4%			

Mult	Multnomah ESD										
	Real	Personal	Mfd Str	Utility	Total	% Change					
RMV	683,626,180	536,402	110,020	5,733,000	690,005,602	+ 5.9%					
M5	664,596,170	536,402	110,020	5,733,000	670,975,592	+ 3.0%					
AV	378,210,350	435,086	89,690	5,733,000	384,468,126	+ 4.1%					

NW F	NW Regional ESD									
	Real	Personal	Mfd Str	Utility	Total	%	Change			
RMV	132,451,286,868	3,427,839,585	275,815,900	2,200,722,682	138,355,665,035	+	15.1%			
M5	108,091,609,098	2,857,696,788	271,137,850	2,200,722,682	113,421,166,418	+	5.4%			
AV	65,460,413,290	2,763,153,681	106,320,800	2,194,157,000	70,524,044,771	+	4.8%			

Willa	Willamette ESD										
	Real	Personal	Mfd Str	Utility	Total	% (Change				
RMV	245,239,730	835,368	1,024,450	6,412,745	253,512,293	+	5.2%				
M5	213,454,500	835,368	1,024,450	6,412,745	221,727,063	+	5.6%				
AV	151,141,990	766,838	596,230	6,308,000	158,813,058	+	4.0%				

Bank	Banks School District									
	Real	Personal	Mfd Str	Utility	Total	% C	ìhange			
RMV	1,468,183,830	14,125,466	3,732,390	34,652,067	1,520,693,753	+	13.7%			
M5	1,055,040,310	9,787,184	3,650,490	34,652,067	1,103,130,051	+	7.1%			
AV	644,021,080	9,299,155	2,093,770	34,635,000	690,049,005	+	6.3%			

Beav	Beaverton School District									
	Real	Personal	Mfd Str	Utility	Total	% Change				
RMV	57,414,555,588	1,086,109,144	57,112,290	802,198,824	59,359,975,846	+ 12.5%				
M5	53,252,912,588	1,073,023,838	56,551,120	802,198,824	55,184,686,370	+ 5.1%				
AV	31,401,604,280	1,020,110,727	18,117,410	801,570,600	33,241,403,017	+ 4.8%				

Forest Grove School District									
	Real	Personal	Mfd Str	Utility	Total	% Change			
RMV	5,907,579,340	78,544,464	65,980,270	78,890,208	6,130,994,282	+ 22.9%			
M5	4,629,690,700	71,229,601	64,885,120	78,890,208	4,844,695,629	+ 5.7%			
AV	2,772,739,040	69,000,902	27,726,910	78,785,900	2,948,252,752	+ 4.8%			

Gasto	Gaston School District										
	Real Personal Mfd Str Utility Total		Total	% Change							
RMV	507,724,450	1,883,144	1,407,570	10,519,200	521,534,364	+ 16.9%					
M5	367,317,250	1,745,411	1,407,570	10,519,200	380,989,431	+ 1.8%					
AV	214,704,980	1,600,465	832,460	10,519,200	227,657,105	+ 3.0%					

Hillsb	Hillsboro School District										
	Real	Personal	Mfd Str	Utility	Total	%	Change				
RMV	41,328,558,580	1,557,327,288	72,442,360	825,165,827	43,783,494,055	+	20.0%				
M5	24,897,457,210	1,016,962,793	71,467,160	825,165,827	26,811,052,990	+	6.3%				
AV	15,662,621,200	997,031,013	26,998,130	820,261,800	17,506,912,143	+	4.9%				

Hillsb	Hillsboro School District - Bond										
	Real	Personal	Mfd Str	Utility	Total	%	Change				
RMV	41,382,118,380	1,557,327,288	72,467,280	825,387,827	43,837,300,775	+	19.9%				
M5	24,921,250,390	1,016,962,793	71,492,080	825,387,827	26,835,093,090	+	6.3%				
AV	15,679,140,440	997,031,013	26,998,130	820,483,800	17,523,653,383	+	4.9%				

Lake	Lake Oswego School District										
	Real	Personal	Mfd Str	Utility	Total	% Change					
RMV	140,601,370	3,637,452	0	4,851,800	149,090,622	+ 12.4%					
M5	130,832,710	3,541,201	0	4,851,800	139,225,711	+ 5.0%					
AV	71,885,490	3,458,906	0	4,851,800	80,196,196	+ 5.4%					

Newl	Newberg School District										
	Real	Personal	Mfd Str	Utility	Total	%	Change				
RMV	245,239,730	835,368	1,024,450	6,412,745	253,512,293	+	5.2%				
M5	213,454,500	835,368	1,024,450	6,412,745	221,727,063	+	5.6%				
AV	151,141,990	766,838	596,230	6,308,000	158,813,058	+	4.0%				

Portland School District										
	Real	Personal	Mfd Str	Utility	Total	% Change				
RMV	683,626,180	536,402	110,020	5,733,000	690,005,602	+ 5.9%				
M5	664,596,170	536,402	110,020	5,733,000	670,975,592	+ 3.0%				
AV	378,210,350	435,086	89,690	5,733,000	384,468,126	+ 4.1%				

Scappoose School District										
	Real	Personal	Mfd Str	Utility	Total	% Change				
RMV	27,445,830	24,196	41,590	406,000	27,917,616	+ 26.0%				
M5	11,766,760	24,196	41,590	406,000	12,238,546	+ 11.0%				
AV	7,251,190	24,196	37,540	406,000	7,718,926	+ 9.3%				

Sherv	Sherwood School District										
	Real	Personal	Mfd Str	Utility	Total	% (Change				
RMV	6,175,397,620	224,499,399	27,151,500	136,415,860	6,563,464,379	+	15.3%				
M5	5,492,716,270	224,071,609	26,725,520	136,415,860	5,879,929,259	+	6.3%				
AV	3,356,953,240	220,661,083	13,665,300	135,999,100	3,727,278,723	+	6.1%				

Tigar	Tigard/Tualatin School District										
	Real	Personal	Mfd Str	Utility	Total	%	Change				
RMV	19,622,071,730	468,472,098	47,939,700	312,488,896	20,450,972,424	+	10.6%				
M5	18,406,324,320	463,997,770	46,401,050	312,488,896	19,229,212,036	+	4.4%				
AV	11,418,508,800	448,571,392	16,847,020	311,993,600	12,195,920,812	+	4.1%				

Vern	Vernonia School District										
	Real	Personal	Mfd Str	Utility	Total	%	Change				
RMV	34,381,850	0	8,230	133,800	34,523,880	+	6.9%				
M5	12,995,640	0	8,230	133,800	13,137,670	+	1.5%				
AV	7,252,790	0	2,260	133,800	7,388,850	+	0.1%				

West	West Linn School District										
	Real	Personal	Mfd Str	Utility	Total	% (Change				
RMV	211,431,120	5,916,472	14,380	1,525,000	218,886,972	+	1.3%				
M5	206,764,020	5,916,472	14,380	1,525,000	214,219,872	+	0.8%				
AV	89,939,970	5,840,471	0	1,525,000	97,305,441	+	4.3%				

Banks RFPD										
	Real	Personal	Mfd Str	Utility	Total	% Change				
RMV	1,098,567,420	13,035,541	3,154,280	16,933,810	1,131,691,051	+ 12.0%				
M5	906,067,210	8,984,171	3,068,550	16,933,810	935,053,741	+ 6.7%				
AV	560,302,450	8,622,774	1,706,480	16,916,800	587,548,504	+ 5.6%				

Cornelius RFPD										
	Real	Personal	Mfd Str	Utility	Total	%	Change			
RMV	413,001,680	6,070,171	1,285,120	11,369,800	431,726,771	+	8.3%			
M5	294,436,540	5,887,671	1,269,730	11,369,800	312,963,741	+	6.7%			
AV	182,088,510	5,731,802	451,630	11,369,800	199,641,742	+	5.8%			

Fores	Forest Grove RFPD										
	Real	Personal	Mfd Str	Utility	Total	% (Change				
RMV	1,048,303,380	8,537,412	2,347,480	31,461,271	1,090,649,543	+	7.2%				
M5	762,541,960	7,851,283	2,222,830	31,461,271	804,077,344	+	4.7%				
AV	462,312,730	7,414,414	1,610,500	31,441,100	502,778,744	+	5.2%				

Gasto	Gaston RFPD											
	Real	Personal	Mfd Str	Utility	Total	%	Change					
RMV	599,990,440	5,418,343	1,984,210	11,680,700	619,073,693	+	11.4%					
M5	463,364,170	4,576,126	1,984,210	11,680,700	481,605,206	+	1.7%					
AV	286,589,040	4,422,787	1,190,900	11,680,700	303,883,427	+	3.0%					

Tuala	Tualatin Valley Fire & Rescue										
	Real	Personal	Mfd Str	Utility	Total	%	Change				
RMV	89,535,839,388	1,744,082,971	187,633,100	1,393,481,241	92,861,036,700	+	11.7%				
M5	82,229,265,708	1,694,884,230	184,584,890	1,393,481,241	85,502,216,069	+	5.0%				
AV	49,439,409,820	1,621,772,671	73,820,440	1,393,308,400	52,528,311,331	+	4.8%				

City o	City of Banks										
	Real	Personal	Mfd Str	Utility	Total	% Change					
RMV	282,508,210	3,546,690	381,590	2,757,300	289,193,790	+ 32.2%					
M5	230,066,750	3,521,360	381,590	2,757,300	236,727,000	+ 10.4%					
AV	141,542,560	3,392,828	180,270	2,757,300	147,872,958	+ 8.7%					

City of Beaverton										
	Real	Personal	Mfd Str	Utility	Total	%	Change			
RMV	19,579,276,920	492,144,986	7,593,940	385,964,280	20,464,980,126	+	14.9%			
M5	17,768,596,650	486,034,813	7,568,240	385,964,280	18,648,163,983	+	5.1%			
AV	10,238,386,520	441,857,648	1,250,480	385,635,800	11,067,130,448	+	4.2%			

City o	City of Cornelius										
	Real	Personal	Mfd Str	Utility	Total	% Change					
RMV	1,409,700,480	22,335,397	16,326,710	23,428,408	1,471,790,995	+ 14.5%					
M5	1,290,006,940	21,114,337	15,995,430	23,428,408	1,350,545,115	+ 7.3%					
AV	732,189,860	20,678,711	4,947,350	23,419,300	781,235,221	+ 6.3%					

City c	City of Durham										
	Real	Personal	Mfd Str	Utility	Total	% Change					
RMV	379,279,550	6,856,891	0	3,020,771	389,157,212	+ 3.3%					
M5	372,096,830	6,856,891	0	3,020,771	381,974,492	+ 1.4%					
AV	216,542,000	6,733,338	0	2,998,000	226,273,338	+ 2.9%					

City o	City of Forest Grove										
	Real	Personal	Mfd Str	Utility	Total	%	Change				
RMV	3,627,902,460	42,904,277	48,363,990	27,028,354	3,746,199,081	+	27.6%				
M5	2,928,056,820	39,726,239	47,656,700	27,028,354	3,042,468,113	+	5.6%				
AV	1,768,135,140	38,243,900	20,891,690	27,023,800	1,854,294,530	+	4.4%				

City o	City of Gaston										
	Real	Personal	Mfd Str	Utility	Total	% Change					
RMV	85,770,450	608,065	286,380	1,289,200	87,954,095	+ 23.5%					
M5	66,589,950	608,065	286,380	1,289,200	68,773,595	- 1.3%					
AV	35,925,470	551,421	105,310	1,289,200	37,871,401	+ 1.5%					

City c	City of Hillsboro										
	Real	Personal	Mfd Str	Utility	Total	%	Change				
RMV	35,023,725,280	1,589,663,853	14,822,700	656,550,953	37,284,762,786	+	22.9%				
M5	20,000,323,400	1,081,448,638	14,460,500	656,550,953	21,752,783,491	+	6.4%				
AV	12,461,109,040	1,062,984,046	1,788,880	651,707,400	14,177,589,366	+	4.6%				

City o	City of King City									
	Real	Personal	Mfd Str	Utility	Total	% Change				
RMV	797,218,210	5,606,429	9,988,190	15,815,492	828,628,321	+	6.8%			
M5	776,621,970	5,606,429	9,942,810	15,815,492	807,986,701	+	4.1%			
AV	472,724,930	5,380,319	5,877,320	15,796,000	499,778,569	+	4.5%			

City of King City (Phase-In 2017)									
	Real	Personal	Mfd Str	Utility	Total	% Change			
RMV	109,722,340	0	0	727,000	110,449,340	+ 2.1%			
M5	109,031,730	0	0	727,000	109,758,730	+ 1.5%			
AV	74,142,840	0	0	727,000	74,869,840	+ 3.9%			

City o	City of Lake Oswego										
	Real	Personal	Mfd Str	Utility	Total	% Cl	hange				
RMV	17,741,350	1,390,072	0	160,000	19,291,422	+	5.7%				
M5	17,740,000	1,390,072	0	160,000	19,290,072	+	5.6%				
AV	11,131,650	1,361,091	0	160,000	12,652,741	+ :	13.8%				

City o	City of North Plains										
	Real	Personal	Mfd Str	Utility	Total	% Change					
RMV	627,327,750	9,333,241	185,360	11,243,800	648,090,151	+ 19.4%					
M5	586,663,820	9,104,753	185,360	11,243,800	607,197,733	+ 14.5%					
AV	348,728,410	8,890,180	137,450	11,243,800	368,999,840	+ 13.2%					

City o	City of Portland									
	Real	Personal	Mfd Str	Utility	Total	% Change				
RMV	275,103,880	5,422,924	0	6,033,600	286,560,404	+ 5.9%				
M5	270,154,780	5,255,957	0	6,033,600	281,444,337	+ 4.0%				
AV	161,101,130	5,104,048	0	6,033,600	172,238,778	+ 3.0%				

City c	City of Sherwood										
	Real	Personal	Mfd Str	Utility	Total	% Change					
RMV	3,792,252,920	66,047,694	16,161,580	58,011,569	3,932,473,763	+ 13.8%					
M5	3,496,433,470	65,739,226	16,084,430	58,011,569	3,636,268,695	+ 5.7%					
AV	2,086,495,620	63,806,491	8,057,820	57,879,500	2,216,239,431	+ 5.2%					

City o	City of Tigard									
	Real	Personal	Mfd Str	Utility	Total	% C	Change			
RMV	12,286,380,550	303,713,120	646,870	198,802,655	12,789,543,195	+	13.4%			
M5	11,383,622,070	300,016,993	646,870	198,802,655	11,883,088,588	+	5.7%			
AV	6,893,987,060	286,915,023	49,420	198,520,700	7,379,472,203	+	4.7%			

City o	City of Tigard (Phase-In 2018)									
	Real	Personal	Mfd Str	Utility	Total	% Change				
RMV	818,480	0	0	1,000	819,480	+ 7.5%				
M5	818,480	0	0	1,000	819,480	+ 7.5%				
AV	502,280	0	0	1,000	503,280	+ 3.2%				

City o	City of Tualatin									
	Real	Personal	Mfd Str	Utility	Total	% Ch	nange			
RMV	6,574,667,090	277,051,937	9,452,050	137,927,588	6,999,098,665	+	9.0%			
M5	6,275,218,040	275,981,836	9,211,530	137,927,588	6,698,338,994	+	4.4%			
AV	3,974,971,970	272,970,680	4,689,150	137,717,800	4,390,349,600	+	4.5%			

City o	City of Wilsonville										
	Real	Personal	Mfd Str	Utility	Total	% Change					
RMV	681,532,810	57,119,860	81,200	5,342,000	744,075,870	+ 30.7%					
M5	538,029,400	57,053,665	0	5,342,000	600,425,065	+ 5.5%					
AV	299,706,920	56,615,084	0	5,342,000	361,664,004	+ 5.2%					

Tuala	Tualatin Valley Water									
	Real	Personal	Mfd Str	Utility	Total	% Cl	hange			
RMV	44,434,981,618	1,250,525,673	89,875,820	827,344,220	46,602,727,331	+	13.3%			
M5	40,638,822,208	1,126,788,251	88,859,310	827,344,220	42,681,813,989	+	5.5%			
AV	24,311,008,990	1,098,132,162	35,153,000	825,769,500	26,270,063,652	+	5.1%			

Ralei	Raleigh Water									
	Real	Personal	Mfd Str	Utility	Total	% Cha	nge			
RMV	1,122,381,100	12,068,084	0	9,475,800	1,143,924,984	+ 7	.2%			
M5	1,078,828,400	11,989,420	0	9,475,800	1,100,293,620	+ 3	.1%			
AV	592,091,140	11,598,235	0	9,475,800	613,165,175	+ 3	.9%			

River	Rivergrove Water						
	Real	Personal	Mfd Str	Utility	Total	% Change	
RMV	12,408,420	0	0	126,000	12,534,420	+ 11.2%	
M5	12,408,420	0	0	126,000	12,534,420	+ 11.2%	
AV	6,782,550	0	0	126,000	6,908,550	+ 3.3%	

West Slope Water							
	Real	Personal	Mfd Str	Utility	Total	% Chan	ige
RMV	2,723,785,620	24,419,124	134,330	21,811,000	2,770,150,074	+ 8.2	2%
M5	2,578,004,920	23,458,005	134,330	21,811,000	2,623,408,255	+ 2.5	5%
AV	1,448,158,790	21,869,823	89,690	21,811,000	1,491,929,303	+ 3.6	6%

Wolsborn Water								
	Real	Personal	Mfd Str	Utility	Total	%	Change	
RMV	20,627,430	1,112	0	140,000	20,768,542	+	2.1%	
M5	20,569,870	1,112	0	140,000	20,710,982	+	1.8%	
AV	12,813,540	0	0	140,000	12,953,540	+	3.4%	

Note: For all taxes shown on this report, "Taxes Imposed" are not the same as "Taxes to be Received" because they do not include "Additional Taxes" and "Penalties". Imposed Taxes are found on Line 28 of the Table 4a.

Washington County							
District	Levy Type	Rate	Assd Values (for Rates)	Taxes Imposed			
Washington County	Permanent	2.2484	70,008,528,197	157,414,113.02			
Washington County - After 10/06/01	Bond	0.0674	71,107,123,565	4,792,748.92			
Washington County - After 01/01/13	Local Option	0.6400	71,273,364,154	45,080,823.56			
	Permanent Rate 157,414,113						
"Washington County" Total	Bond	4,792,748.92					
	Local Option I	45,080,823.56					

Regional Services						
District	Levy Туре	Rate	Assd Values (for Rates)	Taxes Imposed		
Metro Service District	Permanent	0.0966	65,499,852,929	6,323,593.30		
Metro Service District - After 10/06/01	Bond	0.3974	66,511,456,503	26,424,580.24		
Metro Service District - After 01/01/13	Local Option	0.0960	66,677,697,092	6,321,369.91		
Port of Portland	Permanent	0.0701	70,008,528,197	4,905,712.56		
	Permanent Ra	11,229,305.86				
"Regional Services" Total	Bond	26,424,580.24				
	Local Option	6,321,369.91				

Special Districts						
District	Levy Туре	Rate	Assd Values (for Rates)	Taxes Imposed		
Enhanced Sheriff Patrol	Permanent	0.6365	23,077,010,560	14,688,515.89		
	Local Option	0.6800	23,077,010,560	15,692,324.53		
Urban Road Maintenance	Permanent	0.2456	23,077,690,170	5,667,879.92		
North Bethany Service District	Permanent	1.2500	705,606,517	882,007.68		
Rainbow Lanes Special Road District	Permanent	0.4888	15,209,184	7,434.25		
Tualatin Soil & Water District *	Permanent	0.0900	69,896,879,994	0.00		
	Billing Rate	0.0854	69,896,879,994	5,972,799.45		
West Multnomah Soil & Water District	Permanent	0.0750	111,648,203	8,373.65		
Tualatin Hills Park & Recreation	Permanent	1.3073	28,050,026,371	36,669,933.61		
Tualatin Hills Park & Rec - After 10/06/01	Bond	0.2863	28,386,196,418	8,126,970.89		

* Tualatin Soil & Water District did not Levy the full, maximum Permanent Rate allowed.

Special Districts (Continued)						
District	Levy Type	Rate	Assd Values (for Rates)	Taxes Imposed		
Tigard/Tualatin Aquatic District	Permanent	0.0900	12,074,999,625	1,087,214.07		
Banks RFPD	Permanent	1.0831	582,091,207	630,507.05		
Banks RFPD - After 10/06/01	Local Option	0.9700	587,548,504	569,922.25		
	Bond	0.4538	587,548,504	266,629.50		
Cornelius RFPD	Permanent	0.6164	199,641,742	123,059.28		
	Local Option	0.2517	199,641,742	0.00		
Forest Grove RFPD	Permanent	1.2766	502,778,744	641,847.38		
Gaston RFPD	Permanent	1.0921	303,883,427	331,847.89		
	Local Option	0.6700	303,883,427	201,761.13		
Tualatin Valley Fire & Rescue	Permanent	1.5252	51,797,082,156	78,969,375.58		
Tualatin Valley Fire & Rescue - After 10/06/01	Bond	0.1415	52,362,090,927	7,409,270.48		
Tualatin Valley Fire & Rescue - After 01/01/13	Local Option	0.4500	52,528,311,331	23,270,841.70		
	Permanent Rate			145,680,795.70		
"Special Districts" Total	Bond	Bond				
	Local Option	Levy		39,734,849.61		

Cities				
District	Levy Type	Rate	Assd Values (for Rates)	Taxes Imposed
City of Banks	Permanent	1.9700	142,415,661	280,559.40
City of Banks - After 10/06/01	Local Option	2.3500	147,872,958	347,501.71
City of Beaverton **	Permanent	4.6180	10,730,960,401	0.00
	Billing Rate	4.2260	10,730,960,401	45,349,781.02
City of Beaverton - After 01/01/13	Bond	0.1816	11,067,130,448	2,009,790.01
City of Cornelius	Permanent	3.9836	777,110,491	3,095,722.64
City of Cornelius - After 01/01/13	Local Option	0.4870	781,235,221	380,462.02
City of Durham	Permanent	0.4927	226,273,338	111,484.90
City of Forest Grove	Permanent	3.9554	1,814,341,960	7,176,491.03
City of Forest Grove - After 10/06/01	Local Option	1.6000	1,854,294,530	2,966,871.17
City of Gaston	Permanent	6.6146	37,871,401	250,365.35

** The City of Beaverton did not Levy the full, maximum Permanent Rate allowed.

Cities (Continued)				
District	Levy Type	Rate	Assd Values (for Rates)	Taxes Imposed
City of Hillsboro	Permanent	3.6665	13,693,650,366	50,208,517.01
City of Hillsboro - After 10/06/01	Local Option	1.7200	14,177,589,366	24,385,107.86
City of King City	Permanent	1.5261	499,778,569	762,712.03
	Local Option	0.6300	499,778,569	314,860.63
City of King City - Phase In 2017	Permanent	1.5261	67,382,856	102,826.35
	Local Option	0.6300	67,382,856	42,451.20
City of Lake Oswego	Permanent	4.9703	12,652,741	59,008.58
City of Lake Oswego - After 10/06/01	Bond	0.2392	12,652,741	2,900.03
City of North Plains	Permanent	2.1712	307,212,343	667,041.0
City of Portland	Permanent	4.5770	172,238,778	697,743.9
	Gap Bond	2.7580	172,238,778	420,500.3
	Bond	0.0476	172,238,778	7,371.8
City of Portland - After 10/06/01	Bond	0.3794	172,238,778	58,750.62
City of Portland - After 01/01/13	Local Option	0.4026	172,238,778	62,806.2
City of Sherwood	Permanent	3.2975	2,049,998,842	6,759,973.0
	Bond	0.1384	2,049,998,842	283,900.42
City of Tigard	Permanent	2.5131	7,258,551,016	18,242,055.4
City of Tigard - After 10/06/01	Local Option	0.2900	7,379,472,203	2,140,048.3
	Bond	0.3306	7,379,472,203	2,439,653.3
City of Tualatin	Permanent	2.2665	4,390,349,600	9,950,727.1
	Bond	0.5914	4,390,349,600	2,596,453.82
City of Wilsonville	Permanent	2.5206	335,189,250	747,667.97
	Permanent Ra	ite		144,462,676.95
"Cities" Total	Bond			7,819,320.31
	Local Option I	Local Option Levy		

Education				
District	Levy Type	Rate	Assd Values (for Rates)	Taxes Imposed
Portland Community College	Permanent	0.2828	70,008,528,197	19,689,165.03
Portland Community College - After 10/06/01	Bond	0.3970	71,107,123,565	28,222,079.10
Clackamas ESD	Permanent	0.3687	206,038,199	68,683.34
Multnomah ESD	Permanent	0.4576	384,468,126	171,427.70
Northwest Regional ESD	Permanent	0.1538	69,259,208,814	10,596,895.32
Willamette ESD	Permanent	0.2967	158,813,058	47,011.38
Banks School District	Permanent	5.0152	684,591,708	3,412,065.70
Banks School District - After 10/06/01	Bond	1.8547	690,049,005	1,279,834.27
Beaverton School District	Permanent	4.6930	32,905,232,970	154,192,740.14
	Bond	0.1380	32,905,232,970	4,541,545.89
Beaverton School District - After 10/06/01	Local Option	1.2500	33,241,403,017	36,693,467.58
	Bond	1.9447	33,241,403,017	64,644,557.2
Forest Grove School District	Permanent	4.9142	2,904,448,879	14,201,377.4
	Bond	1.2983	2,904,448,879	3,770,987.54
Forest Grove School District - After 10/06/01	Bond	1.3044	2,948,252,752	3,845,701.7
Gaston School District	Permanent	5.0494	227,657,105	1,141,892.29
	Bond	1.9735	227,657,105	449,281.2
Hillsboro School District	Permanent	4.9749	16,944,630,276	83,334,107.7
Hillsboro School District (Bond)	Bond	1.3646	17,506,912,143	23,889,932.4
Hillsboro School District (Bond) - After 10/06/01	Bond	0.9109	17,523,653,383	15,962,294.98
Lake Oswego School District	Permanent	4.4707	80,196,196	354,203.60
	Bond	0.9259	80,196,196	73,532.5
Lake Oswego School District - After 10/06/01	Bond	1.1018	80,196,196	87,743.9
Lake Oswego School District - After 01/01/13	Local Option	1.6400	80,196,196	100,240.1
Newberg School District	Permanent	4.6616	158,813,058	738,618.0
Newberg School District - After 10/06/01	Bond	0.4716	158,813,058	74,896.23
Portland School District	Permanent	4.7743	384,468,126	1,783,718.0
Portland School District - After 10/06/01	Permanent	0.5038	384,468,126	188,621.3
	Bond	2.4017	384,468,126	902,126.4
Portland School District - After 01/01/13	Local Option	1.9900	384,468,126	639,530.3
Scappoose School District	Permanent	4.9725	7,718,926	38,133.8
	Bond	1.4182	7,718,926	10,946.9

Education (Continued)						
District	Levy Type	Rate	Assd Values (for Rates)	Taxes Imposed		
Sherwood School District	Permanent	4.8123	3,531,077,037	16,914,244.78		
Sherwood School District - After 10/06/01	Bond	3.8313	3,561,038,134	13,643,597.12		
Tigard-Tualatin School District	Permanent	4.9892	12,074,999,625	59,752,712.78		
Tigard-Tualatin School District - After 10/06/01	Local Option	1.0000	12,195,920,812	10,092,534.03		
	Bond	1.8008	12,195,920,812	21,962,414.60		
Vernonia School District	Permanent	5.0121	7,388,850	36,884.40		
	Bond	1.5686	7,388,850	11,590.06		
West Linn-Wilsonville School District	Permanent	4.8684	97,305,441	396,745.07		
West Linn-Wilsonville SD - After 10/06/01	Local Option	1.5000	97,305,441	112,737.80		
	Bond	3.3312	97,305,441	324,143.85		
	Permanent Rate 367,059					
"Education" Total	Bond			183,697,206.22		
	Local Option	Levy		47,638,509.89		

Grand Totals	Permanent Rate	825,846,139.48
	Bond	238,536,726.56
	Local Option Levy	169,415,662.16

Tax Year 2020-21

NOTE: Where urban renewal increment value impacts the district, report any reduced rate levies on a separate table 4a. **County: Washington**

- 1 Taxing District Code
- 34000000 Washington County (1) 2 Taxing District Name (Co. No.) 3 Counties in which District lies "Gap" Bonds or Permanent Local Option UR Special Levy Bonds 4 Levy Approved Before or After 10/6/01 Inside M5 Limit Inside M5 Limit Inside M5 Limit **Outside M5 Limit** TOTAL Ad Valorem Tax Levies 5 Permanent Levy (if dollar amount) 6 Local Option Levy (if dollar amount) 7 "GAP" Bond Levy 8 Urban Renewal Special Levy 10 TOTAL DOLLAR LEVY (add lines 5 thru 9) Adjustments 11 Amount Raised in Other Counties 12 NET DOLLAR LEVY FOR TAX RATE (line 10 minus line 11) Taxable Property Value (if an urban renewal plan is involved, report reduced rate levies separately)
- 13 Total Assessed Value

9 Bond Levy

- Add: Non-Profit Housing Value 14
- Add: Fish and Wildlife Value 15
- Subtract: Urban Renewal Increment (amt. used only) 16
- 17 VALUE TO COMPUTE THE TAX RATE

Tax Computations

- 18 Tax Rate (for dollar levies, line 12 divided by line 17)
- 19 Amount Tax Rate Will Raise (line 17 times line 18)
- 20 Truncation Loss (for dollar levies only) (line 19 minus line 12)
- 21 Total Timber Offset Amount (county district only)
- 22 Timber Tax Rate (line 21 divided by line 17)
- 23 Billing Rate (line 18 minus line 22)
- 24 Calculated Tax for Extension for District (line 23 x line 17)
- 24a Gain from UR Division of Tax Rate Truncation
- 24b Gain or Loss from UR Division of Tax Across Counties
- 24c Net Tax for Extension (19+24a+24b)
- 25 Actual Tax Extended for District
- 26 District's Gain/Loss from Individual Extension (25 24c)
- 27 District's Compression Loss (enter as a negative number)
- 28 DISTRICT TAXES IMPOSED (line 24c+line 26+line 27)

Additional Taxes/Penalties

- 29 Farmland (ORS 308A.703)
- 30 Forestland (ORS 308A.703)
- 31 Small Tract Forestland (STF) (ORS 308A.703)
- 32 Open Space (ORS 308.770)
- 33
- 34 Historic Property (ORS 358.525)
- 35 Other_
- 36 Late Filing Fee County Only (ORS 308.302)
- 37 Roll Corrections (ORS 311.206), including omitted property/other roll corrections, but excluding roll corrections under ORS 311.208.
- 38 TOTAL ADDITIONAL TAXES/PENALTIES (lines 29 thru 37)
- 39 TOTAL TO BE RECEIVED (line 28 plus line 38)

40 Percentage Schedule (ORS 311.390)

2.2484	-	-	-	2.2484
157,407,174.80	-	-	-	157,407,174.80
-	-	-	-	-
3,887.06	-	-	-	3,887.06
-	-	-	-	-
157,411,061.86	-	-	-	157,411,061.86
157,416,232.87	-	-	-	157,416,232.87
5,171.01	-	-	-	5,171.01
(2,119.85)	-	-		(2,119.85)
157,414,113.02	-	-	-	157,414,113.02

				247,573.92
				42,248.70
				1,026.91
				-
				-
				-
				1,317,752.32
				134,993.27
				1,743,595.12
157,414,113.02	-	-	-	159,157,708.14

0.126517105601

71,273,364,154

1,264,835,957

70,008,528,197

Tax Year 2020-21

NOTE: Where urban renewal increment value impacts the district, report any reduced rate levies on a separate table 4a. **County: Washington**

- 1 Taxing District Code
- 2 Taxing District Name (Co. No.)
- 3 Counties in which District lies
- 4 Levy Approved <u>Before</u> or <u>After</u> 10/6/01

Ad Valorem Tax Levies

- 5 Permanent Levy (if dollar amount)
- 6 Local Option Levy (if dollar amount)
- 7 "GAP" Bond Levy
- 8 Urban Renewal Special Levy

9 Bond Levy

10 TOTAL DOLLAR LEVY (add lines 5 thru 9)

Adjustments

- 11 Amount Raised in Other Counties
- 12 NET DOLLAR LEVY FOR TAX RATE (line 10 minus line 11)

Taxable Property Value (if an urban renewal plan is involved, report reduced rate levies separately)

- 13 Total Assessed Value
- 14 Add: Non-Profit Housing Value
- 15 Add: Fish and Wildlife Value
- 16 Subtract: Urban Renewal Increment (amt. used only)
- 17 VALUE TO COMPUTE THE TAX RATE

Tax Computations

- 18 Tax Rate (for dollar levies, line 12 divided by line 17)
- 19 Amount Tax Rate Will Raise (line 17 times line 18)
- 20 Truncation Loss (for dollar levies only) (line 19 minus line 12)
- 21 Total Timber Offset Amount (county district only)
- 22 Timber Tax Rate (line 21 divided by line 17)
- 23 Billing Rate (line 18 minus line 22)
- 24 Calculated Tax for Extension for District (line 23 x line 17)
- 24a Gain from UR Division of Tax Rate Truncation
- 24b Gain or Loss from UR Division of Tax Across Counties
- 24c Net Tax for Extension (19+24a+24b)
- 25 Actual Tax Extended for District
- 26 District's Gain/Loss from Individual Extension (25 24c)
- 27 District's Compression Loss (enter as a negative number)
- 28 **DISTRICT TAXES IMPOSED** (line 24c+line 26+line 27)

Additional Taxes/Penalties

- 29 Farmland (ORS 308A.703)
- 30 Forestland (ORS 308A.703)
- 31 Small Tract Forestland (STF) (ORS 308A.703)
- 32 Open Space (ORS 308.770)
- 33
- 34 Historic Property (ORS 358.525)
- 35 Other_
- 36 Late Filing Fee County Only (ORS 308.302)
- 37 Roll Corrections (ORS 311.206), including omitted property/other roll corrections, but excluding roll corrections under ORS 311.208.
- 38 TOTAL ADDITIONAL TAXES/PENALTIES (lines 29 thru 37)
- 39 TOTAL TO BE RECEIVED (line 28 plus line 38)

40 Percentage Schedule (ORS 311.390)

Permanent	Local Option	UR Special Levy	Bonds	
			AFTER	
Inside M5 Limit	Inside M5 Limit	Inside M5 Limit	Outside M5 Limit	TOTAL
-				-
	-			-
		-		-
		-		-
			4,795,979.00	4,795,979.00
-	-	-	4,795,979.00	4,795,979.00

-	-	-	-	-
-	-	-	4,795,979.00	4,795,979.00

71,273,364,154
-
-
166,240,589
71,107,123,565

-	-	-	0.0674	0.0674
-	-	-	4,792,620.13	4,792,620.13
-	-	-	3,358.87	3,358.87
-	-	-	123.42	123.42
-	-	-	-	-
-	-	-	4,792,743.55	4,792,743.55
-	-	-	4,792,748.92	4,792,748.92
-	-	-	5.37	5.37
-	-	-		-
-	-	-	4,792,748.92	4,792,748.92

				7,674.65
				1,277.78
				30.88
				-
				-
				-
				-
				4,171.29
				13,154.60
-	-	-	4,792,748.92	4,805,903.52

0.003820292528

340000000 Washington County - After (87)

"Gap" Bonds or

Tax Year 2020-21

NOTE: Where urban renewal increment value impacts the district, report any reduced rate levies on a separate table 4a. **County: Washington**

- 1 Taxing District Code
- 2 Taxing District Name (Co. No.)

Ad Valorem Tax Levies 5 Permanent Levy (if dollar amount) 6 Local Option Levy (if dollar amount)

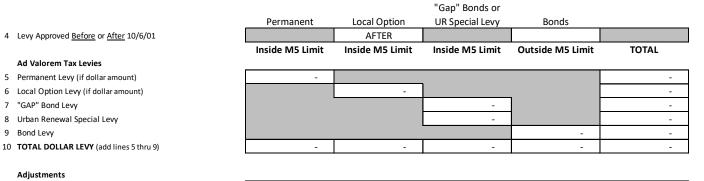
7 "GAP" Bond Levy 8 Urban Renewal Special Levy

Adjustments

9 Bond Levy

3 Counties in which District lies

34000000 Washington County - After 01/01/13 (149)



11 Amount Raised in Other Counties	-	-	-	-	-
12 NET DOLLAR LEVY FOR TAX RATE (line 10 minus line 11)	-	-	-	-	-

Taxable Property Value (if an urban renewal plan is involved, report reduced rate levies separately)

- 13 Total Assessed Value
- Add: Non-Profit Housing Value 14

- Add: Fish and Wildlife Value 15
- Subtract: Urban Renewal Increment (amt. used only) 16
- 17 VALUE TO COMPUTE THE TAX RATE

Tax Computations

- 18 Tax Rate (for dollar levies, line 12 divided by line 17)
- 19 Amount Tax Rate Will Raise (line 17 times line 18)
- 20 Truncation Loss (for dollar levies only) (line 19 minus line 12)
- 21 Total Timber Offset Amount (county district only)
- 22 Timber Tax Rate (line 21 divided by line 17)
- 23 Billing Rate (line 18 minus line 22)
- 24 Calculated Tax for Extension for District (line 23 x line 17)
- 24a Gain from UR Division of Tax Rate Truncation
- 24b Gain or Loss from UR Division of Tax Across Counties
- 24c Net Tax for Extension (19+24a+24b)
- 25 Actual Tax Extended for District
- 26 District's Gain/Loss from Individual Extension (25 24c)
- 27 District's Compression Loss (enter as a negative number)
- 28 DISTRICT TAXES IMPOSED (line 24c+line 26+line 27)

Additional Taxes/Penalties

- 29 Farmland (ORS 308A.703)
- 30 Forestland (ORS 308A.703)
- 31 Small Tract Forestland (STF) (ORS 308A.703)
- 32 Open Space (ORS 308.770)
- 33
- 34 Historic Property (ORS 358.525)
- 35 Other_
- 36 Late Filing Fee County Only (ORS 308.302)
- 37 Roll Corrections (ORS 311.206), including omitted property/other roll corrections, but excluding roll corrections under ORS 311.208.
- 38 TOTAL ADDITIONAL TAXES/PENALTIES (lines 29 thru 37)
- 39 TOTAL TO BE RECEIVED (line 28 plus line 38)

40 Percentage Schedule (ORS 311.390)

-	0.6400	-	-	0.6400
-	45,614,953.06	-	-	45,614,953.06
-	-	-	-	-
-	-	-	-	-
-	-	-	-	-
-	45,614,953.06	-	-	45,614,953.06
-	45,614,948.98	-	-	45,614,948.98
-	(4.08)	-	-	(4.08)
-	(534,125.42)	-		(534,125.42)
-	45,080,823.56	-	-	45,080,823.56

				72,966.94
				12,133.28
				293.11
				-
				-
				-
				-
				39,644.09
				125,037.42
-	45,080,823.56	-	-	45,205,860.98

0.035934889703

71,273,364,154

71,273,364,154

Tax Year 2020-21

NOTE: Where urban renewal increment value impacts the district, report any reduced rate levies on a separate table 4a. **County: Washington**

- 1 Taxing District Code
- 2 Taxing District Name (Co. No.)
- 3 Counties in which District lies
- 4 Levy Approved <u>Before</u> or <u>After</u> 10/6/01

Ad Valorem Tax Levies

- 5 Permanent Levy (if dollar amount)
- 6 Local Option Levy (if dollar amount)
- 7 "GAP" Bond Levy
- 8 Urban Renewal Special Levy

9 Bond Levy

10 TOTAL DOLLAR LEVY (add lines 5 thru 9)

Adjustments

- 11 Amount Raised in Other Counties
- 12 NET DOLLAR LEVY FOR TAX RATE (line 10 minus line 11)

Taxable Property Value (if an urban renewal plan is involved, report reduced rate levies separately)

- 13 Total Assessed Value
- 14 Add: Non-Profit Housing Value
- 15 Add: Fish and Wildlife Value
- 16 Subtract: Urban Renewal Increment (amt. used only)
- 17 VALUE TO COMPUTE THE TAX RATE

Tax Computations

- 18 Tax Rate (for dollar levies, line 12 divided by line 17)
- 19 Amount Tax Rate Will Raise (line 17 times line 18)

20 Truncation Loss (for dollar levies only) (line 19 minus line 12)

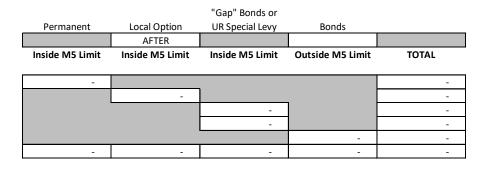
- 21 Total Timber Offset Amount (county district only)
- 22 Timber Tax Rate (line 21 divided by line 17)
- 23 Billing Rate (line 18 minus line 22)
- 24 Calculated Tax for Extension for District (line 23 x line 17)
- 24a Gain from UR Division of Tax Rate Truncation
- 24b Gain or Loss from UR Division of Tax Across Counties
- 24c Net Tax for Extension (19+24a+24b)
- 25 Actual Tax Extended for District
- 26 District's Gain/Loss from Individual Extension (25 24c)
- 27 District's Compression Loss (enter as a negative number)
- 28 **DISTRICT TAXES IMPOSED** (line 24c+line 26+line 27)

Additional Taxes/Penalties

- 29 Farmland (ORS 308A.703)
- 30 Forestland (ORS 308A.703)
- 31 Small Tract Forestland (STF) (ORS 308A.703)
- 32 Open Space (ORS 308.770)
- 33
- 34 Historic Property (ORS 358.525)
- 35 Other_
- 36 Late Filing Fee County Only (ORS 308.302)
- 37 Roll Corrections (ORS 311.206), including omitted property/other roll corrections, but excluding roll corrections under ORS 311.208.
- 38 TOTAL ADDITIONAL TAXES/PENALTIES (lines 29 thru 37)
- 39 TOTAL TO BE RECEIVED (line 28 plus line 38)

40 Percentage Schedule (ORS 311.390)

340009970 Enhanced Sheriff Patrol District (61)



-	-	-	-	-
-	-	-	-	-

0.6365	0.6800	-	-	1.3165
14,688,517.22	15,692,367.18	-	-	30,380,884.40
-	-	-	-	-
-	-	-	-	-
-	-	-	-	-
14,688,517.22	15,692,367.18	-	-	30,380,884.40
14,688,517.70	15,692,367.17	-	-	30,380,884.87
0.48	(0.01)	-	-	0.47
(1.81)	(42.64)	-		(44.45)
14,688,515.89	15,692,324.53	-	-	30,380,840.42

				-
				11,958.37
				-
				-
				-
				-
				-
				1,145.04
				13,103.41
14,688,515.89	15,692,324.53	-	-	30,393,943.83
	-			

0.024160650754

Tax Year 2020-21

NOTE: Where urban renewal increment value impacts the district, report any reduced rate levies on a separate table 4a. **County: Washington**

- 1 Taxing District Code
- 2 Taxing District Name (Co. No.)
- 3 Counties in which District lies
- 4 Levy Approved <u>Before</u> or <u>After</u> 10/6/01

Ad Valorem Tax Levies

- 5 Permanent Levy (if dollar amount)
- 6 Local Option Levy (if dollar amount)
- 7 "GAP" Bond Levy
- 8 Urban Renewal Special Levy
- 9 Bond Levy
- 10 TOTAL DOLLAR LEVY (add lines 5 thru 9)

Adjustments

- 11 Amount Raised in Other Counties
- 12 NET DOLLAR LEVY FOR TAX RATE (line 10 minus line 11)

Taxable Property Value (if an urban renewal plan is involved, report reduced rate levies separately)

- 13 Total Assessed Value
- 14 Add: Non-Profit Housing Value
- 15 Add: Fish and Wildlife Value
- 16 Subtract: Urban Renewal Increment (amt. used only)
- 17 VALUE TO COMPUTE THE TAX RATE

Tax Computations

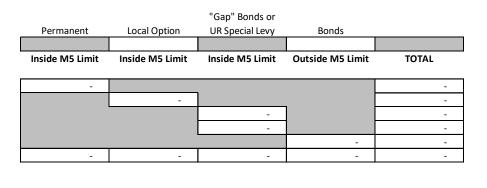
- 18 Tax Rate (for dollar levies, line 12 divided by line 17)
- 19 Amount Tax Rate Will Raise (line 17 times line 18)
- 20 $\,$ Truncation Loss (for dollar levies only) (line 19 minus line 12) $\,$
- 21 Total Timber Offset Amount (county district only)
- 22 Timber Tax Rate (line 21 divided by line 17)
- 23 Billing Rate (line 18 minus line 22)
- 24 Calculated Tax for Extension for District (line 23 x line 17)
- 24a Gain from UR Division of Tax Rate Truncation
- 24b Gain or Loss from UR Division of Tax Across Counties
- 24c Net Tax for Extension (19+24a+24b)
- 25 Actual Tax Extended for District
- 26 District's Gain/Loss from Individual Extension (25 24c)
- 27 District's Compression Loss (enter as a negative number)
- 28 **DISTRICT TAXES IMPOSED** (line 24c+line 26+line 27)

Additional Taxes/Penalties

- 29 Farmland (ORS 308A.703)
- 30 Forestland (ORS 308A.703)
- 31 Small Tract Forestland (STF) (ORS 308A.703)
- 32 Open Space (ORS 308.770)
- 33
- 34 Historic Property (ORS 358.525)
- 35 Other_
- 36 Late Filing Fee County Only (ORS 308.302)
- 37 Roll Corrections (ORS 311.206), including omitted property/other roll corrections, but excluding roll corrections under ORS 311.208.
- 38 TOTAL ADDITIONAL TAXES/PENALTIES (lines 29 thru 37)
- 39 TOTAL TO BE RECEIVED (line 28 plus line 38)

40 Percentage Schedule (ORS 311.390)

340003970		
Urban Road Maintenance District	(75)	



-	-	-	-	-
-	-	-	-	-



0.2456	-	-	-	0.2456
5,667,880.71	-	-	-	5,667,880.71
-	-	-	-	-
-	-	-	-	-
-	-	-	-	-
5,667,880.71	-	-	-	5,667,880.71
5,667,880.62	-	-	-	5,667,880.62
(0.09)	-	-	-	(0.09)
(0.70)	-	-		(0.70)
5,667,879.92	-	-	-	5,667,879.92

				-
				2,230.90
				-
				-
				-
				-
				-
				213.61
				2,444.51
5,667,879.92	-	-	-	5,670,324.43

0.004507435066

Tax Year 2020-21

NOTE: Where urban renewal increment value impacts the district, report any reduced rate levies on a separate table 4a. **County: Washington**

- 1 Taxing District Code
- 2 Taxing District Name (Co. No.)
- 3 Counties in which District lies
- 4 Levy Approved <u>Before</u> or <u>After</u> 10/6/01

Ad Valorem Tax Levies

- 5 Permanent Levy (if dollar amount)
- 6 Local Option Levy (if dollar amount)
- 7 "GAP" Bond Levy
- 8 Urban Renewal Special Levy
- 9 Bond Levy
- 10 TOTAL DOLLAR LEVY (add lines 5 thru 9)

Adjustments

- 11 Amount Raised in Other Counties
- 12 NET DOLLAR LEVY FOR TAX RATE (line 10 minus line 11)

Taxable Property Value (if an urban renewal plan is involved, report reduced rate levies separately)

- 13 Total Assessed Value
- 14 Add: Non-Profit Housing Value
- 15 Add: Fish and Wildlife Value
- 16 Subtract: Urban Renewal Increment (amt. used only)
- 17 VALUE TO COMPUTE THE TAX RATE

Tax Computations

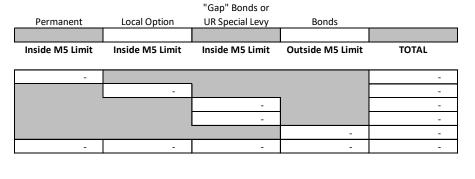
- 18 Tax Rate (for dollar levies, line 12 divided by line 17)
- 19 Amount Tax Rate Will Raise (line 17 times line 18)
- 20 Truncation Loss (for dollar levies only) (line 19 minus line 12)
- 21 Total Timber Offset Amount (county district only)
- 22 Timber Tax Rate (line 21 divided by line 17)
- 23 Billing Rate (line 18 minus line 22)
- 24 Calculated Tax for Extension for District (line 23 x line 17)
- 24a Gain from UR Division of Tax Rate Truncation
- 24b Gain or Loss from UR Division of Tax Across Counties
- 24c Net Tax for Extension (19+24a+24b)
- 25 Actual Tax Extended for District
- 26 District's Gain/Loss from Individual Extension (25 24c)
- 27 District's Compression Loss (enter as a negative number)
- 28 **DISTRICT TAXES IMPOSED** (line 24c+line 26+line 27)

Additional Taxes/Penalties

- 29 Farmland (ORS 308A.703)
- 30 Forestland (ORS 308A.703)
- 31 Small Tract Forestland (STF) (ORS 308A.703)
- 32 Open Space (ORS 308.770)
- 33
- 34 Historic Property (ORS 358.525)
- 35 Other_
- 36 Late Filing Fee County Only (ORS 308.302)
- 37 Roll Corrections (ORS 311.206), including omitted property/other roll corrections, but excluding roll corrections under ORS 311.208.
- 38 TOTAL ADDITIONAL TAXES/PENALTIES (lines 29 thru 37)
- 39 TOTAL TO BE RECEIVED (line 28 plus line 38)

40 Percentage Schedule (ORS 311.390)

	340008094	
North Bethany C	ounty Service	District (102)



-	-	-	-	-
-	-	-	-	-

705,606,517
-
-
-
705,606,517

1.2500	-	-	-	1.2500
882,008.15	-	-	-	882,008.15
-	-	-	-	-
			1	
-	-	-	-	-
-	-	-	-	-
882,008.15	-	-	-	882,008.15
882,010.77	-	-	-	882,010.77
2.62	-	-	-	2.62
(3.09)	-	-		(3.09)
882,007.68	-	-	-	882,007.68

				-
				-
				-
				-
				-
				-
				-
				-
				-
				-
882,007.68	-	-	-	882,007.68
· · · · · · · · · · · · · · · · · · ·	-	-	-	· · · · · · · · · · · · · · · · · · ·

0.000701122554

Tax Year 2020-21

NOTE: Where urban renewal increment value impacts the district, report any reduced rate levies on a separate table 4a. **County: Washington**

- 1 Taxing District Code
- 2 Taxing District Name (Co. No.)
- 3 Counties in which District lies
- 4 Levy Approved <u>Before</u> or <u>After</u> 10/6/01

Ad Valorem Tax Levies

- 5 Permanent Levy (if dollar amount)
- 6 Local Option Levy (if dollar amount)
- 7 "GAP" Bond Levy
- 8 Urban Renewal Special Levy
- 9 Bond Levy
- 10 TOTAL DOLLAR LEVY (add lines 5 thru 9)

Adjustments

- 11 Amount Raised in Other Counties
- 12 NET DOLLAR LEVY FOR TAX RATE (line 10 minus line 11)

Taxable Property Value (if an urban renewal plan is involved, report reduced rate levies separately)

- 13 Total Assessed Value
- 14 Add: Non-Profit Housing Value
- 15 Add: Fish and Wildlife Value
- 16 Subtract: Urban Renewal Increment (amt. used only)
- 17 VALUE TO COMPUTE THE TAX RATE

Tax Computations

- 18 Tax Rate (for dollar levies, line 12 divided by line 17)
- 19 Amount Tax Rate Will Raise (line 17 times line 18)
- 20 $\,$ Truncation Loss (for dollar levies only) (line 19 minus line 12) $\,$
- 21 Total Timber Offset Amount (county district only)
- 22 Timber Tax Rate (line 21 divided by line 17)
- 23 Billing Rate (line 18 minus line 22)
- 24 Calculated Tax for Extension for District (line 23 x line 17)
- 24a Gain from UR Division of Tax Rate Truncation
- 24b Gain or Loss from UR Division of Tax Across Counties
- 24c Net Tax for Extension (19+24a+24b)
- 25 Actual Tax Extended for District
- 26 District's Gain/Loss from Individual Extension (25 24c)
- 27 District's Compression Loss (enter as a negative number)
- 28 **DISTRICT TAXES IMPOSED** (line 24c+line 26+line 27)

Additional Taxes/Penalties

- 29 Farmland (ORS 308A.703)
- 30 Forestland (ORS 308A.703)
- 31 Small Tract Forestland (STF) (ORS 308A.703)
- 32 Open Space (ORS 308.770)
- 33
- 34 Historic Property (ORS 358.525)
- 35 Other_
- 36 Late Filing Fee County Only (ORS 308.302)
- 37 Roll Corrections (ORS 311.206), including omitted property/other roll corrections, but excluding roll corrections under ORS 311.208.
- 38 TOTAL ADDITIONAL TAXES/PENALTIES (lines 29 thru 37)
- 39 TOTAL TO BE RECEIVED (line 28 plus line 38)

40 Percentage Schedule (ORS 311.390)

Rainbow Lanes Special Road District (2)				
	"Gap" Bonds or			

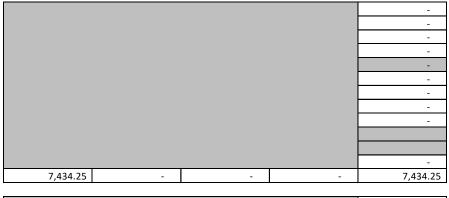
Permanent Local Option UR Special Levy Bonds
Inside M5 Limit Inside M5 Limit Inside M5 Limit Outside M5 Limit

			-
-			-
	-		-
	-		-
		-	-
-	-	-	-
	-		

-	-	-	-	-
-	-	-	-	-

15,209,184
-
-
-
15,209,184

0.4888	-	-	-	0.4888
7,434.25	-	-	-	7,434.25
-	-	-	-	-
-	-	-	_	-
-	-	_	-	_
7,434.25	-	-	-	7,434.25
7,434.25	-	-	-	7,434.25
0.00	-	_	-	0.00
-	-	_		-
7,434.25	-	-	-	7,434.25



0.000005909609

TOTAL

340003170

Tax Year 2020-21

NOTE: Where urban renewal increment value impacts the district, report any reduced rate levies on a separate table 4a. **County: Washington**

- 1 Taxing District Code
- 2 Taxing District Name (Co. No.)3 Counties in which District lies
- 4 Levy Approved <u>Before</u> or <u>After</u> 10/6/01

Ad Valorem Tax Levies

- 5 Permanent Levy (if dollar amount)
- 6 Local Option Levy (if dollar amount)
- 7 "GAP" Bond Levy
- 8 Urban Renewal Special Levy
- 9 Bond Levy
- 10 TOTAL DOLLAR LEVY (add lines 5 thru 9)

Adjustments

- 11 Amount Raised in Other Counties
- 12 NET DOLLAR LEVY FOR TAX RATE (line 10 minus line 11)

Taxable Property Value (if an urban renewal plan is involved, report reduced rate levies separately)

- 13 Total Assessed Value
- 14 Add: Non-Profit Housing Value
- 15 Add: Fish and Wildlife Value
- 16 Subtract: Urban Renewal Increment (amt. used only)
- 17 VALUE TO COMPUTE THE TAX RATE

Tax Computations

- 18 Tax Rate (for dollar levies, line 12 divided by line 17)
- 19 Amount Tax Rate Will Raise (line 17 times line 18)
- 20 $\,$ Truncation Loss (for dollar levies only) (line 19 minus line 12) $\,$
- 21 Total Timber Offset Amount (county district only)
- 22 Timber Tax Rate (line 21 divided by line 17)
- 23 Billing Rate (line 18 minus line 22)
- 24 Calculated Tax for Extension for District (line 23 x line 17)
- 24a Gain from UR Division of Tax Rate Truncation
- 24b Gain or Loss from UR Division of Tax Across Counties
- 24c Net Tax for Extension (19+24a+24b)
- 25 Actual Tax Extended for District
- 26 District's Gain/Loss from Individual Extension (25 24c)
- 27 District's Compression Loss (enter as a negative number)
- 28 **DISTRICT TAXES IMPOSED** (line 24c+line 26+line 27)

Additional Taxes/Penalties

- 29 Farmland (ORS 308A.703)
- 30 Forestland (ORS 308A.703)
- 31 Small Tract Forestland (STF) (ORS 308A.703)
- 32 Open Space (ORS 308.770)
- 33
- 34 Historic Property (ORS 358.525)
- 35 Other_
- 36 Late Filing Fee County Only (ORS 308.302)
- 37 Roll Corrections (ORS 311.206), including omitted property/other roll corrections, but excluding roll corrections under ORS 311.208.
- 38 TOTAL ADDITIONAL TAXES/PENALTIES (lines 29 thru 37)
- 39 TOTAL TO BE RECEIVED (line 28 plus line 38)

40 Percentage Schedule (ORS 311.390)

		Gap Donus of		
Permanent	Local Option	UR Special Levy	Bonds	
Inside M5 Limit	Inside M5 Limit	Inside M5 Limit	Outside M5 Limit	TOTAL
-				-
	-			-
		-		-
		-		-
			-	-
-	-	-	-	-

340008090

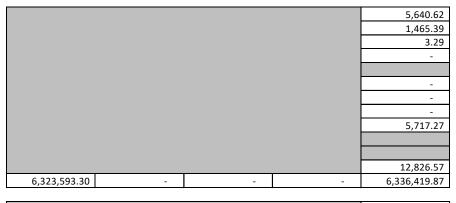
Metro Service District (3)

Multnomah-Clackamas

-	-	-	-	-
-	-	-	-	-

66,677,697,092
-
-
1,177,844,163
65,499,852,929

0.0966	-	-	-	0.0966
6,327,285.79	-	-	-	6,327,285.79
-	-	-	-	-
1,962.54	-	-	-	1,962.54
(5,583.09)	-	-	-	(5,583.09)
6,323,665.24	-	-	-	6,323,665.24
6,323,671.90	-	-	-	6,323,671.90
6.66	-	-	-	6.66
(78.60)	-	-		(78.60)
6,323,593.30	-	-	-	6,323,593.30



Tax Year 2020-21

NOTE: Where urban renewal increment value impacts the district, report any reduced rate levies on a separate table 4a. **County: Washington**

- 1 Taxing District Code
- 2 Taxing District Name (Co. No.)3 Counties in which District lies
- 4 Levy Approved <u>Before</u> or <u>After</u> 10/6/01

Ad Valorem Tax Levies

- 5 Permanent Levy (if dollar amount)
- 6 Local Option Levy (if dollar amount)
- 7 "GAP" Bond Levy
- 8 Urban Renewal Special Levy
- 9 Bond Levy
- 10 TOTAL DOLLAR LEVY (add lines 5 thru 9)

Adjustments

- 11 Amount Raised in Other Counties
- 12 NET DOLLAR LEVY FOR TAX RATE (line 10 minus line 11)

Taxable Property Value (if an urban renewal plan is involved, report reduced rate levies separately)

- 13 Total Assessed Value
- 14 Add: Non-Profit Housing Value
- 15 Add: Fish and Wildlife Value
- 16 Subtract: Urban Renewal Increment (amt. used only)
- 17 VALUE TO COMPUTE THE TAX RATE

Tax Computations

- 18 Tax Rate (for dollar levies, line 12 divided by line 17)
- 19 Amount Tax Rate Will Raise (line 17 times line 18)
- 20~ Truncation Loss (for dollar levies only) (line 19 minus line 12)
- 21 Total Timber Offset Amount (county district only)
- 22 Timber Tax Rate (line 21 divided by line 17)
- 23 Billing Rate (line 18 minus line 22)
- 24 Calculated Tax for Extension for District (line 23 x line 17)
- 24a Gain from UR Division of Tax Rate Truncation
- 24b Gain or Loss from UR Division of Tax Across Counties
- 24c Net Tax for Extension (19+24a+24b)
- 25 Actual Tax Extended for District
- 26 District's Gain/Loss from Individual Extension (25 24c)
- 27 District's Compression Loss (enter as a negative number)
- 28 **DISTRICT TAXES IMPOSED** (line 24c+line 26+line 27)

Additional Taxes/Penalties

- 29 Farmland (ORS 308A.703)
- 30 Forestland (ORS 308A.703)
- 31 Small Tract Forestland (STF) (ORS 308A.703)
- 32 Open Space (ORS 308.770)
- 33
- 34 Historic Property (ORS 358.525)
- 35 Other_
- 36 Late Filing Fee County Only (ORS 308.302)
- 37 Roll Corrections (ORS 311.206), including omitted property/other roll corrections, but excluding roll corrections under ORS 311.208.
- 38 TOTAL ADDITIONAL TAXES/PENALTIES (lines 29 thru 37)
- 39 TOTAL TO BE RECEIVED (line 28 plus line 38)

40 Percentage Schedule (ORS 311.390)

		Gap Bollus Ol		
Permanent	Local Option	UR Special Levy	Bonds	
			AFTER	
Inside M5 Limit	Inside M5 Limit	Inside M5 Limit	Outside M5 Limit	TOTAL
-				-
	-			-
		-		-
		-		-
			74,869,220.00	74,869,220.00
-	-	-	74,869,220.00	74,869,220.00

340008090

Metro Service District - After (93)

Multnomah-Clackamas

-	-	-	48,437,304.82	48,437,304.82
-	-	-	26,431,915.18	26,431,915.18

	66,677,697,092
	-
	-
	166,240,589
	66,511,456,503

- - 0.3974 0.397 - - - 26,431,652.81 26,431,652.8 - - - 262.36 262.3	
<u>262.36</u> 262.3 - <u>92.68</u> 92.6	-
92.68 92.6	-
	-
	-
(7,169.76) (7,169.7	-
26,424,575.73 26,424,575.7	-
26,424,580.24 26,424,580.2	-
4.51 4.5	-
	-
26,424,580.24 26,424,580.2	

				23,867.84
				6,092.93
				14.02
				-
				-
				-
				-
				24,274.40
				54,249.19
-	-	-	26,424,580.24	26,478,829.43

Tax Year 2020-21

NOTE: Where urban renewal increment value impacts the district, report any reduced rate levies on a separate table 4a. **County: Washington**

- 1 Taxing District Code
- 2 Taxing District Name (Co. No.)

Ad Valorem Tax Levies 5 Permanent Levy (if dollar amount) 6 Local Option Levy (if dollar amount)

7 "GAP" Bond Levy 8 Urban Renewal Special Levy

Adjustments

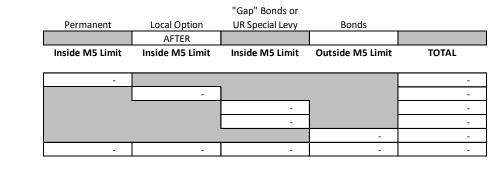
9 Bond Levy

3 Counties in which District lies

4 Levy Approved Before or After 10/6/01

10 TOTAL DOLLAR LEVY (add lines 5 thru 9)

340008090 Metro Service District - After 01/01/13 (140) Multnomah-Clackamas



11 Amount Raised in Other Counties	-	-	-	-	-
12 NET DOLLAR LEVY FOR TAX RATE (line 10 minus line 11)	-	-	-	-	-

Taxable Property Value (if an urban renewal plan is involved, report reduced rate levies separately)

- 13 Total Assessed Value
- Add: Non-Profit Housing Value 14

- Add: Fish and Wildlife Value 15
- Subtract: Urban Renewal Increment (amt. used only) 16
- 17 VALUE TO COMPUTE THE TAX RATE

Tax Computations


- 18 Tax Rate (for dollar levies, line 12 divided by line 17)
- 19 Amount Tax Rate Will Raise (line 17 times line 18)
- 20 Truncation Loss (for dollar levies only) (line 19 minus line 12)
- 21 Total Timber Offset Amount (county district only)
- 22 Timber Tax Rate (line 21 divided by line 17)
- 23 Billing Rate (line 18 minus line 22)
- 24 Calculated Tax for Extension for District (line 23 x line 17)
- 24a Gain from UR Division of Tax Rate Truncation
- 24b Gain or Loss from UR Division of Tax Across Counties
- 24c Net Tax for Extension (19+24a+24b)
- 25 Actual Tax Extended for District
- 26 District's Gain/Loss from Individual Extension (25 24c)
- 27 District's Compression Loss (enter as a negative number)
- 28 DISTRICT TAXES IMPOSED (line 24c+line 26+line 27)

Additional Taxes/Penalties

- 29 Farmland (ORS 308A.703)
- 30 Forestland (ORS 308A.703)
- 31 Small Tract Forestland (STF) (ORS 308A.703)
- 32 Open Space (ORS 308.770)
- 33
- 34 Historic Property (ORS 358.525)
- 35 Other_
- 36 Late Filing Fee County Only (ORS 308.302)
- 37 Roll Corrections (ORS 311.206), including omitted property/other roll corrections, but excluding roll corrections under ORS 311.208.
- 38 TOTAL ADDITIONAL TAXES/PENALTIES (lines 29 thru 37)
- 39 TOTAL TO BE RECEIVED (line 28 plus line 38)

40 Percentage Schedule (ORS 311.390)

-	0.0960	-	-	0.0960
-	6,401,058.92	-	-	6,401,058.92
-	-	-	-	-
-	-	-	-	-
-	-	-	-	-
-	6,401,058.92	-	-	6,401,058.92
-	6,401,058.07	-	-	6,401,058.07
-	(0.85)	-	-	(0.85)
-	(79,688.16)	-		(79,688.16)
-	6,321,369.91	-	-	6,321,369.91



0.005035394671

66,677,697,092

66,677,697,092

Tax Year 2020-21

NOTE: Where urban renewal increment value impacts the district, report any reduced rate levies on a separate table 4a. **County: Washington**

Permanent

Inside M5 Limit

Local Option

Inside M5 Limit

- Taxing District Code
 Taxing District Name (Co. No.)
 Counties in which District lies
- 4 Levy Approved <u>Before</u> or <u>After</u> 10/6/01

Ad Valorem Tax Levies

- 5 Permanent Levy (if dollar amount)
- 6 Local Option Levy (if dollar amount)
- 7 "GAP" Bond Levy
- 8 Urban Renewal Special Levy
- 9 Bond Levy
- 10 TOTAL DOLLAR LEVY (add lines 5 thru 9)

Adjustments

- 11 Amount Raised in Other Counties
- 12 NET DOLLAR LEVY FOR TAX RATE (line 10 minus line 11)

Taxable Property Value (if an urban renewal plan is involved, report reduced rate levies separately)

- 13 Total Assessed Value
- 14 Add: Non-Profit Housing Value
- 15 Add: Fish and Wildlife Value
- 16 Subtract: Urban Renewal Increment (amt. used only)
- 17 VALUE TO COMPUTE THE TAX RATE

Tax Computations

- 18 Tax Rate (for dollar levies, line 12 divided by line 17)
- 19 Amount Tax Rate Will Raise (line 17 times line 18)
- 20 Truncation Loss (for dollar levies only) (line 19 minus line 12)
- 21 Total Timber Offset Amount (county district only)
- 22 Timber Tax Rate (line 21 divided by line 17)
- 23 Billing Rate (line 18 minus line 22)
- 24 Calculated Tax for Extension for District (line 23 x line 17)
- 24a Gain from UR Division of Tax Rate Truncation
- 24b Gain or Loss from UR Division of Tax Across Counties
- 24c Net Tax for Extension (19 + 24a + 24b)
- 25 Actual Tax Extended for District
- 26 District's Gain/Loss from Individual Extension (25 24c)
- 27 District's Compression Loss (enter as a negative number)
- 28 **DISTRICT TAXES IMPOSED** (line 24c+line 26+line 27)

Additional Taxes/Penalties

- 29 Farmland (ORS 308A.703)
- 30 Forestland (ORS 308A.703)
- 31 Small Tract Forestland (STF) (ORS 308A.703)
- 32 Open Space (ORS 308.770)
- 33
- 34 Historic Property (ORS 358.525)
- 35 Other_
- 36 Late Filing Fee County Only (ORS 308.302)
- 37 Roll Corrections (ORS 311.206), including omitted property/other roll corrections, but excluding roll corrections under ORS 311.208.
- 38 TOTAL ADDITIONAL TAXES/PENALTIES (lines 29 thru 37)
- 39 TOTAL TO BE RECEIVED (line 28 plus line 38)

40 Percentage Schedule (ORS 311.390)

				1,167,548,066
				1,167,548,066 65,606,732,660
-	-	-	-	-
-	-	-	-	-
-	-	-	-	-
-	-	-	-	-
-	-	-	-	-
-	-	-	-	-
-	-	-	-	-

340009120

Tri-Met (65)

Multnomah-Clackamas

UR Special Levy

Inside M5 Limit

Bonds

Outside M5 Limit

TOTAL

66,774,280,726



Tax Year 2020-21

NOTE: Where urban renewal increment value impacts the district, report any reduced rate levies on a separate table 4a. **County: Washington**

- 1 Taxing District Code
- 2 Taxing District Name (Co. No.)3 Counties in which District lies
- 4 Levy Approved <u>Before</u> or <u>After</u> 10/6/01

Ad Valorem Tax Levies

- 5 Permanent Levy (if dollar amount)
- 6 Local Option Levy (if dollar amount)
- 7 "GAP" Bond Levy
- 8 Urban Renewal Special Levy
- 9 Bond Levy
- 10 TOTAL DOLLAR LEVY (add lines 5 thru 9)

Adjustments

- 11 Amount Raised in Other Counties
- 12 NET DOLLAR LEVY FOR TAX RATE (line 10 minus line 11)

Taxable Property Value (if an urban renewal plan is involved, report reduced rate levies separately)

- 13 Total Assessed Value
- 14 Add: Non-Profit Housing Value
- 15 Add: Fish and Wildlife Value
- 16 Subtract: Urban Renewal Increment (amt. used only)
- 17 VALUE TO COMPUTE THE TAX RATE

Tax Computations

- 18 Tax Rate (for dollar levies, line 12 divided by line 17)
- 19 Amount Tax Rate Will Raise (line 17 times line 18)
- 20 Truncation Loss (for dollar levies only) (line 19 minus line 12)
- 21 Total Timber Offset Amount (county district only)
- 22 Timber Tax Rate (line 21 divided by line 17)
- 23 Billing Rate (line 18 minus line 22)
- 24 Calculated Tax for Extension for District (line 23 x line 17)
- 24a Gain from UR Division of Tax Rate Truncation
- 24b Gain or Loss from UR Division of Tax Across Counties
- 24c Net Tax for Extension (19+24a+24b)
- 25 Actual Tax Extended for District
- 26 District's Gain/Loss from Individual Extension (25 24c)
- 27 District's Compression Loss (enter as a negative number)
- 28 **DISTRICT TAXES IMPOSED** (line 24c+line 26+line 27)

Additional Taxes/Penalties

- 29 Farmland (ORS 308A.703)
- 30 Forestland (ORS 308A.703)
- 31 Small Tract Forestland (STF) (ORS 308A.703)
- 32 Open Space (ORS 308.770)
- 33
- 34 Historic Property (ORS 358.525)
- 35 Other_
- 36 Late Filing Fee County Only (ORS 308.302)
- 37 Roll Corrections (ORS 311.206), including omitted property/other roll corrections, but excluding roll corrections under ORS 311.208.
- 38 TOTAL ADDITIONAL TAXES/PENALTIES (lines 29 thru 37)
- 39 TOTAL TO BE RECEIVED (line 28 plus line 38)

40 Percentage Schedule (ORS 311.390)

Permanent	Local Option	UR Special Levy	Bonds	
Inside M5 Limit	Inside M5 Limit	Inside M5 Limit	Outside M5 Limit	TOTAL
-				-
	-			-
		-		-
		-		-
			-	-
-	-	-	-	-

340002160

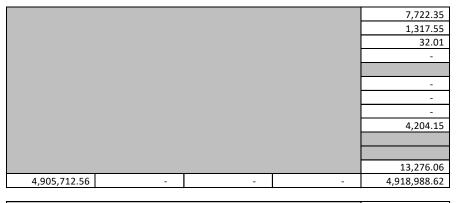
Port of Portland (4)

Multnomah-Clackamas

-	-	-	-	-
-	-	-	-	-

71,273,364,154
-
-
1,264,835,957
70,008,528,197

0.0701	-	-	-	0.0701
4,907,597.83	-	-	-	4,907,597.83
-	-	-	-	-
1,903.88	-	-	-	1,903.88
(3,798.57)	-	-	-	(3,798.57)
4,905,703.14	-	-	-	4,905,703.14
4,905,771.98	-	-	-	4,905,771.98
68.84	-	-	-	68.84
(59.42)	-	-		(59.42)
4,905,712.56	-	-	-	4,905,712.56



Tax Year 2020-21

NOTE: Where urban renewal increment value impacts the district, report any reduced rate levies on a separate table 4a. **County: Washington**

- 1 Taxing District Code
- 2 Taxing District Name (Co. No.)
- 3 Counties in which District lies
- 4 Levy Approved <u>Before</u> or <u>After</u> 10/6/01

Ad Valorem Tax Levies

- 5 Permanent Levy (if dollar amount)
- 6 Local Option Levy (if dollar amount)
- 7 "GAP" Bond Levy
- 8 Urban Renewal Special Levy

9 Bond Levy

10 TOTAL DOLLAR LEVY (add lines 5 thru 9)

Adjustments

- 11 Amount Raised in Other Counties
- 12 NET DOLLAR LEVY FOR TAX RATE (line 10 minus line 11)

Taxable Property Value (if an urban renewal plan is involved, report reduced rate levies separately)

- 13 Total Assessed Value
- 14 Add: Non-Profit Housing Value
- 15 Add: Fish and Wildlife Value
- 16 Subtract: Urban Renewal Increment (amt. used only)
- 17 VALUE TO COMPUTE THE TAX RATE

Tax Computations

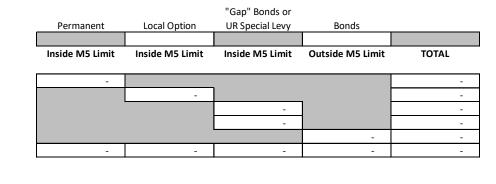
- 18 Tax Rate (for dollar levies, line 12 divided by line 17)
- 19 Amount Tax Rate Will Raise (line 17 times line 18)
- 20 Truncation Loss (for dollar levies only) (line 19 minus line 12)
- 21 Total Timber Offset Amount (county district only)
- 22 Timber Tax Rate (line 21 divided by line 17)
- 23 Billing Rate (line 18 minus line 22)
- 24 Calculated Tax for Extension for District (line 23 x line 17)
- 24a Gain from UR Division of Tax Rate Truncation
- 24b Gain or Loss from UR Division of Tax Across Counties
- 24c Net Tax for Extension (19 + 24a + 24b)
- 25 Actual Tax Extended for District
- 26 District's Gain/Loss from Individual Extension (25 24c)
- 27 District's Compression Loss (enter as a negative number)
- 28 **DISTRICT TAXES IMPOSED** (line 24c+line 26+line 27)

Additional Taxes/Penalties

- 29 Farmland (ORS 308A.703)
- 30 Forestland (ORS 308A.703)
- 31 Small Tract Forestland (STF) (ORS 308A.703)
- 32 Open Space (ORS 308.770)
- 33
- 34 Historic Property (ORS 358.525)
- 35 Other_
- 36 Late Filing Fee County Only (ORS 308.302)
- 37 Roll Corrections (ORS 311.206), including omitted property/other roll corrections, but excluding roll corrections under ORS 311.208.
- 38 TOTAL ADDITIONAL TAXES/PENALTIES (lines 29 thru 37)
- 39 TOTAL TO BE RECEIVED (line 28 plus line 38)

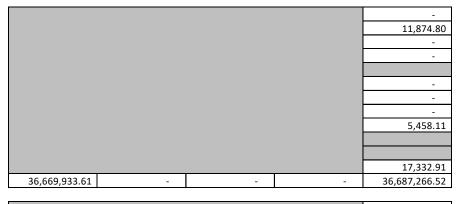
40 Percentage Schedule (ORS 311.390)

340001210 Tualatin Hills Park & Recreation District (38)



-	-	-	-	-
-	-	-	-	-

1.3073	-	-	-	1.3073
36,669,799.47	-	-	-	36,669,799.47
-	-	-	-	-
946.07	_			946.07
940.07	-	-	-	940.07
-	-	-	-	-
36,670,745.54	-	-	-	36,670,745.54
36,670,744.47	-	-	-	36,670,744.47
(1.07)	-	-	-	(1.07)
(810.86)	-	-		(810.86)
36,669,933.61	-	-	-	36,669,933.61



Tax Year 2020-21

NOTE: Where urban renewal increment value impacts the district, report any reduced rate levies on a separate table 4a. **County: Washington**

- 1 Taxing District Code
- 2 Taxing District Name (Co. No.)
- 3 Counties in which District lies

340001210 Tualatin Hills Park & Recreation District - After (110)

- "Gap" Bonds or Permanent Local Option UR Special Levy Bonds 4 Levy Approved Before or After 10/6/01 AFTER Inside M5 Limit Inside M5 Limit Inside M5 Limit **Outside M5 Limit** TOTAL Ad Valorem Tax Levies 5 Permanent Levy (if dollar amount) 6 Local Option Levy (if dollar amount) 7 "GAP" Bond Levy 8 Urban Renewal Special Levy 8,128,679.00 8,128,679.00 8,128,679.00 10 TOTAL DOLLAR LEVY (add lines 5 thru 9) 8,128,679.00 Adjustments 11 Amount Raised in Other Counties
- 12 NET DOLLAR LEVY FOR TAX RATE (line 10 minus line 11)

Taxable Property Value (if an urban renewal plan is involved, report reduced rate levies separately)

13 Total Assessed Value

9 Bond Levy

- Add: Non-Profit Housing Value 14
- Add: Fish and Wildlife Value 15
- Subtract: Urban Renewal Increment (amt. used only) 16
- 17 VALUE TO COMPUTE THE TAX RATE

Tax Computations

- 18 Tax Rate (for dollar levies, line 12 divided by line 17)
- 19 Amount Tax Rate Will Raise (line 17 times line 18)
- 20 Truncation Loss (for dollar levies only) (line 19 minus line 12)
- 21 Total Timber Offset Amount (county district only)
- 22 Timber Tax Rate (line 21 divided by line 17)
- 23 Billing Rate (line 18 minus line 22)
- 24 Calculated Tax for Extension for District (line 23 x line 17)
- 24a Gain from UR Division of Tax Rate Truncation
- 24b Gain or Loss from UR Division of Tax Across Counties
- 24c Net Tax for Extension (19+24a+24b)
- 25 Actual Tax Extended for District
- 26 District's Gain/Loss from Individual Extension (25 24c)
- 27 District's Compression Loss (enter as a negative number)
- 28 DISTRICT TAXES IMPOSED (line 24c+line 26+line 27)

Additional Taxes/Penalties

- 29 Farmland (ORS 308A.703)
- 30 Forestland (ORS 308A.703)
- 31 Small Tract Forestland (STF) (ORS 308A.703)
- 32 Open Space (ORS 308.770)
- 33
- 34 Historic Property (ORS 358.525)
- 35 Other_
- 36 Late Filing Fee County Only (ORS 308.302)
- 37 Roll Corrections (ORS 311.206), including omitted property/other roll corrections, but excluding roll corrections under ORS 311.208.
- 38 TOTAL ADDITIONAL TAXES/PENALTIES (lines 29 thru 37)
- 39 TOTAL TO BE RECEIVED (line 28 plus line 38)

40 Percentage Schedule (ORS 311.390)

-	-	-	0.2863	0.2863
-	-	-	8,126,968.03	8,126,968.03
-	-	-	1,710.97	1,710.97
		1		
-	-	-	-	-
-	-	-	-	-
-	-	-	8,126,968.03	8,126,968.03
-	-	-	8,126,970.89	8,126,970.89
-	-	-	2.86	2.86
-	-	-		-
-	-	-	8,126,970.89	8,126,970.89

8,128,679.00

8,128,679.00

28,386,196,418

28,386,196,418

				-
				2,600.59
				-
				-
				-
				-
				-
				1,227.66
				3,828.25
-	-	-	8,126,970.89	8,130,799.14

Tax Year 2020-21

NOTE: Where urban renewal increment value impacts the district, report any reduced rate levies on a separate table 4a. **County: Washington**

- 1 Taxing District Code
- 2 Taxing District Name (Co. No.)

Ad Valorem Tax Levies5Permanent Levy (if dollar amount)6Local Option Levy (if dollar amount)

7 "GAP" Bond Levy8 Urban Renewal Special Levy

Adjustments

9 Bond Levy

3 Counties in which District lies

4 Levy Approved Before or After 10/6/01

10 TOTAL DOLLAR LEVY (add lines 5 thru 9)

340001530 Tigard/Tualatin Aquatic District (99)

 "Gap" Bonds or

 Permanent
 Local Option
 UR Special Levy
 Bonds

 Inside M5 Limit
 Inside M5 Limit
 Outside M5 Limit
 TOTAL

	-	-	-	-	-
11)	-	-	-	-	-

Taxable Property Value (if an urban renewal plan is involved, report reduced rate levies separately)

- 13 Total Assessed Value
- 14 Add: Non-Profit Housing Value

11 Amount Raised in Other Counties

- 15 Add: Fish and Wildlife Value
- 16 Subtract: Urban Renewal Increment (amt. used only)

12 NET DOLLAR LEVY FOR TAX RATE (line 10 minus line

17 VALUE TO COMPUTE THE TAX RATE

Tax Computations

- 18 Tax Rate (for dollar levies, line 12 divided by line 17)
- 19 Amount Tax Rate Will Raise (line 17 times line 18)
- 20 $\,$ Truncation Loss (for dollar levies only) (line 19 minus line 12) $\,$
- 21 Total Timber Offset Amount (county district only)
- 22 Timber Tax Rate (line 21 divided by line 17)
- 23 Billing Rate (line 18 minus line 22)
- 24 Calculated Tax for Extension for District (line 23 x line 17)
- 24a Gain from UR Division of Tax Rate Truncation
- 24b Gain or Loss from UR Division of Tax Across Counties
- 24c Net Tax for Extension (19+24a+24b)
- 25 Actual Tax Extended for District
- 26 District's Gain/Loss from Individual Extension (25 24c)
- 27 District's Compression Loss (enter as a negative number)
- 28 **DISTRICT TAXES IMPOSED** (line 24c+line 26+line 27)

Additional Taxes/Penalties

- 29 Farmland (ORS 308A.703)
- 30 Forestland (ORS 308A.703)
- 31 Small Tract Forestland (STF) (ORS 308A.703)
- 32 Open Space (ORS 308.770)
- 33
- 34 Historic Property (ORS 358.525)
- 35 Other_
- 36 Late Filing Fee County Only (ORS 308.302)
- 37 Roll Corrections (ORS 311.206), including omitted property/other roll corrections, but excluding roll corrections under ORS 311.208.
- 38 TOTAL ADDITIONAL TAXES/PENALTIES (lines 29 thru 37)
- 39 TOTAL TO BE RECEIVED (line 28 plus line 38)

40 Percentage Schedule (ORS 311.390)

0.0900	-	-	-	0.0900
1,086,749.97	-	-	-	1,086,749.97
-	-	-	-	-
463.32	-	-	-	463.32
-	-	-	-	-
1,087,213.29	-	-	-	1,087,213.29
1,087,214.38	-	-	-	1,087,214.38
1.09	-	-	-	1.09
(0.31)	-	-		(0.31)
1,087,214.07	-	-	-	1,087,214.07

				641.55
				160.47
				-
				-
				-
				-
				-
				581.37
				1,383.39
1,087,214.07	-	-	-	1,088,597.46
	-			

0.000865344201

12,195,920,812

120,921,187

12,074,999,625

Tax Year 2020-21

NOTE: Where urban renewal increment value impacts the district, report any reduced rate levies on a separate table 4a. **County: Washington**

- 1 Taxing District Code
- 2 Taxing District Name (Co. No.)

Ad Valorem Tax Levies5Permanent Levy (if dollar amount)6Local Option Levy (if dollar amount)

7 "GAP" Bond Levy8 Urban Renewal Special Levy

Adjustments

9 Bond Levy

3 Counties in which District lies

4 Levy Approved Before or After 10/6/01

10 TOTAL DOLLAR LEVY (add lines 5 thru 9)

340007495 West Multnomah Soil & Water Conservation District (136) Multnomah - Columbia

 "Gap" Bonds or

 Permanent
 Local Option
 UR Special Levy
 Bonds

 Inside M5 Limit
 Inside M5 Limit
 Inside M5 Limit
 Outside M5 Limit
 TOTAL

 <td

-	-	-	-	-
-	-	-	-	-

Taxable Property Value (if an urban renewal plan is involved, report reduced rate levies separately)

- 13 Total Assessed Value
- 14 Add: Non-Profit Housing Value

11 Amount Raised in Other Counties

- 15 Add: Fish and Wildlife Value
- 16 Subtract: Urban Renewal Increment (amt. used only)

12 NET DOLLAR LEVY FOR TAX RATE (line 10 minus line 11)

17 VALUE TO COMPUTE THE TAX RATE

Tax Computations

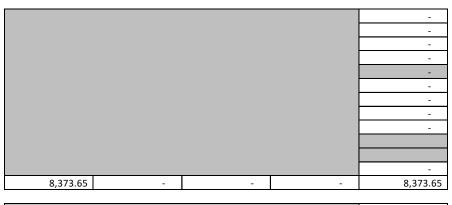
- 18 Tax Rate (for dollar levies, line 12 divided by line 17)
- 19 Amount Tax Rate Will Raise (line 17 times line 18)
- 20 $\,$ Truncation Loss (for dollar levies only) (line 19 minus line 12) $\,$
- 21 Total Timber Offset Amount (county district only)
- 22 Timber Tax Rate (line 21 divided by line 17)
- 23 Billing Rate (line 18 minus line 22)
- 24 Calculated Tax for Extension for District (line 23 x line 17)
- 24a Gain from UR Division of Tax Rate Truncation
- 24b Gain or Loss from UR Division of Tax Across Counties
- 24c Net Tax for Extension (19+24a+24b)
- 25 Actual Tax Extended for District
- 26 District's Gain/Loss from Individual Extension (25 24c)
- 27 District's Compression Loss (enter as a negative number)
- 28 **DISTRICT TAXES IMPOSED** (line 24c+line 26+line 27)

Additional Taxes/Penalties

- 29 Farmland (ORS 308A.703)
- 30 Forestland (ORS 308A.703)
- 31 Small Tract Forestland (STF) (ORS 308A.703)
- 32 Open Space (ORS 308.770)
- 33
- 34 Historic Property (ORS 358.525)
- 35 Other_
- 36 Late Filing Fee County Only (ORS 308.302)
- 37 Roll Corrections (ORS 311.206), including omitted property/other roll corrections, but excluding roll corrections under ORS 311.208.
- 38 TOTAL ADDITIONAL TAXES/PENALTIES (lines 29 thru 37)
- 39 TOTAL TO BE RECEIVED (line 28 plus line 38)

40 Percentage Schedule (ORS 311.390)

0.0750	-	-	-	0.0750
8,373.62	-	-	-	8,373.62
-	-	-	-	-
-	-	-	-	-
-	-	-	-	-
8,373.62	-	-	-	8,373.62
8,373.65	-	-	-	8,373.65
0.03	-	-	-	0.03
-	-	-		-
8,373.65	-	-	-	8,373.65



0.000006656353

111,648,203

111,648,203

Tax Year 2020-21

NOTE: Where urban renewal increment value impacts the district, report any reduced rate levies on a separate table 4a. **County: Washington**

- 1 Taxing District Code
- 2 Taxing District Name (Co. No.)

Ad Valorem Tax Levies5Permanent Levy (if dollar amount)6Local Option Levy (if dollar amount)

7 "GAP" Bond Levy8 Urban Renewal Special Levy

Adjustments

9 Bond Levy

3 Counties in which District lies

4 Levy Approved Before or After 10/6/01

10 TOTAL DOLLAR LEVY (add lines 5 thru 9)

340007312 Tualatin Soil & Water Conservation District (150) Multnomah - Columbia

		"Gap" Bonds or		
Permanent	Local Option	UR Special Levy	Bonds	
Inside M5 Limit	Inside M5 Limit	Inside M5 Limit	Outside M5 Limit	TOTAL
5,976,108.00				5,976,108.0
	-			-
		-		-
		-		-
			-	-
5,976,108.00	-	-	-	5,976,108.0

-	-	-	-	-
5,976,108.00	-	-	-	5,976,108.00

Taxable Property Value (if an urban renewal plan is involved, report reduced rate levies separately)

- 13 Total Assessed Value
- 14 Add: Non-Profit Housing Value

11 Amount Raised in Other Counties

- 15 Add: Fish and Wildlife Value
- 16 Subtract: Urban Renewal Increment (amt. used only)

12 NET DOLLAR LEVY FOR TAX RATE (line 10 minus line 11)

17 VALUE TO COMPUTE THE TAX RATE

Tax Computations

- 18 Tax Rate (for dollar levies, line 12 divided by line 17)
- 19 Amount Tax Rate Will Raise (line 17 times line 18)
- 20 $\,$ Truncation Loss (for dollar levies only) (line 19 minus line 12) $\,$
- 21 Total Timber Offset Amount (county district only)
- 22 Timber Tax Rate (line 21 divided by line 17)
- 23 Billing Rate (line 18 minus line 22)
- 24 Calculated Tax for Extension for District (line 23 x line 17)
- 24a Gain from UR Division of Tax Rate Truncation
- 24b Gain or Loss from UR Division of Tax Across Counties
- 24c Net Tax for Extension (19+24a+24b)
- 25 Actual Tax Extended for District
- 26 District's Gain/Loss from Individual Extension (25 24c)
- 27 District's Compression Loss (enter as a negative number)
- 28 **DISTRICT TAXES IMPOSED** (line 24c+line 26+line 27)

Additional Taxes/Penalties

- 29 Farmland (ORS 308A.703)
- 30 Forestland (ORS 308A.703)
- 31 Small Tract Forestland (STF) (ORS 308A.703)
- 32 Open Space (ORS 308.770)
- 33
- 34 Historic Property (ORS 358.525)
- 35 Other_
- 36 Late Filing Fee County Only (ORS 308.302)
- 37 Roll Corrections (ORS 311.206), including omitted property/other roll corrections, but excluding roll corrections under ORS 311.208.
- 38 TOTAL ADDITIONAL TAXES/PENALTIES (lines 29 thru 37)
- 39 TOTAL TO BE RECEIVED (line 28 plus line 38)

40 Percentage Schedule (ORS 311.390)

				69,896,879,994
0.0854	-	-	-	0.0854
5,969,193.55	-	-	-	5,969,193.55
6,914.45	-	-	-	6,914.45
3,491.99	-	-	-	3,491.99
-	-	-	-	-
5,972,685.54	-	-	-	5,972,685.54
5,972,879.96	-	-	-	5,972,879.96
194.42	-	-	-	194.42
(80.51)	-	-		(80.51)
5,972,799.45	-	-	-	5,972,799.45

				9,409.80
				1,605.31
				39.02
				-
				-
				-
				-
				5,132.97
				16,187.10
5,972,799.45	-	-	-	5,988,986.55

0.004760744878

71,161,715,951

1,264,835,957

69 896 879 994

Tax Year 2020-21

NOTE: Where urban renewal increment value impacts the district, report any reduced rate levies on a separate table 4a. **County: Washington**

- 1 Taxing District Code
- Taxing District Name (Co. No.)
 Counties in which District lies

4 Levy Approved Before or After 10/6/01

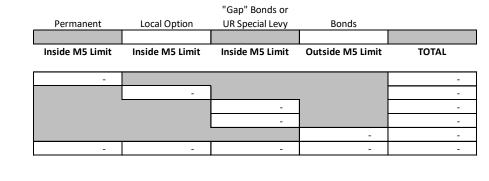
10 TOTAL DOLLAR LEVY (add lines 5 thru 9)

Ad Valorem Tax Levies5Permanent Levy (if dollar amount)6Local Option Levy (if dollar amount)

7 "GAP" Bond Levy8 Urban Renewal Special Levy

9 Bond Levy

11 12 349034000 Portland Development Commission (78) Multnomah-Clackamas



Adjustments					
Amount Raised in Other Counties	-	-	-	-	-
2 NET DOLLAR LEVY FOR TAX RATE (line 10 minus line 11)	-	-	-	-	-

Taxable Property Value (if an urban renewal plan is involved, report reduced rate levies separately)

- 13 Total Assessed Value
- 14 Add: Non-Profit Housing Value
- 15 Add: Fish and Wildlife Value
- 16 Subtract: Urban Renewal Increment (amt. used only)
- 17 VALUE TO COMPUTE THE TAX RATE

Tax Computations


- 18 Tax Rate (for dollar levies, line 12 divided by line 17)
- 19 Amount Tax Rate Will Raise (line 17 times line 18)
- 20 $\,$ Truncation Loss (for dollar levies only) (line 19 minus line 12) $\,$
- 21 Total Timber Offset Amount (county district only)
- 22 Timber Tax Rate (line 21 divided by line 17)
- 23 Billing Rate (line 18 minus line 22)
- 24 Calculated Tax for Extension for District (line 23 x line 17)
- 24a Gain from UR Division of Tax Rate Truncation
- 24b Gain or Loss from UR Division of Tax Across Counties
- 24c Net Tax for Extension (19 + 24a + 24b)
- 25 Actual Tax Extended for District
- 26 District's Gain/Loss from Individual Extension (25 24c)
- 27 District's Compression Loss (enter as a negative number)
- 28 **DISTRICT TAXES IMPOSED** (line 24c+line 26+line 27)

Additional Taxes/Penalties

- 29 Farmland (ORS 308A.703)
- 30 Forestland (ORS 308A.703)
- 31 Small Tract Forestland (STF) (ORS 308A.703)
- 32 Open Space (ORS 308.770)
- 33
- 34 Historic Property (ORS 358.525)
- 35 Other_
- 36 Late Filing Fee County Only (ORS 308.302)
- 37 Roll Corrections (ORS 311.206), including omitted property/other roll corrections, but excluding roll corrections under ORS 311.208.
- 38 TOTAL ADDITIONAL TAXES/PENALTIES (lines 29 thru 37)
- 39 TOTAL TO BE RECEIVED (line 28 plus line 38)

40 Percentage Schedule (ORS 311.390)

-	-	0.2018	-	0.2018
-	-	34,757.79	-	34,757.79
-	-	-	-	-
-	-	-	-	-
-	-	-	-	-
-	-	34,757.79	-	34,757.79
-	-	34,757.73	-	34,757.73
-	-	(0.06)	-	(0.06)
-	-	(181.49)		(181.49)
		34,576.24		34,576.24



0.000027485227

172,238,778

172,238,778

Tax Year 2020-21

NOTE: Where urban renewal increment value impacts the district, report any reduced rate levies on a separate table 4a. **County: Washington**

- 1 Taxing District Code
- 341150000 City of Banks (45) 2 Taxing District Name (Co. No.) 3 Counties in which District lies "Gap" Bonds or Permanent Local Option UR Special Levy Bonds 4 Levy Approved Before or After 10/6/01 Inside M5 Limit Inside M5 Limit Inside M5 Limit **Outside M5 Limit** TOTAL Ad Valorem Tax Levies 5 Permanent Levy (if dollar amount) 6 Local Option Levy (if dollar amount) 8 Urban Renewal Special Levy 10 TOTAL DOLLAR LEVY (add lines 5 thru 9) 11 Amount Raised in Other Counties 12 NET DOLLAR LEVY FOR TAX RATE (line 10 minus line 11)

Taxable Property Value (if an urban renewal plan is involved, report reduced rate levies separately)

13 Total Assessed Value

7 "GAP" Bond Levy

Adjustments

9 Bond Levy

- Add: Non-Profit Housing Value 14
- Add: Fish and Wildlife Value 15
- Subtract: Urban Renewal Increment (amt. used only) 16
- 17 VALUE TO COMPUTE THE TAX RATE

Tax Computations

- 18 Tax Rate (for dollar levies, line 12 divided by line 17)
- 19 Amount Tax Rate Will Raise (line 17 times line 18)
- 20 Truncation Loss (for dollar levies only) (line 19 minus line 12)
- 21 Total Timber Offset Amount (county district only)
- 22 Timber Tax Rate (line 21 divided by line 17)
- 23 Billing Rate (line 18 minus line 22)
- 24 Calculated Tax for Extension for District (line 23 x line 17)
- 24a Gain from UR Division of Tax Rate Truncation
- 24b Gain or Loss from UR Division of Tax Across Counties
- 24c Net Tax for Extension (19+24a+24b)
- 25 Actual Tax Extended for District
- 26 District's Gain/Loss from Individual Extension (25 24c)
- 27 District's Compression Loss (enter as a negative number)
- 28 DISTRICT TAXES IMPOSED (line 24c+line 26+line 27)

Additional Taxes/Penalties

- 29 Farmland (ORS 308A.703)
- 30 Forestland (ORS 308A.703)
- 31 Small Tract Forestland (STF) (ORS 308A.703)
- 32 Open Space (ORS 308.770)
- 33
- 34 Historic Property (ORS 358.525)
- 35 Other_
- 36 Late Filing Fee County Only (ORS 308.302)
- 37 Roll Corrections (ORS 311.206), including omitted property/other roll corrections, but excluding roll corrections under ORS 311.208.
- 38 TOTAL ADDITIONAL TAXES/PENALTIES (lines 29 thru 37)
- 39 TOTAL TO BE RECEIVED (line 28 plus line 38)

40 Percentage Schedule (ORS 311.390)

1.9700	-	-	-	1.9700
280,558.85	-	-	-	280,558.85
-	-	-	-	-
0.52	-	-	-	0.52
-	-	-	-	-
280,559.37	-	-	-	280,559.37
280,559.40	-	-	-	280,559.40
0.03	-	-	-	0.03
-	-	-		-
280,559.40	-	-	-	280,559.40

				-
				-
				-
				-
				-
				-
				-
				-
				-
				-
280,559.40	-	-	-	280,559.40

0.000223021327

147,872,958

5,457,297

142,415,661

Tax Year 2020-21

NOTE: Where urban renewal increment value impacts the district, report any reduced rate levies on a separate table 4a. **County: Washington**

- 1 Taxing District Code
- 2 Taxing District Name (Co. No.)

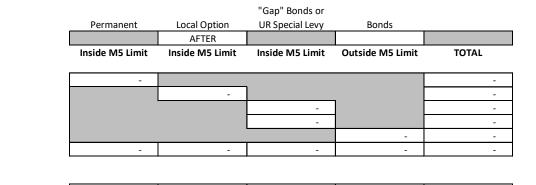
Ad Valorem Tax Levies 5 Permanent Levy (if dollar amount) 6 Local Option Levy (if dollar amount)

3 Counties in which District lies

4 Levy Approved Before or After 10/6/01

10 TOTAL DOLLAR LEVY (add lines 5 thru 9)

341150000



Ad	justme	ents

7 "GAP" Bond Levy 8 Urban Renewal Special Levy

9 Bond Levy

- 11 Amount Raised in Other Counties 12 NET DOLLAR LEVY FOR TAX RATE (line 10 minus line 11)

Taxable Property Value (if an urban renewal plan is involved, report reduced rate levies separately)

- 13 Total Assessed Value
- Add: Non-Profit Housing Value 14
- Add: Fish and Wildlife Value 15
- Subtract: Urban Renewal Increment (amt. used only) 16
- 17 VALUE TO COMPUTE THE TAX RATE

Tax Computations


- 18 Tax Rate (for dollar levies, line 12 divided by line 17)
- 19 Amount Tax Rate Will Raise (line 17 times line 18)
- 20 Truncation Loss (for dollar levies only) (line 19 minus line 12)
- 21 Total Timber Offset Amount (county district only)
- 22 Timber Tax Rate (line 21 divided by line 17)
- 23 Billing Rate (line 18 minus line 22)
- 24 Calculated Tax for Extension for District (line 23 x line 17)
- 24a Gain from UR Division of Tax Rate Truncation
- 24b Gain or Loss from UR Division of Tax Across Counties
- 24c Net Tax for Extension (19+24a+24b)
- 25 Actual Tax Extended for District
- 26 District's Gain/Loss from Individual Extension (25 24c)
- 27 District's Compression Loss (enter as a negative number)
- 28 DISTRICT TAXES IMPOSED (line 24c+line 26+line 27)

Additional Taxes/Penalties

- 29 Farmland (ORS 308A.703)
- 30 Forestland (ORS 308A.703)
- 31 Small Tract Forestland (STF) (ORS 308A.703)
- 32 Open Space (ORS 308.770)
- 33
- 34 Historic Property (ORS 358.525)
- 35 Other_
- 36 Late Filing Fee County Only (ORS 308.302)
- 37 Roll Corrections (ORS 311.206), including omitted property/other roll corrections, but excluding roll corrections under ORS 311.208.
- 38 TOTAL ADDITIONAL TAXES/PENALTIES (lines 29 thru 37)
- 39 TOTAL TO BE RECEIVED (line 28 plus line 38)

40 Percentage Schedule (ORS 311.390)

-	2.3500	-	-	2.3500
-	347,501.45	-	-	347,501.45
-	-	-	-	-
-	-	-	-	-
-	-	-	-	-
-	347,501.45	-	-	347,501.45
-	347,501.71	-	-	347,501.71
-	0.26	-	-	0.26
-	-	-		-
-	347,501.71	-	_	347,501.71



147,872,958

147,872,958


City of Banks - After (154)

Tax Year 2020-21

NOTE: Where urban renewal increment value impacts the district, report any reduced rate levies on a separate table 4a. **County: Washington**

- 1 Taxing District Code
- 341180000 City of Beaverton (46) 2 Taxing District Name (Co. No.) 3 Counties in which District lies "Gap" Bonds or Permanent Local Option UR Special Levy Bonds Inside M5 Limit Inside M5 Limit Inside M5 Limit **Outside M5 Limit** TOTAL
 - 11,067,130,448 336,170,047 10,730,960,401

4.2260	-	-	-	4.2260
45,349,038.65	-	-	-	45,349,038.65
-	-	-	-	-
741.78	-	-	-	741.78
-	-	-	-	-
45,349,780.43	-	-	-	45,349,780.43
45,349,781.02	-	-	-	45,349,781.02
0.59	-	-	-	0.59
-	-	-		-
45,349,781.02	-	-	-	45,349,781.02



4 Levy Approved Before or After 10/6/01

Ad Valorem Tax Levies

- 5 Permanent Levy (if dollar amount)
- 6 Local Option Levy (if dollar amount)
- 7 "GAP" Bond Levy
- 8 Urban Renewal Special Levy
- 9 Bond Levy
- 10 TOTAL DOLLAR LEVY (add lines 5 thru 9)

Adjustments

- 11 Amount Raised in Other Counties
- 12 NET DOLLAR LEVY FOR TAX RATE (line 10 minus line 11)

Taxable Property Value (if an urban renewal plan is involved, report reduced rate levies separately)

- 13 Total Assessed Value
- Add: Non-Profit Housing Value 14
- Add: Fish and Wildlife Value 15
- Subtract: Urban Renewal Increment (amt. used only) 16
- 17 VALUE TO COMPUTE THE TAX RATE

Tax Computations

- 18 Tax Rate (for dollar levies, line 12 divided by line 17)
- 19 Amount Tax Rate Will Raise (line 17 times line 18)
- 20 Truncation Loss (for dollar levies only) (line 19 minus line 12)
- 21 Total Timber Offset Amount (county district only)
- 22 Timber Tax Rate (line 21 divided by line 17)
- 23 Billing Rate (line 18 minus line 22)
- 24 Calculated Tax for Extension for District (line 23 x line 17)
- 24a Gain from UR Division of Tax Rate Truncation
- 24b Gain or Loss from UR Division of Tax Across Counties
- 24c Net Tax for Extension (19+24a+24b)
- 25 Actual Tax Extended for District
- 26 District's Gain/Loss from Individual Extension (25 24c)
- 27 District's Compression Loss (enter as a negative number)
- 28 DISTRICT TAXES IMPOSED (line 24c+line 26+line 27)

Additional Taxes/Penalties

- 29 Farmland (ORS 308A.703)
- 30 Forestland (ORS 308A.703)
- 31 Small Tract Forestland (STF) (ORS 308A.703)
- 32 Open Space (ORS 308.770)
- 33
- 34 Historic Property (ORS 358.525)
- 35 Other_
- 36 Late Filing Fee County Only (ORS 308.302)
- 37 Roll Corrections (ORS 311.206), including omitted property/other roll corrections, but excluding roll corrections under ORS 311.208.
- 38 TOTAL ADDITIONAL TAXES/PENALTIES (lines 29 thru 37)
- 39 TOTAL TO BE RECEIVED (line 28 plus line 38)

40 Percentage Schedule (ORS 311.390)

Tax Year 2020-21

NOTE: Where urban renewal increment value impacts the district, report any reduced rate levies on a separate table 4a. **County: Washington**

- 1 Taxing District Code
- Taxing District Name (Co. No.)
 Counties in which District lies
- 4 Levy Approved <u>Before</u> or <u>After</u> 10/6/01

Ad Valorem Tax Levies

- 5 Permanent Levy (if dollar amount)
- 6 Local Option Levy (if dollar amount)
- 7 "GAP" Bond Levy
- 8 Urban Renewal Special Levy

9 Bond Levy

10 TOTAL DOLLAR LEVY (add lines 5 thru 9)

Adjustments

- 11 Amount Raised in Other Counties
- 12 NET DOLLAR LEVY FOR TAX RATE (line 10 minus line 11)

Taxable Property Value (if an urban renewal plan is involved, report reduced rate levies separately)

- 13 Total Assessed Value
- 14 Add: Non-Profit Housing Value
- 15 Add: Fish and Wildlife Value
- 16 Subtract: Urban Renewal Increment (amt. used only)
- 17 VALUE TO COMPUTE THE TAX RATE

Tax Computations

- 18 Tax Rate (for dollar levies, line 12 divided by line 17)
- 19 Amount Tax Rate Will Raise (line 17 times line 18)
- 20~ Truncation Loss (for dollar levies only) (line 19 minus line 12)
- 21 Total Timber Offset Amount (county district only)
- 22 Timber Tax Rate (line 21 divided by line 17)
- 23 Billing Rate (line 18 minus line 22)
- 24 Calculated Tax for Extension for District (line 23 x line 17)
- 24a Gain from UR Division of Tax Rate Truncation
- 24b Gain or Loss from UR Division of Tax Across Counties
- 24c Net Tax for Extension (19+24a+24b)
- 25 Actual Tax Extended for District
- 26 District's Gain/Loss from Individual Extension (25 24c)
- 27 District's Compression Loss (enter as a negative number)
- 28 **DISTRICT TAXES IMPOSED** (line 24c+line 26+line 27)

Additional Taxes/Penalties

- 29 Farmland (ORS 308A.703)
- 30 Forestland (ORS 308A.703)
- 31 Small Tract Forestland (STF) (ORS 308A.703)
- 32 Open Space (ORS 308.770)
- 33
- 34 Historic Property (ORS 358.525)
- 35 Other_
- 36 Late Filing Fee County Only (ORS 308.302)
- 37 Roll Corrections (ORS 311.206), including omitted property/other roll corrections, but excluding roll corrections under ORS 311.208.
- 38 TOTAL ADDITIONAL TAXES/PENALTIES (lines 29 thru 37)
- 39 TOTAL TO BE RECEIVED (line 28 plus line 38)

40 Percentage Schedule (ORS 311.390)

Permanent	Local Option	UR Special Levy	Bonds	
			AFTER	
Inside M5 Limit	Inside M5 Limit	Inside M5 Limit	Outside M5 Limit	TOTAL
-				-
	-			-
		-		-
		-		-
			2,010,010.00	2,010,010.00
-	-	-	2,010,010.00	2,010,010.00

341180000


City of Beaverton - After (151)

"Gap" Bonds or

-	-	-	-	-
-	-	-	2,010,010.00	2,010,010.00

11,067,130,448
-
-
-
11,067,130,448

-	-	-	0.1816	0.1816
-	-	-	2,009,790.89	2,009,790.89
-	-	-	219.11	219.11
-	-	-	-	-
-	-	-	-	-
-	-	-	2,009,790.89	2,009,790.89
-	-	-	2,009,790.01	2,009,790.01
-	-	-	(0.88)	(0.88)
-	-	-		-
-	-	-	2,009,790.01	2,009,790.01



Tax Year 2020-21

NOTE: Where urban renewal increment value impacts the district, report any reduced rate levies on a separate table 4a. **County: Washington**

- 1 Taxing District Code
- 341410000 City of Cornelius (47) 2 Taxing District Name (Co. No.) 3 Counties in which District lies "Gap" Bonds or Permanent Local Option UR Special Levy Bonds 4 Levy Approved Before or After 10/6/01 Inside M5 Limit Inside M5 Limit Inside M5 Limit **Outside M5 Limit** TOTAL Ad Valorem Tax Levies 5 Permanent Levy (if dollar amount) 6 Local Option Levy (if dollar amount) 7 "GAP" Bond Levy 8 Urban Renewal Special Levy 10 TOTAL DOLLAR LEVY (add lines 5 thru 9) 11 Amount Raised in Other Counties 12 NET DOLLAR LEVY FOR TAX RATE (line 10 minus line 11)
 - Taxable Property Value (if an urban renewal plan is involved, report reduced rate levies separately)
- 13 Total Assessed Value

Adjustments

9 Bond Levy

- Add: Non-Profit Housing Value 14
- Add: Fish and Wildlife Value 15
- Subtract: Urban Renewal Increment (amt. used only) 16
- 17 VALUE TO COMPUTE THE TAX RATE

Tax Computations

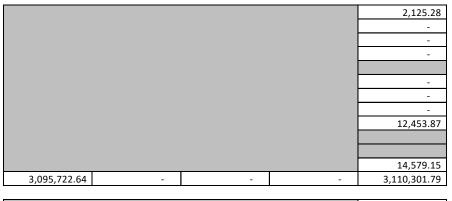
- 18 Tax Rate (for dollar levies, line 12 divided by line 17)
- 19 Amount Tax Rate Will Raise (line 17 times line 18)
- 20 Truncation Loss (for dollar levies only) (line 19 minus line 12)
- 21 Total Timber Offset Amount (county district only)
- 22 Timber Tax Rate (line 21 divided by line 17)
- 23 Billing Rate (line 18 minus line 22)
- 24 Calculated Tax for Extension for District (line 23 x line 17)
- 24a Gain from UR Division of Tax Rate Truncation
- 24b Gain or Loss from UR Division of Tax Across Counties
- 24c Net Tax for Extension (19+24a+24b)
- 25 Actual Tax Extended for District
- 26 District's Gain/Loss from Individual Extension (25 24c)
- 27 District's Compression Loss (enter as a negative number)
- 28 DISTRICT TAXES IMPOSED (line 24c+line 26+line 27)

Additional Taxes/Penalties

- 29 Farmland (ORS 308A.703)
- 30 Forestland (ORS 308A.703)
- 31 Small Tract Forestland (STF) (ORS 308A.703)
- 32 Open Space (ORS 308.770)
- 33
- 34 Historic Property (ORS 358.525)
- 35 Other_
- 36 Late Filing Fee County Only (ORS 308.302)
- 37 Roll Corrections (ORS 311.206), including omitted property/other roll corrections, but excluding roll corrections under ORS 311.208.
- 38 TOTAL ADDITIONAL TAXES/PENALTIES (lines 29 thru 37)
- 39 TOTAL TO BE RECEIVED (line 28 plus line 38)

40 Percentage Schedule (ORS 311.390)

3.9836	-	-	-	3.9836
3,095,697.35	-	-	-	3,095,697.35
-	-	-	-	-
			1	
25.33	-	-	-	25.33
-	-	-	-	-
3,095,722.68	-	-	-	3,095,722.68
3,095,722.64	-	-	-	3,095,722.64
(0.04)	-	-	-	(0.04)
-	-	-		-
3,095,722.64	-	-	-	3,095,722.64



0.002472430550

781,235,221

4,124,730

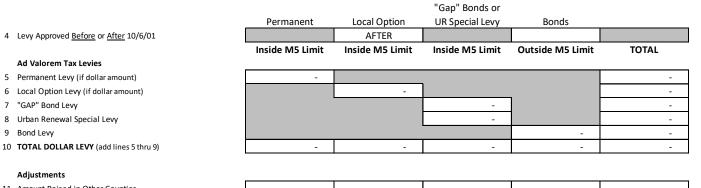
777,110,491

Tax Year 2020-21

NOTE: Where urban renewal increment value impacts the district, report any reduced rate levies on a separate table 4a. **County: Washington**

- 1 Taxing District Code
- 2 Taxing District Name (Co. No.)
- 3 Counties in which District lies

341410000 City of Cornelius - After 1/1/2013 (161)



- 11 Amount Raised in Other Counties
- 12 NET DOLLAR LEVY FOR TAX RATE (line 10 minus line 11)

Taxable Property Value (if an urban renewal plan is involved, report reduced rate levies separately)

13 Total Assessed Value

7 "GAP" Bond Levy

Adjustments

9 Bond Levy

- Add: Non-Profit Housing Value 14
- Add: Fish and Wildlife Value 15
- Subtract: Urban Renewal Increment (amt. used only) 16
- 17 VALUE TO COMPUTE THE TAX RATE

Tax Computations

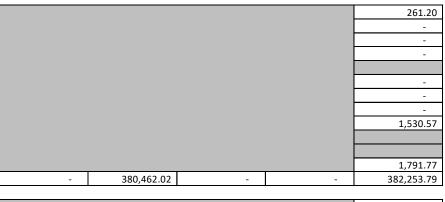
- 18 Tax Rate (for dollar levies, line 12 divided by line 17)
- 19 Amount Tax Rate Will Raise (line 17 times line 18)
- 20 Truncation Loss (for dollar levies only) (line 19 minus line 12)
- 21 Total Timber Offset Amount (county district only)
- 22 Timber Tax Rate (line 21 divided by line 17)
- 23 Billing Rate (line 18 minus line 22)
- 24 Calculated Tax for Extension for District (line 23 x line 17)
- 24a Gain from UR Division of Tax Rate Truncation
- 24b Gain or Loss from UR Division of Tax Across Counties
- 24c Net Tax for Extension (19+24a+24b)
- 25 Actual Tax Extended for District
- 26 District's Gain/Loss from Individual Extension (25 24c)
- 27 District's Compression Loss (enter as a negative number)
- 28 DISTRICT TAXES IMPOSED (line 24c+line 26+line 27)

Additional Taxes/Penalties

- 29 Farmland (ORS 308A.703)
- 30 Forestland (ORS 308A.703)
- 31 Small Tract Forestland (STF) (ORS 308A.703)
- 32 Open Space (ORS 308.770)
- 33
- 34 Historic Property (ORS 358.525)
- 35 Other_
- 36 Late Filing Fee County Only (ORS 308.302)
- 37 Roll Corrections (ORS 311.206), including omitted property/other roll corrections, but excluding roll corrections under ORS 311.208.
- 38 TOTAL ADDITIONAL TAXES/PENALTIES (lines 29 thru 37)
- 39 TOTAL TO BE RECEIVED (line 28 plus line 38)

40 Percentage Schedule (ORS 311.390)

			1	
-	0.4870	-	-	0.4870
-	380,461.55	-	-	380,461.55
-	-	-	-	-
			1	
-	-	-	-	-
-	-	-	-	-
-	380,461.55	-	-	380,461.55
-	380,462.02	-	-	380,462.02
-	0.47	-	-	0.47
-	-	-		-
	380,462.02			380,462.02



0.000303859887

781,235,221

781,235,221

Tax Year 2020-21

NOTE: Where urban renewal increment value impacts the district, report any reduced rate levies on a separate table 4a. **County: Washington**

- 1 Taxing District Code
- 341570000 City of Durham (48) 2 Taxing District Name (Co. No.) 3 Counties in which District lies "Gap" Bonds or Permanent Local Option UR Special Levy Bonds 4 Levy Approved Before or After 10/6/01 Inside M5 Limit Inside M5 Limit Inside M5 Limit **Outside M5 Limit** TOTAL Ad Valorem Tax Levies 5 Permanent Levy (if dollar amount) 6 Local Option Levy (if dollar amount) 7 "GAP" Bond Levy 8 Urban Renewal Special Levy 10 TOTAL DOLLAR LEVY (add lines 5 thru 9) 11 Amount Raised in Other Counties 12 NET DOLLAR LEVY FOR TAX RATE (line 10 minus line 11)

Taxable Property Value (if an urban renewal plan is involved, report reduced rate levies separately)

13 Total Assessed Value

Adjustments

9 Bond Levy

- Add: Non-Profit Housing Value 14
- Add: Fish and Wildlife Value 15
- Subtract: Urban Renewal Increment (amt. used only) 16
- 17 VALUE TO COMPUTE THE TAX RATE

Tax Computations

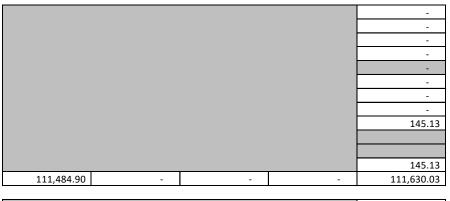
- 18 Tax Rate (for dollar levies, line 12 divided by line 17)
- 19 Amount Tax Rate Will Raise (line 17 times line 18)
- 20 Truncation Loss (for dollar levies only) (line 19 minus line 12)
- 21 Total Timber Offset Amount (county district only)
- 22 Timber Tax Rate (line 21 divided by line 17)
- 23 Billing Rate (line 18 minus line 22)
- 24 Calculated Tax for Extension for District (line 23 x line 17)
- 24a Gain from UR Division of Tax Rate Truncation
- 24b Gain or Loss from UR Division of Tax Across Counties
- 24c Net Tax for Extension (19+24a+24b)
- 25 Actual Tax Extended for District
- 26 District's Gain/Loss from Individual Extension (25 24c)
- 27 District's Compression Loss (enter as a negative number)
- 28 DISTRICT TAXES IMPOSED (line 24c+line 26+line 27)

Additional Taxes/Penalties

- 29 Farmland (ORS 308A.703)
- 30 Forestland (ORS 308A.703)
- 31 Small Tract Forestland (STF) (ORS 308A.703)
- 32 Open Space (ORS 308.770)
- 33
- 34 Historic Property (ORS 358.525)
- 35 Other_
- 36 Late Filing Fee County Only (ORS 308.302)
- 37 Roll Corrections (ORS 311.206), including omitted property/other roll corrections, but excluding roll corrections under ORS 311.208.
- 38 TOTAL ADDITIONAL TAXES/PENALTIES (lines 29 thru 37)
- 39 TOTAL TO BE RECEIVED (line 28 plus line 38)

40 Percentage Schedule (ORS 311.390)

0.4927	-	-	-	0.4927
111,484.87	-	-	-	111,484.87
-	-	-	-	-
-	-	-	-	-
-	-	-	-	-
111,484.87	-	-	-	111,484.87
111,484.90	-	-	-	111,484.90
0.03	-	-	-	0.03
-	-	-		-
111,484.90	-	-	-	111,484.90



0.000088736565

226,273,338

226,273,338

Tax Year 2020-21

NOTE: Where urban renewal increment value impacts the district, report any reduced rate levies on a separate table 4a. **County: Washington**

- 1 Taxing District Code
- 341690000 City of Forest Grove (49) 2 Taxing District Name (Co. No.) 3 Counties in which District lies "Gap" Bonds or Permanent Local Option UR Special Levy Bonds 4 Levy Approved Before or After 10/6/01 Inside M5 Limit Inside M5 Limit Inside M5 Limit **Outside M5 Limit** TOTAL Ad Valorem Tax Levies 5 Permanent Levy (if dollar amount) 6 Local Option Levy (if dollar amount) 8 Urban Renewal Special Levy 10 TOTAL DOLLAR LEVY (add lines 5 thru 9) 11 Amount Raised in Other Counties 12 NET DOLLAR LEVY FOR TAX RATE (line 10 minus line 11)

Taxable Property Value (if an urban renewal plan is involved, report reduced rate levies separately)

13 Total Assessed Value

7 "GAP" Bond Levy

Adjustments

9 Bond Levy

- Add: Non-Profit Housing Value 14
- Add: Fish and Wildlife Value 15
- Subtract: Urban Renewal Increment (amt. used only) 16
- 17 VALUE TO COMPUTE THE TAX RATE

Tax Computations

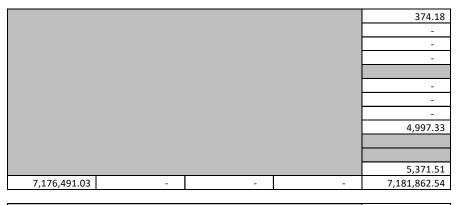
- 18 Tax Rate (for dollar levies, line 12 divided by line 17)
- 19 Amount Tax Rate Will Raise (line 17 times line 18)
- 20 Truncation Loss (for dollar levies only) (line 19 minus line 12)
- 21 Total Timber Offset Amount (county district only)
- 22 Timber Tax Rate (line 21 divided by line 17)
- 23 Billing Rate (line 18 minus line 22)
- 24 Calculated Tax for Extension for District (line 23 x line 17)
- 24a Gain from UR Division of Tax Rate Truncation
- 24b Gain or Loss from UR Division of Tax Across Counties
- 24c Net Tax for Extension (19+24a+24b)
- 25 Actual Tax Extended for District
- 26 District's Gain/Loss from Individual Extension (25 24c)
- 27 District's Compression Loss (enter as a negative number)
- 28 DISTRICT TAXES IMPOSED (line 24c+line 26+line 27)

Additional Taxes/Penalties

- 29 Farmland (ORS 308A.703)
- 30 Forestland (ORS 308A.703)
- 31 Small Tract Forestland (STF) (ORS 308A.703)
- 32 Open Space (ORS 308.770)
- 33
- 34 Historic Property (ORS 358.525)
- 35 Other_
- 36 Late Filing Fee County Only (ORS 308.302)
- 37 Roll Corrections (ORS 311.206), including omitted property/other roll corrections, but excluding roll corrections under ORS 311.208.
- 38 TOTAL ADDITIONAL TAXES/PENALTIES (lines 29 thru 37)
- 39 TOTAL TO BE RECEIVED (line 28 plus line 38)

40 Percentage Schedule (ORS 311.390)

3.9554	-	-	-	3.9554
7,176,448.19	-	-	-	7,176,448.19
-	-	-	-	-
42.51	-	-	-	42.51
-	-	-	-	-
7,176,490.70	-	-	-	7,176,490.70
7,176,491.03	-	-	-	7,176,491.03
0.33	-	-	-	0.33
-	-	-		-
7,176,491.03	-	-	-	7,176,491.03



0.005708981815

1,854,294,530

39,952,570

1,814,341,960

Tax Year 2020-21

NOTE: Where urban renewal increment value impacts the district, report any reduced rate levies on a separate table 4a. **County: Washington**

- 1 Taxing District Code
- 2 Taxing District Name (Co. No.)

Ad Valorem Tax Levies5Permanent Levy (if dollar amount)6Local Option Levy (if dollar amount)

"GAP" Bond Levy
 Urban Renewal Special Levy

Adjustments

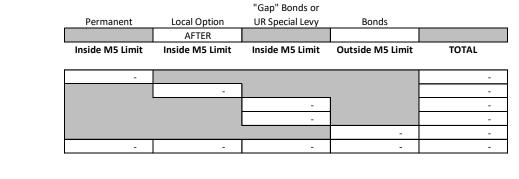
9 Bond Levy

3 Counties in which District lies

4 Levy Approved Before or After 10/6/01

10 TOTAL DOLLAR LEVY (add lines 5 thru 9)

341690000 City of Forest Grove - After (142)



11 Amount Raised in Other Counties	-	-	-	-	
12 NET DOLLAR LEVY FOR TAX RATE (line 10 minus line 11)	-	-	-	-	

Taxable Property Value (if an urban renewal plan is involved, report reduced rate levies separately)

- 13 Total Assessed Value
- 14 Add: Non-Profit Housing Value
- 15 Add: Fish and Wildlife Value
- 16 Subtract: Urban Renewal Increment (amt. used only)
- 17 VALUE TO COMPUTE THE TAX RATE

Tax Computations

- 18 Tax Rate (for dollar levies, line 12 divided by line 17)
- 19 Amount Tax Rate Will Raise (line 17 times line 18)
- 20 $\,$ Truncation Loss (for dollar levies only) (line 19 minus line 12) $\,$
- 21 Total Timber Offset Amount (county district only)
- 22 Timber Tax Rate (line 21 divided by line 17)
- 23 Billing Rate (line 18 minus line 22)
- 24 Calculated Tax for Extension for District (line 23 x line 17)
- 24a Gain from UR Division of Tax Rate Truncation
- 24b Gain or Loss from UR Division of Tax Across Counties
- 24c Net Tax for Extension (19+24a+24b)
- 25 Actual Tax Extended for District
- 26 District's Gain/Loss from Individual Extension (25 24c)
- 27 District's Compression Loss (enter as a negative number)
- 28 **DISTRICT TAXES IMPOSED** (line 24c+line 26+line 27)

Additional Taxes/Penalties

- 29 Farmland (ORS 308A.703)
- 30 Forestland (ORS 308A.703)
- 31 Small Tract Forestland (STF) (ORS 308A.703)
- 32 Open Space (ORS 308.770)
- 33
- 34 Historic Property (ORS 358.525)
- 35 Other_
- 36 Late Filing Fee County Only (ORS 308.302)
- 37 Roll Corrections (ORS 311.206), including omitted property/other roll corrections, but excluding roll corrections under ORS 311.208.
- 38 TOTAL ADDITIONAL TAXES/PENALTIES (lines 29 thru 37)
- 39 TOTAL TO BE RECEIVED (line 28 plus line 38)

40 Percentage Schedule (ORS 311.390)

-	1.6000	-	-	1.6000
-	2,966,871.25	-	-	2,966,871.25
-	-	-	-	-
-	-	-	-	-
-	-	-	-	-
-	2,966,871.25	-	-	2,966,871.25
-	2,966,871.17	-	-	2,966,871.17
-	(0.08)	-	-	(0.08)
-	-	-		-
-	2,966,871.17	-	-	2,966,871.17

				154.69
				-
				-
				-
				-
				-
				-
				2,065.98
				2,220.67
-	2,966,871.17	-	-	2,969,091.84

0.002360180416

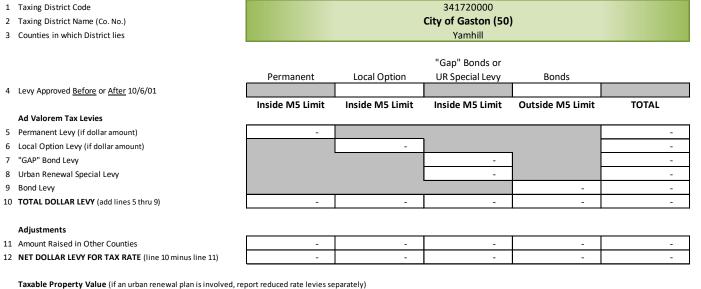
1,854,294,530

1,854,294,530

Tax Year 2020-21

NOTE: Where urban renewal increment value impacts the district, report any reduced rate levies on a separate table 4a. **County: Washington**

1 Taxing District Code



13 Total Assessed Value

Adjustments

9 Bond Levy

- Add: Non-Profit Housing Value 14
- Add: Fish and Wildlife Value 15
- Subtract: Urban Renewal Increment (amt. used only) 16
- 17 VALUE TO COMPUTE THE TAX RATE

Tax Computations

- 18 Tax Rate (for dollar levies, line 12 divided by line 17)
- 19 Amount Tax Rate Will Raise (line 17 times line 18)
- 20 Truncation Loss (for dollar levies only) (line 19 minus line 12)
- 21 Total Timber Offset Amount (county district only)
- 22 Timber Tax Rate (line 21 divided by line 17)
- 23 Billing Rate (line 18 minus line 22)
- 24 Calculated Tax for Extension for District (line 23 x line 17)
- 24a Gain from UR Division of Tax Rate Truncation
- 24b Gain or Loss from UR Division of Tax Across Counties
- 24c Net Tax for Extension (19+24a+24b)
- 25 Actual Tax Extended for District
- 26 District's Gain/Loss from Individual Extension (25 24c)
- 27 District's Compression Loss (enter as a negative number)
- 28 DISTRICT TAXES IMPOSED (line 24c+line 26+line 27)

Additional Taxes/Penalties

- 29 Farmland (ORS 308A.703)
- 30 Forestland (ORS 308A.703)
- 31 Small Tract Forestland (STF) (ORS 308A.703)
- 32 Open Space (ORS 308.770)
- 33
- 34 Historic Property (ORS 358.525)
- 35 Other_
- 36 Late Filing Fee County Only (ORS 308.302)
- 37 Roll Corrections (ORS 311.206), including omitted property/other roll corrections, but excluding roll corrections under ORS 311.208.
- 38 TOTAL ADDITIONAL TAXES/PENALTIES (lines 29 thru 37)
- 39 TOTAL TO BE RECEIVED (line 28 plus line 38)

40 Percentage Schedule (ORS 311.390)

6.6146	-	-	-	6.6146
250,504.17	-	-	-	250,504.17
-	-	-	-	-
-	-	-	-	-
-	-	-	-	-
250,504.17	-	-	-	250,504.17
250,504.11	-	-	-	250,504.11
(0.06)	-	-	-	(0.06)
(138.76)	-	-		(138.76)
250,365.35	-	-	-	250,365.35

				-
				-
				-
				-
				-
				-
				-
				-
				-
				-
250,365.35	-	-	-	250,365.35

0.000199019575

37,871,401

37,871,401

Tax Year 2020-21

NOTE: Where urban renewal increment value impacts the district, report any reduced rate levies on a separate table 4a. **County: Washington**

- 1 Taxing District Code
- 341940000 City of Hillsboro (51) 2 Taxing District Name (Co. No.) 3 Counties in which District lies "Gap" Bonds or Permanent Local Option UR Special Levy Bonds 4 Levy Approved Before or After 10/6/01 Inside M5 Limit Inside M5 Limit Inside M5 Limit **Outside M5 Limit** TOTAL Ad Valorem Tax Levies 5 Permanent Levy (if dollar amount) 6 Local Option Levy (if dollar amount) 8 Urban Renewal Special Levy 10 TOTAL DOLLAR LEVY (add lines 5 thru 9) 11 Amount Raised in Other Counties 12 NET DOLLAR LEVY FOR TAX RATE (line 10 minus line 11)

Taxable Property Value (if an urban renewal plan is involved, report reduced rate levies separately)

13 Total Assessed Value

7 "GAP" Bond Levy

Adjustments

9 Bond Levy

- Add: Non-Profit Housing Value 14
- Add: Fish and Wildlife Value 15
- Subtract: Urban Renewal Increment (amt. used only) 16
- 17 VALUE TO COMPUTE THE TAX RATE

Tax Computations

- 18 Tax Rate (for dollar levies, line 12 divided by line 17)
- 19 Amount Tax Rate Will Raise (line 17 times line 18)
- 20 Truncation Loss (for dollar levies only) (line 19 minus line 12)
- 21 Total Timber Offset Amount (county district only)
- 22 Timber Tax Rate (line 21 divided by line 17)
- 23 Billing Rate (line 18 minus line 22)
- 24 Calculated Tax for Extension for District (line 23 x line 17)
- 24a Gain from UR Division of Tax Rate Truncation
- 24b Gain or Loss from UR Division of Tax Across Counties
- 24c Net Tax for Extension (19+24a+24b)
- 25 Actual Tax Extended for District
- 26 District's Gain/Loss from Individual Extension (25 24c)
- 27 District's Compression Loss (enter as a negative number)
- 28 DISTRICT TAXES IMPOSED (line 24c+line 26+line 27)

Additional Taxes/Penalties

- 29 Farmland (ORS 308A.703)
- 30 Forestland (ORS 308A.703)
- 31 Small Tract Forestland (STF) (ORS 308A.703)
- 32 Open Space (ORS 308.770)
- 33
- 34 Historic Property (ORS 358.525)
- 35 Other_
- 36 Late Filing Fee County Only (ORS 308.302)
- 37 Roll Corrections (ORS 311.206), including omitted property/other roll corrections, but excluding roll corrections under ORS 311.208.
- 38 TOTAL ADDITIONAL TAXES/PENALTIES (lines 29 thru 37)
- 39 TOTAL TO BE RECEIVED (line 28 plus line 38)

40 Percentage Schedule (ORS 311.390)

3.6665	-	-	-	3.6665
50,207,769.07	-	-	-	50,207,769.07
-	-	-	-	-
745.91	-	-	-	745.91
-	-	-	-	-
50,208,514.98	-	-	-	50,208,514.98
50,208,517.01	-	-	-	50,208,517.01
2.03	-	-	-	2.03
-	-	-		-
50,208,517.01	-	-	-	50,208,517.01

				147,831.48
				13,892.75
				124.95
				-
				-
				-
				-
				151,411.31
				313,260.49
50,208,517.01	-	-	-	50,521,777.50

0.040160600035

14,177,589,366

483,939,000

13,693,650,366

Tax Year 2020-21

NOTE: Where urban renewal increment value impacts the district, report any reduced rate levies on a separate table 4a. **County: Washington**

- 1 Taxing District Code
- 2 Taxing District Name (Co. No.)

Ad Valorem Tax Levies 5 Permanent Levy (if dollar amount) 6 Local Option Levy (if dollar amount)

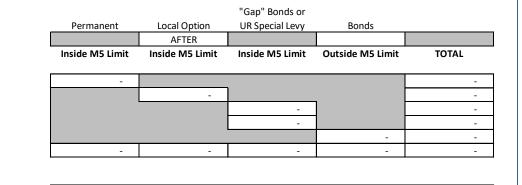
7 "GAP" Bond Levy 8 Urban Renewal Special Levy

9 Bond Levy

3 Counties in which District lies

4 Levy Approved Before or After 10/6/01

341940000



Adjustments

10 TOTAL DOLLAR LEVY (add lines 5 thru 9)

- 11 Amount Raised in Other Counties
- 12 NET DOLLAR LEVY FOR TAX RATE (line 10 minus line 11)

Taxable Property Value (if an urban renewal plan is involved, report reduced rate levies separately)

- 13 Total Assessed Value
- Add: Non-Profit Housing Value 14
- Add: Fish and Wildlife Value 15
- Subtract: Urban Renewal Increment (amt. used only) 16
- 17 VALUE TO COMPUTE THE TAX RATE

Tax Computations

- 18 Tax Rate (for dollar levies, line 12 divided by line 17)
- 19 Amount Tax Rate Will Raise (line 17 times line 18)
- 20 Truncation Loss (for dollar levies only) (line 19 minus line 12)
- 21 Total Timber Offset Amount (county district only)
- 22 Timber Tax Rate (line 21 divided by line 17)
- 23 Billing Rate (line 18 minus line 22)
- 24 Calculated Tax for Extension for District (line 23 x line 17)
- 24a Gain from UR Division of Tax Rate Truncation
- 24b Gain or Loss from UR Division of Tax Across Counties
- 24c Net Tax for Extension (19+24a+24b)
- 25 Actual Tax Extended for District
- 26 District's Gain/Loss from Individual Extension (25 24c)
- 27 District's Compression Loss (enter as a negative number)
- 28 DISTRICT TAXES IMPOSED (line 24c+line 26+line 27)

Additional Taxes/Penalties

- 29 Farmland (ORS 308A.703)
- 30 Forestland (ORS 308A.703)
- 31 Small Tract Forestland (STF) (ORS 308A.703)
- 32 Open Space (ORS 308.770)
- 33
- 34 Historic Property (ORS 358.525)
- 35 Other_
- 36 Late Filing Fee County Only (ORS 308.302)
- 37 Roll Corrections (ORS 311.206), including omitted property/other roll corrections, but excluding roll corrections under ORS 311.208.
- 38 TOTAL ADDITIONAL TAXES/PENALTIES (lines 29 thru 37)
- 39 TOTAL TO BE RECEIVED (line 28 plus line 38)

40 Percentage Schedule (ORS 311.390)

			-	
-	1.7200	-	-	1.7200
-	24,385,453.71	-	-	24,385,453.71
-	-	-	-	-
-	-	-	-	-
-	-	-	-	-
-	24,385,453.71	-	-	24,385,453.71
-	24,385,453.69	-	-	24,385,453.69
-	(0.02)	-	-	(0.02)
-	(345.83)	-		(345.83)
-	24,385,107.86	-	-	24,385,107.86

			71,799.33
			6,747.48
			60.69
			-
			-
			-
			-
			73,537.98
			152,145.48
- 24,385,107	7.86 -	-	24,537,253.34

0.019505070212

14,177,589,366

14,177,589,366

City of Hillsboro - After (101)

Tax Year 2020-21

NOTE: Where urban renewal increment value impacts the district, report any reduced rate levies on a separate table 4a. **County: Washington**

- 1 Taxing District Code
- 2 Taxing District Name (Co. No.)

Ad Valorem Tax Levies 5 Permanent Levy (if dollar amount) 6 Local Option Levy (if dollar amount)

7 "GAP" Bond Levy 8 Urban Renewal Special Levy

Adjustments

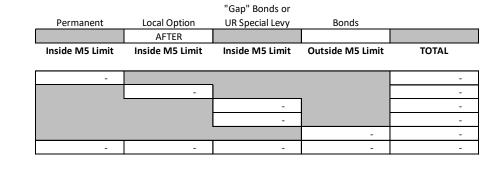
9 Bond Levy

3 Counties in which District lies

4 Levy Approved Before or After 10/6/01

10 TOTAL DOLLAR LEVY (add lines 5 thru 9)

342120000 City of King City (52)



11 Amount Raised in Other Counties	-	-	-	-	-
12 NET DOLLAR LEVY FOR TAX RATE (line 10 minus line 11)	-	-	-	-	-

Taxable Property Value (if an urban renewal plan is involved, report reduced rate levies separately)

- 13 Total Assessed Value
- Add: Non-Profit Housing Value 14

- Add: Fish and Wildlife Value 15
- Subtract: Urban Renewal Increment (amt. used only) 16
- 17 VALUE TO COMPUTE THE TAX RATE

Tax Computations

- 18 Tax Rate (for dollar levies, line 12 divided by line 17)
- 19 Amount Tax Rate Will Raise (line 17 times line 18)
- 20 Truncation Loss (for dollar levies only) (line 19 minus line 12)
- 21 Total Timber Offset Amount (county district only)
- 22 Timber Tax Rate (line 21 divided by line 17)
- 23 Billing Rate (line 18 minus line 22)
- 24 Calculated Tax for Extension for District (line 23 x line 17)
- 24a Gain from UR Division of Tax Rate Truncation
- 24b Gain or Loss from UR Division of Tax Across Counties
- 24c Net Tax for Extension (19+24a+24b)
- 25 Actual Tax Extended for District
- 26 District's Gain/Loss from Individual Extension (25 24c)
- 27 District's Compression Loss (enter as a negative number)
- 28 DISTRICT TAXES IMPOSED (line 24c+line 26+line 27)

Additional Taxes/Penalties

- 29 Farmland (ORS 308A.703)
- 30 Forestland (ORS 308A.703)
- 31 Small Tract Forestland (STF) (ORS 308A.703)
- 32 Open Space (ORS 308.770)
- 33
- 34 Historic Property (ORS 358.525)
- 35 Other_
- 36 Late Filing Fee County Only (ORS 308.302)
- 37 Roll Corrections (ORS 311.206), including omitted property/other roll corrections, but excluding roll corrections under ORS 311.208.
- 38 TOTAL ADDITIONAL TAXES/PENALTIES (lines 29 thru 37)
- 39 TOTAL TO BE RECEIVED (line 28 plus line 38)

40 Percentage Schedule (ORS 311.390)

1.5261	0.6300	-	-	2.1561
762,712.07	314,860.50	-	-	1,077,572.57
-	-	-	-	-
-	-	-	-	-
-	-	-	-	-
762,712.07	314,860.50	-	-	1,077,572.57
762,712.01	314,860.61	-	-	1,077,572.62
(0.06)	0.11	-	-	0.05
-	-	-		-
762,712.01	314,860.61	-	-	1,077,572.62

				-
				-
				-
				-
				-
				-
				-
				-
				-
				-
762,712.01	314,860.61	-	-	1,077,572.62

0.000856580372

499,778,569

499,778,569

Tax Year 2020-21

NOTE: Where urban renewal increment value impacts the district, report any reduced rate levies on a separate table 4a. **County: Washington**

1 Taxing District Code 2 Taxing District Name (Co. No.) 3 Counties in which District lies 4 Levy Approved Before or After 10/6/01 Ad Valorem Tax Levies 5 Permanent Levy (if dollar amount) 6 Local Option Levy (if dollar amount) 7 "GAP" Bond Levy 8 Urban Renewal Special Levy 9 Bond Levy 10 TOTAL DOLLAR LEVY (add lines 5 thru 9) Adjustments 11 Amount Raised in Other Counties 12 NET DOLLAR LEVY FOR TAX RATE (line 10 minus line 11) Taxable Property Value (if an urban renewal plan is involved, report reduced rate levies separately) 13 Total Assessed Value Add: Non-Profit Housing Value 14 Add: Fish and Wildlife Value 15 Subtract: Urban Renewal Increment (amt. used only) 16 17 VALUE TO COMPUTE THE TAX RATE **Tax Computations** 18 Tax Rate (for dollar levies, line 12 divided by line 17) 1.5261 0.6300 19 Amount Tax Rate Will Raise (line 17 times line 18) 102,832.98 42,451.20 20 Truncation Loss (for dollar levies only) (line 19 minus line 12) 21 Total Timber Offset Amount (county district only) 22 Timber Tax Rate (line 21 divided by line 17) 23 Billing Rate (line 18 minus line 22) 24 Calculated Tax for Extension for District (line 23 x line 17) 24a Gain from UR Division of Tax Rate Truncation --24b Gain or Loss from UR Division of Tax Across Counties --102,832.98 42,451.20 24c Net Tax for Extension (19 + 24a + 24b) 25 Actual Tax Extended for District 102,826.35 42,451.20 26 District's Gain/Loss from Individual Extension (25 - 24c) 0.00 (6.63)27 District's Compression Loss (enter as a negative number) --102,826.35 42,451.20 28 DISTRICT TAXES IMPOSED (line 24c+line 26+line 27) Additional Taxes/Penalties 29 Farmland (ORS 308A.703)

- 30 Forestland (ORS 308A.703)
- 31 Small Tract Forestland (STF) (ORS 308A.703)
- 32 Open Space (ORS 308.770)
- 33
- 34 Historic Property (ORS 358.525)
- 35 Other_
- 36 Late Filing Fee County Only (ORS 308.302)
- 37 Roll Corrections (ORS 311.206), including omitted property/other roll corrections, but excluding roll corrections under ORS 311.208.
- 38 TOTAL ADDITIONAL TAXES/PENALTIES (lines 29 thru 37)
- 39 TOTAL TO BE RECEIVED (line 28 plus line 38)

40 Percentage Schedule (ORS 311.390)

City of King City - Phase-In 2017 (152)						
		"Gap" Bonds or				
Permanent	Local Option	UR Special Levy	Bonds			
	AFTER					
Inside M5 Limit	Inside M5 Limit	Inside M5 Limit	Outside M5 Limit	TOTAL		
-						
	-					
		-				
		-				
			-			
-	-	-	-			
-	-	-	-			
	_	-	_			

-

-

-

-

_

342120000

Page 61

42,451.20

102,826.35

0.000115667783

67,382,856

67,382,856

145,284.18

2.1561

-

(6.63)

231.78

231.78

145,509.33

145,284.18

145,277.55

145,277.55

Tax Year 2020-21

NOTE: Where urban renewal increment value impacts the district, report any reduced rate levies on a separate table 4a. **County: Washington**

- 1 Taxing District Code
- 2 Taxing District Name (Co. No.) 3 Counties in which District lies

Ad Valorem Tax Levies 5 Permanent Levy (if dollar amount) 6 Local Option Levy (if dollar amount)

7 "GAP" Bond Levy 8 Urban Renewal Special Levy

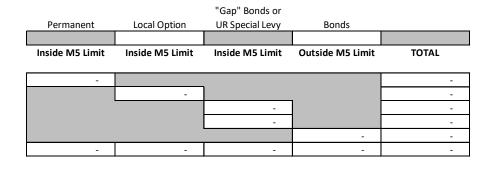
Adjustments 11 Amount Raised i

9 Bond Levy

4 Levy Approved Before or After 10/6/01

10 TOTAL DOLLAR LEVY (add lines 5 thru 9)

342161000 City of Lake Oswego - Operating (53) Multnomah-Clackamas



11 Amount Raised in Other Counties	-	-	-	-	-
12 NET DOLLAR LEVY FOR TAX RATE (line 10 minus line 11)	-	-	-	-	-

Taxable Property Value (if an urban renewal plan is involved, report reduced rate levies separately)

- 13 Total Assessed Value
- Add: Non-Profit Housing Value 14
- Add: Fish and Wildlife Value 15
- Subtract: Urban Renewal Increment (amt. used only) 16
- 17 VALUE TO COMPUTE THE TAX RATE

Tax Computations

- 18 Tax Rate (for dollar levies, line 12 divided by line 17)
- 19 Amount Tax Rate Will Raise (line 17 times line 18)
- 20 Truncation Loss (for dollar levies only) (line 19 minus line 12)
- 21 Total Timber Offset Amount (county district only)
- 22 Timber Tax Rate (line 21 divided by line 17)
- 23 Billing Rate (line 18 minus line 22)
- 24 Calculated Tax for Extension for District (line 23 x line 17)
- 24a Gain from UR Division of Tax Rate Truncation
- 24b Gain or Loss from UR Division of Tax Across Counties
- 24c Net Tax for Extension (19+24a+24b)
- 25 Actual Tax Extended for District
- 26 District's Gain/Loss from Individual Extension (25 24c)
- 27 District's Compression Loss (enter as a negative number)
- 28 DISTRICT TAXES IMPOSED (line 24c+line 26+line 27)

Additional Taxes/Penalties

- 29 Farmland (ORS 308A.703)
- 30 Forestland (ORS 308A.703)
- 31 Small Tract Forestland (STF) (ORS 308A.703)
- 32 Open Space (ORS 308.770)
- 33
- 34 Historic Property (ORS 358.525)
- 35 Other_
- 36 Late Filing Fee County Only (ORS 308.302)
- 37 Roll Corrections (ORS 311.206), including omitted property/other roll corrections, but excluding roll corrections under ORS 311.208.
- 38 TOTAL ADDITIONAL TAXES/PENALTIES (lines 29 thru 37)
- 39 TOTAL TO BE RECEIVED (line 28 plus line 38)
- 40 Percentage Schedule (ORS 311.390)

4.9703	-	-	-	4.9703
62,887.92	-	-	-	62,887.92
-	-	-	-	-
-	-	-	-	-
(3,879.33)	-	-	-	(3,879.33)
59,008.59	-	-	-	59,008.59
59,008.58	-	-	-	59,008.58
(0.01)	-	-	-	(0.01)
-	-	-		-
59,008.58	-	-	-	59,008.58

				-
				-
				-
				-
				-
				-
				-
				-
				-
				-
59,008.58	-	-	-	59,008.58

0.000046906900

12,652,741

12,652,741

Tax Year 2020-21

NOTE: Where urban renewal increment value impacts the district, report any reduced rate levies on a separate table 4a. **County: Washington**

Permanent

Inside M5 Limit

Local Option

Inside M5 Limit

1 Taxing District Code

2 Taxing District Name (Co. No.)

- 3 Counties in which District lies
- 4 Levy Approved <u>Before</u> or <u>After</u> 10/6/01

Ad Valorem Tax Levies

- 5 Permanent Levy (if dollar amount)
- 6 Local Option Levy (if dollar amount)
- 7 "GAP" Bond Levy
- 8 Urban Renewal Special Levy
- 9 Bond Levy
- 10 TOTAL DOLLAR LEVY (add lines 5 thru 9)

Adjustments

11	Amount Raised i	n Other Counties

12 NET DOLLAR LEVY FOR TAX RATE (line 10 minus line 11)

Taxable Property Value (if an urban renewal plan is involved, report reduced rate levies separately)

- 13 Total Assessed Value
- 14 Add: Non-Profit Housing Value
- 15 Add: Fish and Wildlife Value
- 16 Subtract: Urban Renewal Increment (amt. used only)
- 17 VALUE TO COMPUTE THE TAX RATE

Tax Computations

- 18 Tax Rate (for dollar levies, line 12 divided by line 17)
- 19 Amount Tax Rate Will Raise (line 17 times line 18)
- 20 $\,$ Truncation Loss (for dollar levies only) (line 19 minus line 12) $\,$
- 21 Total Timber Offset Amount (county district only)
- 22 Timber Tax Rate (line 21 divided by line 17)
- 23 Billing Rate (line 18 minus line 22)
- 24 Calculated Tax for Extension for District (line 23 x line 17)
- 24a Gain from UR Division of Tax Rate Truncation
- 24b Gain or Loss from UR Division of Tax Across Counties
- 24c Net Tax for Extension (19 + 24a + 24b)
- 25 Actual Tax Extended for District
- 26 District's Gain/Loss from Individual Extension (25 24c)
- 27 District's Compression Loss (enter as a negative number)
- 28 **DISTRICT TAXES IMPOSED** (line 24c+line 26+line 27)

Additional Taxes/Penalties

- 29 Farmland (ORS 308A.703)
- 30 Forestland (ORS 308A.703)
- 31 Small Tract Forestland (STF) (ORS 308A.703)
- 32 Open Space (ORS 308.770)
- 33
- 34 Historic Property (ORS 358.525)
- 35 Other
- 36 Late Filing Fee County Only (ORS 308.302)
- 37 Roll Corrections (ORS 311.206), including omitted property/other roll corrections, but excluding roll corrections under ORS 311.208.
- 38 TOTAL ADDITIONAL TAXES/PENALTIES (lines 29 thru 37)
- 39 TOTAL TO BE RECEIVED (line 28 plus line 38)

40 Percentage Schedule (ORS 311.390)

12)002)/ 11				
-				
-				
-				
12,652,741				
0.2392	0.2392	-	-	-
3,026.54	3,026.54	-	-	-
1.21	1.21	-	-	-
-	-	-	-	-
(126.53)	(126.53)	-	-	-
2,900.01	2,900.01	-	-	-

342161000

City of Lake Oswego - After (134)

Multnomah-Clackamas

UR Special Levy

Inside M5 Limit

Bonds

AFTER

Outside M5 Limit

1,936,170.00

1,936,170.00

1,933,142.25

3,027.75

2,900.03

2,900.03

0.02

TOTAL

1,936,170.00

1,936,170.00

1,933,142.25

3,027.75

12,652,741

2,900.03

2,900.03

0.02

				-
				-
				-
				-
				-
				-
				-
				-
				-
				-
-	-	-	2,900.03	2,900.03

Tax Year 2020-21

NOTE: Where urban renewal increment value impacts the district, report any reduced rate levies on a separate table 4a. **County: Washington**

- 1 Taxing District Code
- 342550000 City of North Plains (54) 2 Taxing District Name (Co. No.) 3 Counties in which District lies "Gap" Bonds or Permanent Local Option UR Special Levy Bonds 4 Levy Approved Before or After 10/6/01 Inside M5 Limit Inside M5 Limit Inside M5 Limit **Outside M5 Limit** TOTAL Ad Valorem Tax Levies 5 Permanent Levy (if dollar amount) 6 Local Option Levy (if dollar amount) 7 "GAP" Bond Levy 8 Urban Renewal Special Levy 10 TOTAL DOLLAR LEVY (add lines 5 thru 9) 11 Amount Raised in Other Counties 12 NET DOLLAR LEVY FOR TAX RATE (line 10 minus line 11)

Taxable Property Value (if an urban renewal plan is involved, report reduced rate levies separately)

13 Total Assessed Value

Adjustments

9 Bond Levy

- Add: Non-Profit Housing Value 14
- Add: Fish and Wildlife Value 15
- Subtract: Urban Renewal Increment (amt. used only) 16
- 17 VALUE TO COMPUTE THE TAX RATE

Tax Computations

- 18 Tax Rate (for dollar levies, line 12 divided by line 17)
- 19 Amount Tax Rate Will Raise (line 17 times line 18)
- 20 Truncation Loss (for dollar levies only) (line 19 minus line 12)
- 21 Total Timber Offset Amount (county district only)
- 22 Timber Tax Rate (line 21 divided by line 17)
- 23 Billing Rate (line 18 minus line 22)
- 24 Calculated Tax for Extension for District (line 23 x line 17)
- 24a Gain from UR Division of Tax Rate Truncation
- 24b Gain or Loss from UR Division of Tax Across Counties
- 24c Net Tax for Extension (19+24a+24b)
- 25 Actual Tax Extended for District
- 26 District's Gain/Loss from Individual Extension (25 24c)
- 27 District's Compression Loss (enter as a negative number)
- 28 DISTRICT TAXES IMPOSED (line 24c+line 26+line 27)

Additional Taxes/Penalties

- 29 Farmland (ORS 308A.703)
- 30 Forestland (ORS 308A.703)
- 31 Small Tract Forestland (STF) (ORS 308A.703)
- 32 Open Space (ORS 308.770)
- 33
- 34 Historic Property (ORS 358.525)
- 35 Other_
- 36 Late Filing Fee County Only (ORS 308.302)
- 37 Roll Corrections (ORS 311.206), including omitted property/other roll corrections, but excluding roll corrections under ORS 311.208.
- 38 TOTAL ADDITIONAL TAXES/PENALTIES (lines 29 thru 37)
- 39 TOTAL TO BE RECEIVED (line 28 plus line 38)

40 Percentage Schedule (ORS 311.390)

2.1712	-	-	-	2.1712
667,019.44	-	-	-	667,019.44
-	-	-	-	-
	[1	1	
21.57	-	-	-	21.57
-	-	-	-	-
667,041.01	-	-	-	667,041.01
667,041.00	-	-	-	667,041.00
(0.01)	-	-	-	(0.01)
-	-	-		-
667,041.00	-	-	-	667,041.00

				22,025.20
				-
				-
				-
				-
				-
				-
				142.70
				22,167.90
667,041.00	-	-	-	689,208.90

0.000547863602

368,999,840

61,787,497

307,212,343

Tax Year 2020-21

NOTE: Where urban renewal increment value impacts the district, report any reduced rate levies on a separate table 4a. **County: Washington**

- 1 Taxing District Code
- 342680000 City of Portland (55) 2 Taxing District Name (Co. No.) 3 Counties in which District lies Multnomah-Clackamas "Gap" Bonds or Permanent Local Option **UR Special Levy** Bonds 4 Levy Approved Before or After 10/6/01 Inside M5 Limit Inside M5 Limit Inside M5 Limit **Outside M5 Limit** TOTAL Ad Valorem Tax Levies 5 Permanent Levy (if dollar amount) 6 Local Option Levy (if dollar amount) 7 "GAP" Bond Levy 182,346,015.00 182,346,015.00 8 Urban Renewal Special Levy 3,151,151.00 3,151,151.00
- 10 TOTAL DOLLAR LEVY (add lines 5 thru 9)

Adjustments

9 Bond Levy

- 11 Amount Raised in Other Counties
- 12 NET DOLLAR LEVY FOR TAX RATE (line 10 minus line 11)

Taxable Property Value (if an urban renewal plan is involved, report reduced rate levies separately)

- 13 Total Assessed Value
- Add: Non-Profit Housing Value 14
- Add: Fish and Wildlife Value 15
- Subtract: Urban Renewal Increment (amt. used only) 16
- 17 VALUE TO COMPUTE THE TAX RATE

Tax Computations

- 18 Tax Rate (for dollar levies, line 12 divided by line 17)
- 19 Amount Tax Rate Will Raise (line 17 times line 18)
- 20 Truncation Loss (for dollar levies only) (line 19 minus line 12)
- 21 Total Timber Offset Amount (county district only)
- 22 Timber Tax Rate (line 21 divided by line 17)
- 23 Billing Rate (line 18 minus line 22)
- 24 Calculated Tax for Extension for District (line 23 x line 17)
- 24a Gain from UR Division of Tax Rate Truncation
- 24b Gain or Loss from UR Division of Tax Across Counties
- 24c Net Tax for Extension (19+24a+24b)
- 25 Actual Tax Extended for District
- 26 District's Gain/Loss from Individual Extension (25 24c)
- 27 District's Compression Loss (enter as a negative number)
- 28 DISTRICT TAXES IMPOSED (line 24c+line 26+line 27)

Additional Taxes/Penalties

- 29 Farmland (ORS 308A.703)
- 30 Forestland (ORS 308A.703)
- 31 Small Tract Forestland (STF) (ORS 308A.703)
- 32 Open Space (ORS 308.770)
- 33
- 34 Historic Property (ORS 358.525)
- 35 Other_
- 36 Late Filing Fee County Only (ORS 308.302)
- 37 Roll Corrections (ORS 311.206), including omitted property/other roll corrections, but excluding roll corrections under ORS 311.208.
- 38 TOTAL ADDITIONAL TAXES/PENALTIES (lines 29 thru 37)
- 39 TOTAL TO BE RECEIVED (line 28 plus line 38)

40 Percentage Schedule (ORS 311.390)

4.5770	-	2.7580	0.0476	7.3826
788,336.89	-	475,034.55	8,198.57	1,271,570.00
-	-	0.27	10.59	10.86
-	-	-	-	-
(86,928.94)	-	(52,326.14)	(826.73)	(140,081.81)
701,407.95	-	422,708.41	7,371.84	1,131,488.19
701,408.04	-	422,708.28	7,371.80	1,131,488.12
0.09	-	(0.13)	(0.04)	(0.07)
(3,664.07)	-	(2,207.98)		(5,872.05)
697,743.97	-	420,500.30	7,371.80	1,125,616.07

182,346,015.00

181,870,980.18

475,034.82

				-
				-
				-
				-
				-
				-
				-
				-
				-
				-
697,743.97	-	420,500.30	7,371.80	1,125,616.07

0.000894770908

185,497,166.00

185,013,922.03

483,243.97

172,238,778

172,238,778

3,151,151.00

3,142,941.85

8,209.15

Tax Year 2020-21

NOTE: Where urban renewal increment value impacts the district, report any reduced rate levies on a separate table 4a. **County: Washington**

1 Taxing District Code

2 Taxing District Name (Co. No.) 3 Counties in which District lies

City of Portland - After (81) Multnomah-Clackamas

Permanent

Inside M5 Limit

Local Option

Inside M5 Limit

4 Levy Approved Before or After 10/6/01

Ad Valorem Tax Levies

- 5 Permanent Levy (if dollar amount)
- 6 Local Option Levy (if dollar amount)
- 7 "GAP" Bond Levy
- 8 Urban Renewal Special Levy
- 9 Bond Levy
- 10 TOTAL DOLLAR LEVY (add lines 5 thru 9)

Adjustments

11	Amount Raised	in Other Counties	

12 NET DOLLAR LEVY FOR TAX RATE (line 10 minus line 11)

Taxable Property Value (if an urban renewal plan is involved, report reduced rate levies separately)

- 13 Total Assessed Value
- Add: Non-Profit Housing Value 14
- Add: Fish and Wildlife Value 15
- Subtract: Urban Renewal Increment (amt. used only) 16
- 17 VALUE TO COMPUTE THE TAX RATE

Tax Computations

- 18 Tax Rate (for dollar levies, line 12 divided by line 17)
- 19 Amount Tax Rate Will Raise (line 17 times line 18)
- 20 Truncation Loss (for dollar levies only) (line 19 minus line 12)
- 21 Total Timber Offset Amount (county district only)
- 22 Timber Tax Rate (line 21 divided by line 17)
- 23 Billing Rate (line 18 minus line 22)
- 24 Calculated Tax for Extension for District (line 23 x line 17)
- 24a Gain from UR Division of Tax Rate Truncation
- 24b Gain or Loss from UR Division of Tax Across Counties
- 24c Net Tax for Extension (19+24a+24b)
- 25 Actual Tax Extended for District
- 26 District's Gain/Loss from Individual Extension (25 24c)
- 27 District's Compression Loss (enter as a negative number)
- 28 DISTRICT TAXES IMPOSED (line 24c+line 26+line 27)

Additional Taxes/Penalties

- 29 Farmland (ORS 308A.703)
- 30 Forestland (ORS 308A.703)
- 31 Small Tract Forestland (STF) (ORS 308A.703)
- 32 Open Space (ORS 308.770)
- 33
- 34 Historic Property (ORS 358.525)
- 35 Other
- 36 Late Filing Fee County Only (ORS 308.302)
- 37 Roll Corrections (ORS 311.206), including omitted property/other roll corrections, but excluding roll corrections under ORS 311.208.
- 38 TOTAL ADDITIONAL TAXES/PENALTIES (lines 29 thru 37)
- 39 TOTAL TO BE RECEIVED (line 28 plus line 38)

40 Percentage Schedule (ORS 311.390)

				-
				172,238,778
-	-	-	0.3794	0.3794
-	-	-	65,347.39	65,347.39
-	-	-	6.30	6.30
-	-	-	-	-
-	-	-	(6,596.76)	(6,596.76)
-	-	-	58,750.63	58,750.63
-	-	-	58,750.62	58,750.62

342680000

"Gap" Bonds or

UR Special Levy

Inside M5 Limit

Bonds

AFTER

Outside M5 Limit

25,314,528.00

25,314,528.00

25,249,174.31

65,353.69

(0.01)

58,750.62

TOTAL

25,314,528.00

25,314,528.00

25,249,174.31 65,353.69

172,238,778

(0.01)

58,750.62

				-
				-
				-
				-
				-
				-
				-
				-
				-
				-
-	-	-	58,750.62	58,750.62

Tax Year 2020-21

NOTE: Where urban renewal increment value impacts the district, report any reduced rate levies on a separate table 4a. **County: Washington**

- 1 Taxing District Code
- 2 Taxing District Name (Co. No.)

Ad Valorem Tax Levies5Permanent Levy (if dollar amount)6Local Option Levy (if dollar amount)

7 "GAP" Bond Levy8 Urban Renewal Special Levy

Adjustments

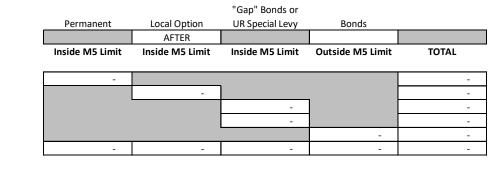
9 Bond Levy

3 Counties in which District lies

4 Levy Approved Before or After 10/6/01

10 TOTAL DOLLAR LEVY (add lines 5 thru 9)

342680000 City of Portland - After 1/1/2013 (139) Multnomah-Clackamas



11 Amount Raised in Other Counties	-	-	-	-	-
12 NET DOLLAR LEVY FOR TAX RATE (line 10 minus line 11)	-	-	-	-	-

Taxable Property Value (if an urban renewal plan is involved, report reduced rate levies separately)

- 13 Total Assessed Value
- 14 Add: Non-Profit Housing Value
- 15 Add: Fish and Wildlife Value
- 16 Subtract: Urban Renewal Increment (amt. used only)
- 17 VALUE TO COMPUTE THE TAX RATE

Tax Computations

- 18 Tax Rate (for dollar levies, line 12 divided by line 17)
- 19 Amount Tax Rate Will Raise (line 17 times line 18)
- 20 $\,$ Truncation Loss (for dollar levies only) (line 19 minus line 12) $\,$
- 21 Total Timber Offset Amount (county district only)
- 22 Timber Tax Rate (line 21 divided by line 17)
- 23 Billing Rate (line 18 minus line 22)
- 24 Calculated Tax for Extension for District (line 23 x line 17)
- 24a Gain from UR Division of Tax Rate Truncation
- 24b Gain or Loss from UR Division of Tax Across Counties
- 24c Net Tax for Extension (19+24a+24b)
- 25 Actual Tax Extended for District
- 26 District's Gain/Loss from Individual Extension (25 24c)
- 27 District's Compression Loss (enter as a negative number)
- 28 **DISTRICT TAXES IMPOSED** (line 24c+line 26+line 27)

Additional Taxes/Penalties

- 29 Farmland (ORS 308A.703)
- 30 Forestland (ORS 308A.703)
- 31 Small Tract Forestland (STF) (ORS 308A.703)
- 32 Open Space (ORS 308.770)
- 33
- 34 Historic Property (ORS 358.525)
- 35 Other _____
- 36 Late Filing Fee County Only (ORS 308.302)
- 37 Roll Corrections (ORS 311.206), including omitted property/other roll corrections, but excluding roll corrections under ORS 311.208.
- 38 TOTAL ADDITIONAL TAXES/PENALTIES (lines 29 thru 37)
- 39 TOTAL TO BE RECEIVED (line 28 plus line 38)

40 Percentage Schedule (ORS 311.390)

-	0.4026	-	-	0.4026
-	69,343.33	-	-	69,343.33
-	-	-	-	-
-	-	-	-	-
-	-	-	-	-
-	69,343.33	-	-	69,343.33
-	69,343.31	-	-	69,343.31
-	(0.02)	-	-	(0.02)
-	(6,537.05)	-		(6,537.05)
-	62,806.26	-	-	62,806.26

				-
				-
				-
				-
				-
				-
				-
				-
				-
				-
-	62,806.26	-	-	62,806.26
				·

0.000049925739

172,238,778

172,238,778

Tax Year 2020-21

NOTE: Where urban renewal increment value impacts the district, report any reduced rate levies on a separate table 4a. **County: Washington**

- 1 Taxing District Code
- 342780000 City of Rivergrove (64) 2 Taxing District Name (Co. No.) 3 Counties in which District lies Clackamas "Gap" Bonds or Permanent Local Option **UR Special Levy** Bonds 4 Levy Approved Before or After 10/6/01 Inside M5 Limit Inside M5 Limit Inside M5 Limit **Outside M5 Limit** TOTAL Ad Valorem Tax Levies 5 Permanent Levy (if dollar amount) 6 Local Option Levy (if dollar amount) 7 "GAP" Bond Levy 8 Urban Renewal Special Levy 9 Bond Levy 10 TOTAL DOLLAR LEVY (add lines 5 thru 9) Adjustments 11 Amount Raised in Other Counties 12 NET DOLLAR LEVY FOR TAX RATE (line 10 minus line 11)

Taxable Property Value (if an urban renewal plan is involved, report reduced rate levies separately)

- 13 Total Assessed Value
- Add: Non-Profit Housing Value 14
- Add: Fish and Wildlife Value 15
- Subtract: Urban Renewal Increment (amt. used only) 16
- 17 VALUE TO COMPUTE THE TAX RATE

Tax Computations

- 18 Tax Rate (for dollar levies, line 12 divided by line 17)
- 19 Amount Tax Rate Will Raise (line 17 times line 18)
- 20 Truncation Loss (for dollar levies only) (line 19 minus line 12)
- 21 Total Timber Offset Amount (county district only)
- 22 Timber Tax Rate (line 21 divided by line 17)
- 23 Billing Rate (line 18 minus line 22)
- 24 Calculated Tax for Extension for District (line 23 x line 17)
- 24a Gain from UR Division of Tax Rate Truncation
- 24b Gain or Loss from UR Division of Tax Across Counties
- 24c Net Tax for Extension (19+24a+24b)
- 25 Actual Tax Extended for District
- 26 District's Gain/Loss from Individual Extension (25 24c)
- 27 District's Compression Loss (enter as a negative number)
- 28 DISTRICT TAXES IMPOSED (line 24c+line 26+line 27)

Additional Taxes/Penalties

- 29 Farmland (ORS 308A.703)
- 30 Forestland (ORS 308A.703)
- 31 Small Tract Forestland (STF) (ORS 308A.703)
- 32 Open Space (ORS 308.770)
- 33
- 34 Historic Property (ORS 358.525)
- 35 Other_
- 36 Late Filing Fee County Only (ORS 308.302)
- 37 Roll Corrections (ORS 311.206), including omitted property/other roll corrections, but excluding roll corrections under ORS 311.208.
- 38 TOTAL ADDITIONAL TAXES/PENALTIES (lines 29 thru 37)
- 39 TOTAL TO BE RECEIVED (line 28 plus line 38)

40 Percentage Schedule (ORS 311.390)

-	-	-	-	-
-	-	-	-	-
-	-	-	-	-
		-	•	
-	-	-	-	-
-	-	-	-	-
-	-	-	-	-
-	-	-	-	-
-	-	-	-	-
-	-	-		-
-	-	-	-	-

6,681,760

6,681,760



Tax Year 2020-21

NOTE: Where urban renewal increment value impacts the district, report any reduced rate levies on a separate table 4a. **County: Washington**

- 1 Taxing District Code
- 342950000 City of Sherwood (56) 2 Taxing District Name (Co. No.) 3 Counties in which District lies "Gap" Bonds or Permanent Local Option UR Special Levy Bonds 4 Levy Approved Before or After 10/6/01 Inside M5 Limit Inside M5 Limit Inside M5 Limit **Outside M5 Limit** TOTAL Ad Valorem Tax Levies 5 Permanent Levy (if dollar amount) 6 Local Option Levy (if dollar amount) 7 "GAP" Bond Levy 8 Urban Renewal Special Levy 283,815.00 283,815.00 283,815.00 10 TOTAL DOLLAR LEVY (add lines 5 thru 9) 283,815.00 Adjustments

11 Amount Raised in Other Counties	-	-	-	-	-
12 NET DOLLAR LEVY FOR TAX RATE (line 10 minus line 11)	-	-	-	283,815.00	283,815.00

Taxable Property Value (if an urban renewal plan is involved, report reduced rate levies separately)

13 Total Assessed Value

9 Bond Levy

- Add: Non-Profit Housing Value 14
- Add: Fish and Wildlife Value 15
- Subtract: Urban Renewal Increment (amt. used only) 16
- 17 VALUE TO COMPUTE THE TAX RATE

Tax Computations

- 18 Tax Rate (for dollar levies, line 12 divided by line 17)
- 19 Amount Tax Rate Will Raise (line 17 times line 18)
- 20 Truncation Loss (for dollar levies only) (line 19 minus line 12)
- 21 Total Timber Offset Amount (county district only)
- 22 Timber Tax Rate (line 21 divided by line 17)
- 23 Billing Rate (line 18 minus line 22)
- 24 Calculated Tax for Extension for District (line 23 x line 17)
- 24a Gain from UR Division of Tax Rate Truncation
- 24b Gain or Loss from UR Division of Tax Across Counties
- 24c Net Tax for Extension (19+24a+24b)
- 25 Actual Tax Extended for District
- 26 District's Gain/Loss from Individual Extension (25 24c)
- 27 District's Compression Loss (enter as a negative number)
- 28 DISTRICT TAXES IMPOSED (line 24c+line 26+line 27)

Additional Taxes/Penalties

- 29 Farmland (ORS 308A.703)
- 30 Forestland (ORS 308A.703)
- 31 Small Tract Forestland (STF) (ORS 308A.703)
- 32 Open Space (ORS 308.770)
- 33
- 34 Historic Property (ORS 358.525)
- 35 Other_
- 36 Late Filing Fee County Only (ORS 308.302)
- 37 Roll Corrections (ORS 311.206), including omitted property/other roll corrections, but excluding roll corrections under ORS 311.208.
- 38 TOTAL ADDITIONAL TAXES/PENALTIES (lines 29 thru 37)
- 39 TOTAL TO BE RECEIVED (line 28 plus line 38)

40 Percentage Schedule (ORS 311.390)

				2,049,998,842
3.2975	-	-	0.1384	3.4359
6,759,871.18	-	-	283,719.84	7,043,591.02
-	-	-	95.16	95.16
102.33	-	-	180.43	282.76
-	-	-	-	-
6,759,973.51	-	-	283,900.27	7,043,873.78
6,759,973.06	-	-	283,900.41	7,043,873.47

				6,164.44
				-
				-
				-
				-
				-
				-
				2,375.56
				8,540.00
6,759,973.06	-	-	283,900.41	7,052,413.47

0.005606080599

0.14

283,900.41

2,216,239,431

166,240,589

(0.31)

7,043,873.47

(0.45)

6,759,973.06

Tax Year 2020-21

NOTE: Where urban renewal increment value impacts the district, report any reduced rate levies on a separate table 4a. **County: Washington**

- 1 Taxing District Code
- 343120000 City of Tigard (57) 2 Taxing District Name (Co. No.) 3 Counties in which District lies "Gap" Bonds or Permanent Local Option UR Special Levy Bonds 4 Levy Approved Before or After 10/6/01 Inside M5 Limit Inside M5 Limit Inside M5 Limit **Outside M5 Limit** TOTAL Ad Valorem Tax Levies 5 Permanent Levy (if dollar amount) 6 Local Option Levy (if dollar amount) 8 Urban Renewal Special Levy 10 TOTAL DOLLAR LEVY (add lines 5 thru 9) 11 Amount Raised in Other Counties 12 NET DOLLAR LEVY FOR TAX RATE (line 10 minus line 11)

Taxable Property Value (if an urban renewal plan is involved, report reduced rate levies separately)

13 Total Assessed Value

7 "GAP" Bond Levy

Adjustments

9 Bond Levy

- Add: Non-Profit Housing Value 14
- Add: Fish and Wildlife Value 15
- Subtract: Urban Renewal Increment (amt. used only) 16
- 17 VALUE TO COMPUTE THE TAX RATE

Tax Computations

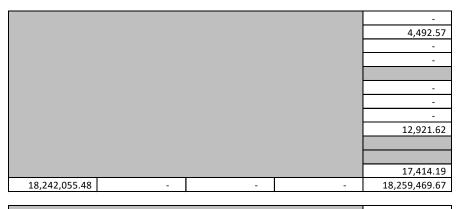
- 18 Tax Rate (for dollar levies, line 12 divided by line 17)
- 19 Amount Tax Rate Will Raise (line 17 times line 18)
- 20 Truncation Loss (for dollar levies only) (line 19 minus line 12)
- 21 Total Timber Offset Amount (county district only)
- 22 Timber Tax Rate (line 21 divided by line 17)
- 23 Billing Rate (line 18 minus line 22)
- 24 Calculated Tax for Extension for District (line 23 x line 17)
- 24a Gain from UR Division of Tax Rate Truncation
- 24b Gain or Loss from UR Division of Tax Across Counties
- 24c Net Tax for Extension (19+24a+24b)
- 25 Actual Tax Extended for District
- 26 District's Gain/Loss from Individual Extension (25 24c)
- 27 District's Compression Loss (enter as a negative number)
- 28 DISTRICT TAXES IMPOSED (line 24c+line 26+line 27)

Additional Taxes/Penalties

- 29 Farmland (ORS 308A.703)
- 30 Forestland (ORS 308A.703)
- 31 Small Tract Forestland (STF) (ORS 308A.703)
- 32 Open Space (ORS 308.770)
- 33
- 34 Historic Property (ORS 358.525)
- 35 Other_
- 36 Late Filing Fee County Only (ORS 308.302)
- 37 Roll Corrections (ORS 311.206), including omitted property/other roll corrections, but excluding roll corrections under ORS 311.208.
- 38 TOTAL ADDITIONAL TAXES/PENALTIES (lines 29 thru 37)
- 39 TOTAL TO BE RECEIVED (line 28 plus line 38)

40 Percentage Schedule (ORS 311.390)

2.5131	-	-	-	2.5131
18,241,464.56	-	-	-	18,241,464.56
-	-	-	-	-
		1	1	
590.72	-	-	-	590.72
590.72	-	-	-	590.72
590.72 - 18,242,055.28				590.72 - 18,242,055.28
-	-	-		-
- 18,242,055.28	-	-		- 18,242,055.28



0.014514755707

7,379,472,203

120,921,187

7,258,551,016

18,242,055.48

18,242,055.48

Tax Year 2020-21

NOTE: Where urban renewal increment value impacts the district, report any reduced rate levies on a separate table 4a. **County: Washington**

- 1 Taxing District Code
- 343120000 City of Tigard - After (92) 2 Taxing District Name (Co. No.) 3 Counties in which District lies "Gap" Bonds or Permanent Local Option UR Special Levy Bonds 4 Levy Approved Before or After 10/6/01 AFTER Inside M5 Limit Inside M5 Limit Inside M5 Limit **Outside M5 Limit** TOTAL Ad Valorem Tax Levies 5 Permanent Levy (if dollar amount) 6 Local Option Levy (if dollar amount) 8 Urban Renewal Special Levy 2,440,000.00 2,440,000.00 2,440,000.00 2,440,000.00 10 TOTAL DOLLAR LEVY (add lines 5 thru 9)
- Adjustments 11 Amount Raised in Other Counties 12 NET DOLLAR LEVY FOR TAX RATE (line 10 minus line 11) 2,440,000.00 2,440,000.00

Taxable Property Value (if an urban renewal plan is involved, report reduced rate levies separately)

13 Total Assessed Value

7 "GAP" Bond Levy

9 Bond Levy

- Add: Non-Profit Housing Value 14
- Add: Fish and Wildlife Value 15
- Subtract: Urban Renewal Increment (amt. used only) 16
- 17 VALUE TO COMPUTE THE TAX RATE

Tax Computations

- 18 Tax Rate (for dollar levies, line 12 divided by line 17)
- 19 Amount Tax Rate Will Raise (line 17 times line 18)
- 20 Truncation Loss (for dollar levies only) (line 19 minus line 12)
- 21 Total Timber Offset Amount (county district only)
- 22 Timber Tax Rate (line 21 divided by line 17)
- 23 Billing Rate (line 18 minus line 22)
- 24 Calculated Tax for Extension for District (line 23 x line 17)
- 24a Gain from UR Division of Tax Rate Truncation
- 24b Gain or Loss from UR Division of Tax Across Counties
- 24c Net Tax for Extension (19+24a+24b)
- 25 Actual Tax Extended for District
- 26 District's Gain/Loss from Individual Extension (25 24c)
- 27 District's Compression Loss (enter as a negative number)
- 28 DISTRICT TAXES IMPOSED (line 24c+line 26+line 27)

Additional Taxes/Penalties


- 29 Farmland (ORS 308A.703)
- 30 Forestland (ORS 308A.703)
- 31 Small Tract Forestland (STF) (ORS 308A.703)
- 32 Open Space (ORS 308.770)
- 33
- 34 Historic Property (ORS 358.525)
- 35 Other_
- 36 Late Filing Fee County Only (ORS 308.302)
- 37 Roll Corrections (ORS 311.206), including omitted property/other roll corrections, but excluding roll corrections under ORS 311.208.
- 38 TOTAL ADDITIONAL TAXES/PENALTIES (lines 29 thru 37)
- 39 TOTAL TO BE RECEIVED (line 28 plus line 38)

40 Percentage Schedule (ORS 311.390)

-	0.2900	-	0.3306	0.6206
-	2,140,046.94	-	2,439,653.51	4,579,700.45
-	-	-	346.49	346.49
-	-	-	-	-
-	-	-	-	-
-	2,140,046.94	-	2,439,653.51	4,579,700.45
-	2,140,048.36	-	2,439,653.32	4,579,701.68
-	1.42	-	(0.19)	1.23
-	-	-		-
	2,140,048.36		2,439,653.32	4,579,701.68

7,379,472,203

7,379,472,203



Tax Year 2020-21

NOTE: Where urban renewal increment value impacts the district, report any reduced rate levies on a separate table 4a. **County: Washington**

- 1 Taxing District Code
- 2 Taxing District Name (Co. No.) 3 Counties in which District lies

Ad Valorem Tax Levies

7 "GAP" Bond Levy

Adjustments

9 Bond Levy

343120005 City of Tigard - Phase-In 2018 (157)

"Gap" Bonds or Permanent Local Option UR Special Levy Bonds 4 Levy Approved Before or After 10/6/01 Inside M5 Limit Inside M5 Limit Inside M5 Limit **Outside M5 Limit** TOTAL 5 Permanent Levy (if dollar amount) 6 Local Option Levy (if dollar amount) 8 Urban Renewal Special Levy 10 TOTAL DOLLAR LEVY (add lines 5 thru 9)

11 Amount Raised in Other Counties	-	-	-	-	-
12 NET DOLLAR LEVY FOR TAX RATE (line 10 minus line 11)	-	-	-	-	-

Taxable Property Value (if an urban renewal plan is involved, report reduced rate levies separately)

- 13 Total Assessed Value
- Add: Non-Profit Housing Value 14
- Add: Fish and Wildlife Value 15
- Subtract: Urban Renewal Increment (amt. used only) 16
- 17 VALUE TO COMPUTE THE TAX RATE

Tax Computations

- 18 Tax Rate (for dollar levies, line 12 divided by line 17)
- 19 Amount Tax Rate Will Raise (line 17 times line 18)
- 20 Truncation Loss (for dollar levies only) (line 19 minus line 12)
- 21 Total Timber Offset Amount (county district only)
- 22 Timber Tax Rate (line 21 divided by line 17)
- 23 Billing Rate (line 18 minus line 22)
- 24 Calculated Tax for Extension for District (line 23 x line 17)
- 24a Gain from UR Division of Tax Rate Truncation
- 24b Gain or Loss from UR Division of Tax Across Counties
- 24c Net Tax for Extension (19+24a+24b)
- 25 Actual Tax Extended for District
- 26 District's Gain/Loss from Individual Extension (25 24c)
- 27 District's Compression Loss (enter as a negative number)
- 28 DISTRICT TAXES IMPOSED (line 24c+line 26+line 27)

Additional Taxes/Penalties

- 29 Farmland (ORS 308A.703)
- 30 Forestland (ORS 308A.703)
- 31 Small Tract Forestland (STF) (ORS 308A.703)
- 32 Open Space (ORS 308.770)
- 33
- 34 Historic Property (ORS 358.525)
- 35 Other_
- 36 Late Filing Fee County Only (ORS 308.302)
- 37 Roll Corrections (ORS 311.206), including omitted property/other roll corrections, but excluding roll corrections under ORS 311.208.
- 38 TOTAL ADDITIONAL TAXES/PENALTIES (lines 29 thru 37)
- 39 TOTAL TO BE RECEIVED (line 28 plus line 38)

40 Percentage Schedule (ORS 311.390)

-	-	-	-	-
-	-	-	-	-
-	-	-	-	-
			1	
-	-	-	-	-
-	-	-	-	-
-	-	-	-	-
-	-	-	-	-
-	-	-	-	-
-	-	-		-
-	-	-	-	-

503,280

503,280



Tax Year 2020-21

NOTE: Where urban renewal increment value impacts the district, report any reduced rate levies on a separate table 4a. **County: Washington**

1 Taxing District Code

Taxing District Name (Co. No.)
 Counties in which District lies

343120005 City of Tigard - Phase-In 2018 (After) (158)

"Gap" Bonds or

- Permanent Local Option UR Special Levy Bonds 4 Levy Approved Before or After 10/6/01 Inside M5 Limit Inside M5 Limit Inside M5 Limit **Outside M5 Limit** TOTAL Ad Valorem Tax Levies 5 Permanent Levy (if dollar amount) 6 Local Option Levy (if dollar amount) 7 "GAP" Bond Levy 8 Urban Renewal Special Levy 9 Bond Levy 10 TOTAL DOLLAR LEVY (add lines 5 thru 9) Adjustments 11 Amount Raised in Other Counties 12 NET DOLLAR LEVY FOR TAX RATE (line 10 minus line 11)
 - Taxable Property Value (if an urban renewal plan is involved, report reduced rate levies separately)
 - 13 Total Assessed Value
 - 14 Add: Non-Profit Housing Value
 - 15 Add: Fish and Wildlife Value
 - 16 Subtract: Urban Renewal Increment (amt. used only)
 - 17 VALUE TO COMPUTE THE TAX RATE

Tax Computations

- 18 Tax Rate (for dollar levies, line 12 divided by line 17)
- 19 Amount Tax Rate Will Raise (line 17 times line 18)
- 20 $\,$ Truncation Loss (for dollar levies only) (line 19 minus line 12) $\,$
- 21 Total Timber Offset Amount (county district only)
- 22 Timber Tax Rate (line 21 divided by line 17)
- 23 Billing Rate (line 18 minus line 22)
- 24 Calculated Tax for Extension for District (line 23 x line 17)
- 24a Gain from UR Division of Tax Rate Truncation
- 24b Gain or Loss from UR Division of Tax Across Counties
- 24c Net Tax for Extension (19+24a+24b)
- 25 Actual Tax Extended for District
- 26 District's Gain/Loss from Individual Extension (25 24c)
- 27 District's Compression Loss (enter as a negative number)
- 28 **DISTRICT TAXES IMPOSED** (line 24c+line 26+line 27)

Additional Taxes/Penalties


- 29 Farmland (ORS 308A.703)
- 30 Forestland (ORS 308A.703)
- 31 Small Tract Forestland (STF) (ORS 308A.703)
- 32 Open Space (ORS 308.770)
- 33
- 34 Historic Property (ORS 358.525)
- 35 Other_
- 36 Late Filing Fee County Only (ORS 308.302)
- 37 Roll Corrections (ORS 311.206), including omitted property/other roll corrections, but excluding roll corrections under ORS 311.208.
- 38 TOTAL ADDITIONAL TAXES/PENALTIES (lines 29 thru 37)
- 39 TOTAL TO BE RECEIVED (line 28 plus line 38)

40 Percentage Schedule (ORS 311.390)

-	-	-	-	-
-	-	-	-	-
-	-	-	-	-
-	-	-	-	-
-	-	-	-	-
-	-	-	-	-
-	-	-	-	-
-	-	-	-	-
-	-	-		-
-	-	-	-	-

503,280

503,280



Tax Year 2020-21

NOTE: Where urban renewal increment value impacts the district, report any reduced rate levies on a separate table 4a. **County: Washington**

- 1 Taxing District Code
- 343160000 City of Tualatin (58) 2 Taxing District Name (Co. No.) 3 Counties in which District lies Clackamas "Gap" Bonds or Permanent Local Option **UR Special Levy** Bonds 4 Levy Approved Before or After 10/6/01 Inside M5 Limit Inside M5 Limit Inside M5 Limit **Outside M5 Limit** TOTAL Ad Valorem Tax Levies 5 Permanent Levy (if dollar amount) 6 Local Option Levy (if dollar amount) 7 "GAP" Bond Levy 8 Urban Renewal Special Levy 2,923,950.00 2,923,950.00 2,923,950.00 2,923,950.00 327,292.25 327,292.25 2,596,657.75 2,596,657.75 4,390,349,600
 - Add: Non-Profit Housing Value Add: Fish and Wildlife Value Subtract: Urban Renewal Increment (amt. used only)
 - 2.2665 0.5914 2.8579 9,950,727.37 2,596,452.75 12,547,180.12 205.00 205.00 ----_ --12,547,180.12 9,950,727.37 2,596,452.75 12,547,181.00 9,950,727.18 2,596,453.82 (0.19) 1.07 0.88 --9,950,727.18 12,547,181.00 2,596,453.82

				20,325.73
				1,452.33
				-
				-
				-
				-
				-
				4,373.56
				26,151.62
9,950,727.18	-	-	2,596,453.82	12,573,332.62
		-		

0.009994750926

4,390,349,600

9 Bond Levy

10 TOTAL DOLLAR LEVY (add lines 5 thru 9)

Adjustments

- 11 Amount Raised in Other Counties
- 12 NET DOLLAR LEVY FOR TAX RATE (line 10 minus line 11)

Taxable Property Value (if an urban renewal plan is involved, report reduced rate levies separately)

- 13 Total Assessed Value
- 14
- 15
- 16
- 17 VALUE TO COMPUTE THE TAX RATE

Tax Computations

- 18 Tax Rate (for dollar levies, line 12 divided by line 17)
- 19 Amount Tax Rate Will Raise (line 17 times line 18)
- 20 Truncation Loss (for dollar levies only) (line 19 minus line 12)
- 21 Total Timber Offset Amount (county district only)
- 22 Timber Tax Rate (line 21 divided by line 17)
- 23 Billing Rate (line 18 minus line 22)
- 24 Calculated Tax for Extension for District (line 23 x line 17)
- 24a Gain from UR Division of Tax Rate Truncation
- 24b Gain or Loss from UR Division of Tax Across Counties
- 24c Net Tax for Extension (19+24a+24b)
- 25 Actual Tax Extended for District
- 26 District's Gain/Loss from Individual Extension (25 24c)
- 27 District's Compression Loss (enter as a negative number)
- 28 DISTRICT TAXES IMPOSED (line 24c+line 26+line 27)

Additional Taxes/Penalties

- 29 Farmland (ORS 308A.703)
- 30 Forestland (ORS 308A.703)
- 31 Small Tract Forestland (STF) (ORS 308A.703)
- 32 Open Space (ORS 308.770)
- 33
- 34 Historic Property (ORS 358.525)
- 35 Other_
- 36 Late Filing Fee County Only (ORS 308.302)
- 37 Roll Corrections (ORS 311.206), including omitted property/other roll corrections, but excluding roll corrections under ORS 311.208.
- 38 TOTAL ADDITIONAL TAXES/PENALTIES (lines 29 thru 37)
- 39 TOTAL TO BE RECEIVED (line 28 plus line 38)

40 Percentage Schedule (ORS 311.390)

Tax Year 2020-21

NOTE: Where urban renewal increment value impacts the district, report any reduced rate levies on a separate table 4a. **County: Washington**

1 Taxing District Code

Ad Valorem Tax Levies

7 "GAP" Bond Levy

Adjustments

9 Bond Levy

- 343340000 City of Wilsonville (59) 2 Taxing District Name (Co. No.) 3 Counties in which District lies Clackamas "Gap" Bonds or Permanent Local Option **UR Special Levy** Bonds 4 Levy Approved Before or After 10/6/01 Inside M5 Limit Inside M5 Limit Inside M5 Limit **Outside M5 Limit** TOTAL 5 Permanent Levy (if dollar amount) 6 Local Option Levy (if dollar amount) 8 Urban Renewal Special Levy 10 TOTAL DOLLAR LEVY (add lines 5 thru 9) 11 Amount Raised in Other Counties 12 NET DOLLAR LEVY FOR TAX RATE (line 10 minus line 11) Taxable Property Value (if an urban renewal plan is involved, report reduced rate levies separately) 361,664,004
- Add: Non-Profit Housing Value 14 Add: Fish and Wildlife Value 15
 - Subtract: Urban Renewal Increment (amt. used only) 16
 - 17 VALUE TO COMPUTE THE TAX RATE

Tax Computations

13 Total Assessed Value

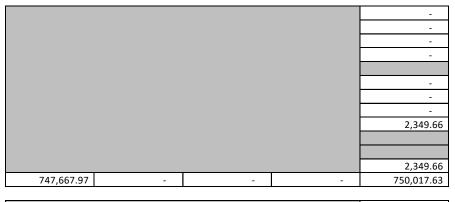
- 18 Tax Rate (for dollar levies, line 12 divided by line 17)
- 19 Amount Tax Rate Will Raise (line 17 times line 18)
- 20 Truncation Loss (for dollar levies only) (line 19 minus line 12)
- 21 Total Timber Offset Amount (county district only)
- 22 Timber Tax Rate (line 21 divided by line 17)
- 23 Billing Rate (line 18 minus line 22)
- 24 Calculated Tax for Extension for District (line 23 x line 17)
- 24a Gain from UR Division of Tax Rate Truncation
- 24b Gain or Loss from UR Division of Tax Across Counties
- 24c Net Tax for Extension (19+24a+24b)
- 25 Actual Tax Extended for District
- 26 District's Gain/Loss from Individual Extension (25 24c)
- 27 District's Compression Loss (enter as a negative number)
- 28 DISTRICT TAXES IMPOSED (line 24c+line 26+line 27)

Additional Taxes/Penalties

- 29 Farmland (ORS 308A.703)
- 30 Forestland (ORS 308A.703)
- 31 Small Tract Forestland (STF) (ORS 308A.703)
- 32 Open Space (ORS 308.770)
- 33
- 34 Historic Property (ORS 358.525)
- 35 Other_
- 36 Late Filing Fee County Only (ORS 308.302)
- 37 Roll Corrections (ORS 311.206), including omitted property/other roll corrections, but excluding roll corrections under ORS 311.208.
- 38 TOTAL ADDITIONAL TAXES/PENALTIES (lines 29 thru 37)
- 39 TOTAL TO BE RECEIVED (line 28 plus line 38)

40 Percentage Schedule (ORS 311.390)

2.5206	-	-	-	2.5206
844,878.02	-	-	-	844,878.02
-	-	-	-	-
57.88	-	-	-	57.88
(97,267.91)	-	-	-	(97,267.91)
747,667.99	-	-	-	747,667.99
747,667.97	-	-	-	747,667.97
(0.02)	-	-	-	(0.02)
-	-	-		-
747,667.97	-	-	-	747,667.97



0.000596201471

26,474,754

335,189,250

Tax Year 2020-21

NOTE: Where urban renewal increment value impacts the district, report any reduced rate levies on a separate table 4a. **County: Washington**

- 1 Taxing District Code
- Taxing District Name (Co. No.)
 Counties in which District lies
- 4 Levy Approved <u>Before</u> or <u>After</u> 10/6/01

Ad Valorem Tax Levies

- 5 Permanent Levy (if dollar amount)
- 6 Local Option Levy (if dollar amount)
- 7 "GAP" Bond Levy
- 8 Urban Renewal Special Levy

9 Bond Levy

10 TOTAL DOLLAR LEVY (add lines 5 thru 9)

Adjustments

- 11 Amount Raised in Other Counties
- 12 NET DOLLAR LEVY FOR TAX RATE (line 10 minus line 11)

Taxable Property Value (if an urban renewal plan is involved, report reduced rate levies separately)

- 13 Total Assessed Value
- 14 Add: Non-Profit Housing Value
- 15 Add: Fish and Wildlife Value
- 16 Subtract: Urban Renewal Increment (amt. used only)
- 17 VALUE TO COMPUTE THE TAX RATE

Tax Computations

- 18 Tax Rate (for dollar levies, line 12 divided by line 17)
- 19 Amount Tax Rate Will Raise (line 17 times line 18)
- 20 $\,$ Truncation Loss (for dollar levies only) (line 19 minus line 12) $\,$
- 21 Total Timber Offset Amount (county district only)
- 22 Timber Tax Rate (line 21 divided by line 17)
- 23 Billing Rate (line 18 minus line 22)
- 24 Calculated Tax for Extension for District (line 23 x line 17)
- 24a Gain from UR Division of Tax Rate Truncation
- 24b Gain or Loss from UR Division of Tax Across Counties
- 24c Net Tax for Extension (19+24a+24b)
- 25 Actual Tax Extended for District
- 26 District's Gain/Loss from Individual Extension (25 24c)
- 27 District's Compression Loss (enter as a negative number)
- 28 **DISTRICT TAXES IMPOSED** (line 24c+line 26+line 27)

Additional Taxes/Penalties

- 29 Farmland (ORS 308A.703)
- 30 Forestland (ORS 308A.703)
- 31 Small Tract Forestland (STF) (ORS 308A.703)
- 32 Open Space (ORS 308.770)
- 33
- 34 Historic Property (ORS 358.525)
- 35 Other_
- 36 Late Filing Fee County Only (ORS 308.302)
- 37 Roll Corrections (ORS 311.206), including omitted property/other roll corrections, but excluding roll corrections under ORS 311.208.
- 38 TOTAL ADDITIONAL TAXES/PENALTIES (lines 29 thru 37)
- 39 TOTAL TO BE RECEIVED (line 28 plus line 38)

40 Percentage Schedule (ORS 311.390)

340041300 Banks Rural Fire Protection District (42)

 "Gap" Bonds or

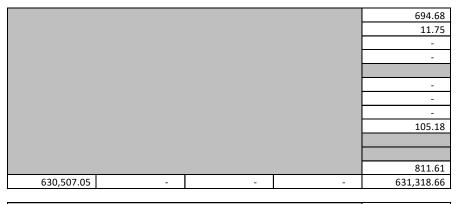
 Permanent
 Local Option
 UR Special Levy
 Bonds

 Inside M5 Limit
 Inside M5 Limit
 Outside M5 Limit
 TOTAL

-	-	-	-	-
-	-	-	-	-

	587,548,504
	-
	-
	5,457,297
	582,091,207

1.0831	-	-	-	1.0831
630,462.99	-	-	-	630,462.99
-	-	-	-	-
9.06	-	-	-	9.06
-	-	-	-	-
630,472.05	-	-	-	630,472.05
630,507.05	-	-	-	630,507.05
35.00	-	-	-	35.00
-	-	-		-
630,507.05	-	-	-	630,507.05



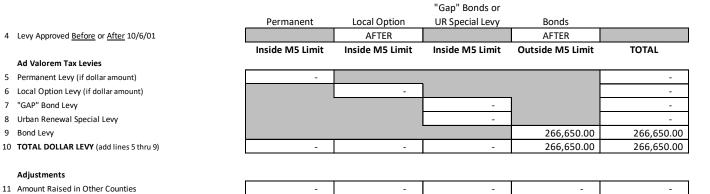
Tax Year 2020-21

NOTE: Where urban renewal increment value impacts the district, report any reduced rate levies on a separate table 4a. **County: Washington**

- 1 Taxing District Code
- 2 Taxing District Name (Co. No.)
- 3 Counties in which District lies

Banks Rural Fire Protection District - After (156)

340041300



12 NET DOLLAR LEVY FOR TAX RATE (line 10 minus line 11)

Taxable Property Value (if an urban renewal plan is involved, report reduced rate levies separately)

13 Total Assessed Value

Adjustments

9 Bond Levy

- Add: Non-Profit Housing Value 14
- Add: Fish and Wildlife Value 15
- Subtract: Urban Renewal Increment (amt. used only) 16
- 17 VALUE TO COMPUTE THE TAX RATE

Tax Computations

- 18 Tax Rate (for dollar levies, line 12 divided by line 17)
- 19 Amount Tax Rate Will Raise (line 17 times line 18)
- 20 Truncation Loss (for dollar levies only) (line 19 minus line 12)
- 21 Total Timber Offset Amount (county district only)
- 22 Timber Tax Rate (line 21 divided by line 17)
- 23 Billing Rate (line 18 minus line 22)
- 24 Calculated Tax for Extension for District (line 23 x line 17)
- 24a Gain from UR Division of Tax Rate Truncation
- 24b Gain or Loss from UR Division of Tax Across Counties
- 24c Net Tax for Extension (19+24a+24b)
- 25 Actual Tax Extended for District
- 26 District's Gain/Loss from Individual Extension (25 24c)
- 27 District's Compression Loss (enter as a negative number)
- 28 DISTRICT TAXES IMPOSED (line 24c+line 26+line 27)

Additional Taxes/Penalties

- 29 Farmland (ORS 308A.703)
- 30 Forestland (ORS 308A.703)
- 31 Small Tract Forestland (STF) (ORS 308A.703)
- 32 Open Space (ORS 308.770)
- 33
- 34 Historic Property (ORS 358.525)
- 35 Other_
- 36 Late Filing Fee County Only (ORS 308.302)
- 37 Roll Corrections (ORS 311.206), including omitted property/other roll corrections, but excluding roll corrections under ORS 311.208.
- 38 TOTAL ADDITIONAL TAXES/PENALTIES (lines 29 thru 37)
- 39 TOTAL TO BE RECEIVED (line 28 plus line 38)

40 Percentage Schedule (ORS 311.390)


-	0.9700	-	0.4538	1.4238
-	569,922.05	-	266,629.51	836,551.56
-	-	-	20.49	20.49
			-	
-	-	-	-	-
-	-	-	-	-
-	569,922.05	-	266,629.51	836,551.56
-	569,922.25	-	266,629.50	836,551.75
-	0.20	-	(0.01)	0.19
-	-	-		-
-	569,922.25	-	266,629.50	836,551.75

266,650.00

266,650.00

587,548,504

587,548,504



Tax Year 2020-21

NOTE: Where urban renewal increment value impacts the district, report any reduced rate levies on a separate table 4a. **County: Washington**

- 1 Taxing District Code
- 2 Taxing District Name (Co. No.)
- 3 Counties in which District lies
- 4 Levy Approved <u>Before</u> or <u>After</u> 10/6/01

Ad Valorem Tax Levies

- 5 Permanent Levy (if dollar amount)
- 6 Local Option Levy (if dollar amount)
- 7 "GAP" Bond Levy
- 8 Urban Renewal Special Levy
- 9 Bond Levy
- 10 TOTAL DOLLAR LEVY (add lines 5 thru 9)

Adjustments

- 11 Amount Raised in Other Counties
- 12 NET DOLLAR LEVY FOR TAX RATE (line 10 minus line 11)

Taxable Property Value (if an urban renewal plan is involved, report reduced rate levies separately)

- 13 Total Assessed Value
- 14 Add: Non-Profit Housing Value
- 15 Add: Fish and Wildlife Value
- 16 Subtract: Urban Renewal Increment (amt. used only)
- 17 VALUE TO COMPUTE THE TAX RATE

Tax Computations

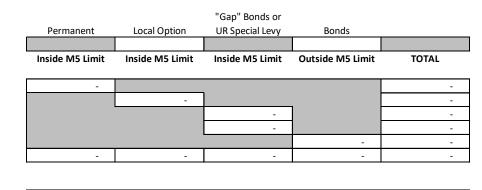
- 18 Tax Rate (for dollar levies, line 12 divided by line 17)
- 19 Amount Tax Rate Will Raise (line 17 times line 18)
- 20 $\,$ Truncation Loss (for dollar levies only) (line 19 minus line 12) $\,$
- 21 Total Timber Offset Amount (county district only)
- 22 Timber Tax Rate (line 21 divided by line 17)
- 23 Billing Rate (line 18 minus line 22)
- 24 Calculated Tax for Extension for District (line 23 x line 17)
- 24a Gain from UR Division of Tax Rate Truncation
- 24b Gain or Loss from UR Division of Tax Across Counties
- 24c Net Tax for Extension (19+24a+24b)
- 25 Actual Tax Extended for District
- 26 District's Gain/Loss from Individual Extension (25 24c)
- 27 District's Compression Loss (enter as a negative number)
- 28 **DISTRICT TAXES IMPOSED** (line 24c+line 26+line 27)

Additional Taxes/Penalties

- 29 Farmland (ORS 308A.703)
- 30 Forestland (ORS 308A.703)
- 31 Small Tract Forestland (STF) (ORS 308A.703)
- 32 Open Space (ORS 308.770)
- 33
- 34 Historic Property (ORS 358.525)
- 35 Other_
- 36 Late Filing Fee County Only (ORS 308.302)
- 37 Roll Corrections (ORS 311.206), including omitted property/other roll corrections, but excluding roll corrections under ORS 311.208.
- 38 TOTAL ADDITIONAL TAXES/PENALTIES (lines 29 thru 37)
- 39 TOTAL TO BE RECEIVED (line 28 plus line 38)

40 Percentage Schedule (ORS 311.390)

340040900 Cornelius Rural Fire Protection District (39)



-	-	-	-	-
-	-	-	-	-



0.6164	-	-	-	0.6164
123,059.17	-	-	-	123,059.17
-	-	-	-	-
-	-	-	-	-
-	-	-	-	-
123,059.17	-	-	-	123,059.17
123,059.28	-	-	-	123,059.28
0.11	-	-	-	0.11
-	-	-		-
123,059.28	-	-	-	123,059.28

				2,762.58
				11.02
				106.25
				-
				-
				-
				-
				-
				2,879.85
123,059.28	-	-	-	125,939.13

Tax Year 2020-21

NOTE: Where urban renewal increment value impacts the district, report any reduced rate levies on a separate table 4a. **County: Washington**

- 1 Taxing District Code
- 2 Taxing District Name (Co. No.)
- 3 Counties in which District lies
- 4 Levy Approved <u>Before</u> or <u>After</u> 10/6/01

Ad Valorem Tax Levies

- 5 Permanent Levy (if dollar amount)
- 6 Local Option Levy (if dollar amount)
- 7 "GAP" Bond Levy
- 8 Urban Renewal Special Levy
- 9 Bond Levy
- 10 TOTAL DOLLAR LEVY (add lines 5 thru 9)

Adjustments

- 11 Amount Raised in Other Counties
- 12 NET DOLLAR LEVY FOR TAX RATE (line 10 minus line 11)

Taxable Property Value (if an urban renewal plan is involved, report reduced rate levies separately)

- 13 Total Assessed Value
- 14 Add: Non-Profit Housing Value
- 15 Add: Fish and Wildlife Value
- 16 Subtract: Urban Renewal Increment (amt. used only)
- 17 VALUE TO COMPUTE THE TAX RATE

Tax Computations

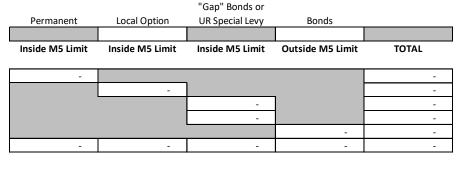
- 18 Tax Rate (for dollar levies, line 12 divided by line 17)
- 19 Amount Tax Rate Will Raise (line 17 times line 18)
- 20 $\,$ Truncation Loss (for dollar levies only) (line 19 minus line 12) $\,$
- 21 Total Timber Offset Amount (county district only)
- 22 Timber Tax Rate (line 21 divided by line 17)
- 23 Billing Rate (line 18 minus line 22)
- 24 Calculated Tax for Extension for District (line 23 x line 17)
- 24a Gain from UR Division of Tax Rate Truncation
- 24b Gain or Loss from UR Division of Tax Across Counties
- 24c Net Tax for Extension (19 + 24a + 24b)
- 25 Actual Tax Extended for District
- 26 District's Gain/Loss from Individual Extension (25 24c)
- 27 District's Compression Loss (enter as a negative number)
- 28 **DISTRICT TAXES IMPOSED** (line 24c+line 26+line 27)

Additional Taxes/Penalties

- 29 Farmland (ORS 308A.703)
- 30 Forestland (ORS 308A.703)
- 31 Small Tract Forestland (STF) (ORS 308A.703)
- 32 Open Space (ORS 308.770)
- 33
- 34 Historic Property (ORS 358.525)
- 35 Other_
- 36 Late Filing Fee County Only (ORS 308.302)
- 37 Roll Corrections (ORS 311.206), including omitted property/other roll corrections, but excluding roll corrections under ORS 311.208.
- 38 TOTAL ADDITIONAL TAXES/PENALTIES (lines 29 thru 37)
- 39 TOTAL TO BE RECEIVED (line 28 plus line 38)

40 Percentage Schedule (ORS 311.390)

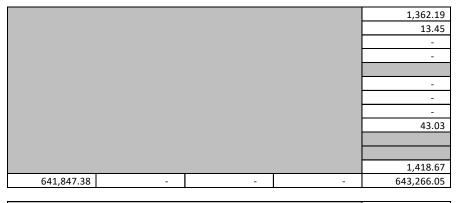
340041000	
Forest Grove Rural Fire Protection District (4	0)



-	-	-	-	-
-	-	-	-	-

502,778,744
-
-
-
502,778,744

1 2700				1.2766
1.2766	-	-	-	1.2766
641,847.34	-	-	-	641,847.34
-	-	-	-	-
-	-	-	-	-
-	-	-	-	-
641,847.34	-	-	-	641,847.34
641,847.38	-	-	-	641,847.38
0.04	-	-	-	0.04
-	-	-		-
641,847.38	-	-	-	641,847.38



Tax Year 2020-21

NOTE: Where urban renewal increment value impacts the district, report any reduced rate levies on a separate table 4a. **County: Washington**

- 1 Taxing District Code
- 2 Taxing District Name (Co. No.)
- 3 Counties in which District lies
- 4 Levy Approved <u>Before</u> or <u>After</u> 10/6/01

Ad Valorem Tax Levies

- 5 Permanent Levy (if dollar amount)
- 6 Local Option Levy (if dollar amount)
- 7 "GAP" Bond Levy
- 8 Urban Renewal Special Levy
- 9 Bond Levy
- 10 TOTAL DOLLAR LEVY (add lines 5 thru 9)

Adjustments

- 11 Amount Raised in Other Counties
- 12 NET DOLLAR LEVY FOR TAX RATE (line 10 minus line 11)

Taxable Property Value (if an urban renewal plan is involved, report reduced rate levies separately)

- 13 Total Assessed Value
- 14 Add: Non-Profit Housing Value
- 15 Add: Fish and Wildlife Value
- 16 Subtract: Urban Renewal Increment (amt. used only)
- 17 VALUE TO COMPUTE THE TAX RATE

Tax Computations

- 18 Tax Rate (for dollar levies, line 12 divided by line 17)
- 19 Amount Tax Rate Will Raise (line 17 times line 18)
- 20 Truncation Loss (for dollar levies only) (line 19 minus line 12)
- 21 Total Timber Offset Amount (county district only)
- 22 Timber Tax Rate (line 21 divided by line 17)
- 23 Billing Rate (line 18 minus line 22)
- 24 Calculated Tax for Extension for District (line 23 x line 17)
- 24a Gain from UR Division of Tax Rate Truncation
- 24b Gain or Loss from UR Division of Tax Across Counties
- 24c Net Tax for Extension (19+24a+24b)
- 25 Actual Tax Extended for District
- 26 District's Gain/Loss from Individual Extension (25 24c)
- 27 District's Compression Loss (enter as a negative number)
- 28 **DISTRICT TAXES IMPOSED** (line 24c+line 26+line 27)

Additional Taxes/Penalties

- 29 Farmland (ORS 308A.703)
- 30 Forestland (ORS 308A.703)
- 31 Small Tract Forestland (STF) (ORS 308A.703)
- 32 Open Space (ORS 308.770)
- 33
- 34 Historic Property (ORS 358.525)
- 35 Other_
- 36 Late Filing Fee County Only (ORS 308.302)
- 37 Roll Corrections (ORS 311.206), including omitted property/other roll corrections, but excluding roll corrections under ORS 311.208.
- 38 TOTAL ADDITIONAL TAXES/PENALTIES (lines 29 thru 37)
- 39 TOTAL TO BE RECEIVED (line 28 plus line 38)

40 Percentage Schedule (ORS 311.390)

		"Gap" Bonds or		
Permanent	Local Option	UR Special Levy	Bonds	
	AFTER			
Inside M5 Limit	Inside M5 Limit	Inside M5 Limit	Outside M5 Limit	TOTAL
-		_		-
	-			-
		-		-
		-		-
			-	-
-	-	-	-	-

340041100

Gaston Rural Fire Protection District (41)

Yamhill

-	-	-	-	-
-	-	-	-	-

303,883,427
-
-
-
303,883,427

1.0921	0.6700	-	-	1.7621
331,871.09	203,601.90	-	-	535,472.99
-	-	-	-	-
-	-	-	-	-
-	-	-	-	-
331,871.09	203,601.90	-	-	535,472.99
331,871.01	203,602.19	-	-	535,473.20
(0.08)	0.29	-	-	0.21
(23.12)	(1,841.06)	-		(1,864.18)
331,847.89	201,761.13	-	-	533,609.02

				2,357.90
				1,002.37
				-
				-
				-
				-
				-
				2.46
				3,362.73
331,847.89	201,761.13	-	-	536,971.75
· · · · · · · · · · · · · · · · · · ·		-	· · · · · · · · · · · · · · · · · · ·	· · · · ·

Tax Year 2020-21

NOTE: Where urban renewal increment value impacts the district, report any reduced rate levies on a separate table 4a. **County: Washington**

- 1 Taxing District Code
- 2 Taxing District Name (Co. No.)

Ad Valorem Tax Levies 5 Permanent Levy (if dollar amount) 6 Local Option Levy (if dollar amount)

7 "GAP" Bond Levy 8 Urban Renewal Special Levy

Adjustments

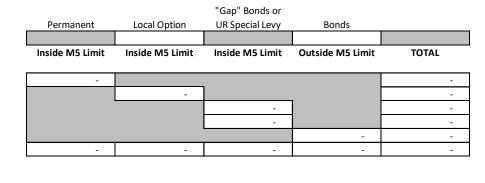
9 Bond Levy

3 Counties in which District lies

4 Levy Approved Before or After 10/6/01

10 TOTAL DOLLAR LEVY (add lines 5 thru 9)

340041400 Tualatin Valley Fire & Rescue (43) Multnomah-Clackamas-Yamhill



11 Amount Raised in Other Counties	-	-	-	-	-
12 NET DOLLAR LEVY FOR TAX RATE (line 10 minus line 11)	-	-	-	-	-

Taxable Property Value (if an urban renewal plan is involved, report reduced rate levies separately)

- 13 Total Assessed Value
- Add: Non-Profit Housing Value 14

- Add: Fish and Wildlife Value 15
- Subtract: Urban Renewal Increment (amt. used only) 16
- 17 VALUE TO COMPUTE THE TAX RATE

Tax Computations

- 18 Tax Rate (for dollar levies, line 12 divided by line 17)
- 19 Amount Tax Rate Will Raise (line 17 times line 18)
- 20 Truncation Loss (for dollar levies only) (line 19 minus line 12)
- 21 Total Timber Offset Amount (county district only)
- 22 Timber Tax Rate (line 21 divided by line 17)
- 23 Billing Rate (line 18 minus line 22)
- 24 Calculated Tax for Extension for District (line 23 x line 17)
- 24a Gain from UR Division of Tax Rate Truncation
- 24b Gain or Loss from UR Division of Tax Across Counties
- 24c Net Tax for Extension (19+24a+24b)
- 25 Actual Tax Extended for District
- 26 District's Gain/Loss from Individual Extension (25 24c)
- 27 District's Compression Loss (enter as a negative number)
- 28 DISTRICT TAXES IMPOSED (line 24c+line 26+line 27)

Additional Taxes/Penalties

- 29 Farmland (ORS 308A.703)
- 30 Forestland (ORS 308A.703)
- 31 Small Tract Forestland (STF) (ORS 308A.703)
- 32 Open Space (ORS 308.770)
- 33
- 34 Historic Property (ORS 358.525)
- 35 Other_
- 36 Late Filing Fee County Only (ORS 308.302)
- 37 Roll Corrections (ORS 311.206), including omitted property/other roll corrections, but excluding roll corrections under ORS 311.208.
- 38 TOTAL ADDITIONAL TAXES/PENALTIES (lines 29 thru 37)
- 39 TOTAL TO BE RECEIVED (line 28 plus line 38)

40 Percentage Schedule (ORS 311.390)

1.5252	-	-	-	1.5252
79,000,909.70	-	-	-	79,000,909.70
-	-	-	-	-
		•	•	
958.01	-	-	-	958.01
(54,216.52)	-	-	-	(54,216.52)
78,947,651.19	-	-	-	78,947,651.19
78,969,409.12	-	-	-	78,969,409.12
21,757.93	-	-	-	21,757.93
(33.54)	-	-		(33.54)
78,969,375.58	-	-	-	78,969,375.58

				94,072.39
				19,127.07
				195.07
				-
				-
				-
				-
				21,583.50
				134,978.03
78,969,375.58	-	-	-	79,104,353.61

0.062881364505

52,528,311,331

731,229,175

51,797,082,156

Tax Year 2020-21

NOTE: Where urban renewal increment value impacts the district, report any reduced rate levies on a separate table 4a. **County: Washington**

- 1 Taxing District Code
- 2 Taxing District Name (Co. No.)

Ad Valorem Tax Levies 5 Permanent Levy (if dollar amount) 6 Local Option Levy (if dollar amount)

7 "GAP" Bond Levy 8 Urban Renewal Special Levy

Adjustments 11 Amount

9 Bond Levy

3 Counties in which District lies

4 Levy Approved Before or After 10/6/01

10 TOTAL DOLLAR LEVY (add lines 5 thru 9)

340041400 Tualatin Valley Fire & Rescue - After (85) Multnomah-Clackamas-Yamhill

		Gap Bollus of		
Permanent	Local Option	UR Special Levy	Bonds	
			AFTER	
Inside M5 Limit	Inside M5 Limit	Inside M5 Limit	Outside M5 Limit	TOTAL
-				-
	-		-	-
		-		-
		-		-
			9,527,148.00	9,527,148.00
-	-	-	9,527,148.00	9,527,148.00

"Gan" Bonds or

11 Amount Raised in Other Counties	-	-	-	2,115,968.26	2,115,968.26
12 NET DOLLAR LEVY FOR TAX RATE (line 10 minus line 11)	-	-	-	7,411,179.74	7,411,179.74

Taxable Property Value (if an urban renewal plan is involved, report reduced rate levies separately)

- 13 Total Assessed Value
- Add: Non-Profit Housing Value 14
- Add: Fish and Wildlife Value 15
- 16 Subtract: Urban Renewal Increment (amt. used only)
- 17 VALUE TO COMPUTE THE TAX RATE

Tax Computations

- 18 Tax Rate (for dollar levies, line 12 divided by line 17)
- 19 Amount Tax Rate Will Raise (line 17 times line 18)
- 20 Truncation Loss (for dollar levies only) (line 19 minus line 12)
- 21 Total Timber Offset Amount (county district only)
- 22 Timber Tax Rate (line 21 divided by line 17)
- 23 Billing Rate (line 18 minus line 22)
- 24 Calculated Tax for Extension for District (line 23 x line 17)
- 24a Gain from UR Division of Tax Rate Truncation
- 24b Gain or Loss from UR Division of Tax Across Counties
- 24c Net Tax for Extension (19+24a+24b)
- 25 Actual Tax Extended for District
- 26 District's Gain/Loss from Individual Extension (25 24c)
- 27 District's Compression Loss (enter as a negative number)
- 28 DISTRICT TAXES IMPOSED (line 24c+line 26+line 27)

Additional Taxes/Penalties

- 29 Farmland (ORS 308A.703)
- 30 Forestland (ORS 308A.703)
- 31 Small Tract Forestland (STF) (ORS 308A.703)
- 32 Open Space (ORS 308.770)
- 33
- 34 Historic Property (ORS 358.525)
- 35 Other_
- 36 Late Filing Fee County Only (ORS 308.302)
- 37 Roll Corrections (ORS 311.206), including omitted property/other roll corrections, but excluding roll corrections under ORS 311.208.
- 38 TOTAL ADDITIONAL TAXES/PENALTIES (lines 29 thru 37)
- 39 TOTAL TO BE RECEIVED (line 28 plus line 38)

40 Percentage Schedule (ORS 311.390)

-	-	-	0.1415	0.1415
-	-	-	7,409,235.87	7,409,235.87
-	-	-	1,943.88	1,943.88
-	-	-	31.92	31.92
-	-	-	-	-
-	-	-	7,409,267.79	7,409,267.79
-	-	-	7,409,270.48	7,409,270.48
-	-	-	2.69	2.69
-	-	-		-
-	-	-	7,409,270.48	7,409,270.48

				9,050.41
				1,778.71
				18.10
				-
				-
				-
				-
				2,061.20
				12,908.42
-	-	-	7,409,270.48	7,422,178.90

0.005900013280

52,528,311,331

166,220,404

52,362,090,927

Tax Year 2020-21

NOTE: Where urban renewal increment value impacts the district, report any reduced rate levies on a separate table 4a. **County: Washington**

- 1 Taxing District Code
- 2 Taxing District Name (Co. No.)

Ad Valorem Tax Levies5Permanent Levy (if dollar amount)6Local Option Levy (if dollar amount)

"GAP" Bond Levy
 Urban Renewal Special Levy

Adjustments

9 Bond Levy

3 Counties in which District lies

4 Levy Approved Before or After 10/6/01

10 TOTAL DOLLAR LEVY (add lines 5 thru 9)

340041400 Tualatin Valley Fire & Rescue - After 1/1/2013 (147) Multnomah-Clackamas-Yamhill

		"Gap" Bonds or		
Permanent	Local Option	UR Special Levy	Bonds	
	AFTER			
Inside M5 Limit	Inside M5 Limit	Inside M5 Limit	Outside M5 Limit	TOTAL
-				
	-		_	
		-		
		-		
			-	-
-	-	-	-	-

11 Amount Raised in Other Counties	-	-	-	-	
12 NET DOLLAR LEVY FOR TAX RATE (line 10 minus line 11)	-	-	-	-	

Taxable Property Value (if an urban renewal plan is involved, report reduced rate levies separately)

- 13 Total Assessed Value
- 14 Add: Non-Profit Housing Value
- 15 Add: Fish and Wildlife Value
- 16 Subtract: Urban Renewal Increment (amt. used only)
- 17 VALUE TO COMPUTE THE TAX RATE

Tax Computations


- 18 Tax Rate (for dollar levies, line 12 divided by line 17)
- 19 Amount Tax Rate Will Raise (line 17 times line 18)
- 20 $\,$ Truncation Loss (for dollar levies only) (line 19 minus line 12) $\,$
- 21 Total Timber Offset Amount (county district only)
- 22 Timber Tax Rate (line 21 divided by line 17)
- 23 Billing Rate (line 18 minus line 22)
- 24 Calculated Tax for Extension for District (line 23 x line 17)
- 24a Gain from UR Division of Tax Rate Truncation
- 24b Gain or Loss from UR Division of Tax Across Counties
- 24c Net Tax for Extension (19+24a+24b)
- 25 Actual Tax Extended for District
- 26 District's Gain/Loss from Individual Extension (25 24c)
- 27 District's Compression Loss (enter as a negative number)
- 28 **DISTRICT TAXES IMPOSED** (line 24c+line 26+line 27)

Additional Taxes/Penalties

- 29 Farmland (ORS 308A.703)
- 30 Forestland (ORS 308A.703)
- 31 Small Tract Forestland (STF) (ORS 308A.703)
- 32 Open Space (ORS 308.770)
- 33
- 34 Historic Property (ORS 358.525)
- 35 Other _____
- 36 Late Filing Fee County Only (ORS 308.302)
- 37 Roll Corrections (ORS 311.206), including omitted property/other roll corrections, but excluding roll corrections under ORS 311.208.
- 38 TOTAL ADDITIONAL TAXES/PENALTIES (lines 29 thru 37)
- 39 TOTAL TO BE RECEIVED (line 28 plus line 38)

40 Percentage Schedule (ORS 311.390)

-	0.4500	-	-	0.4500
-	23,637,740.10	-	-	23,637,740.10
-	-	-	-	-
			1	
-	-	-	-	-
-	-	-	-	-
-	23,637,740.10	-	-	23,637,740.10
-	23,637,777.38	-	-	23,637,777.38
-	37.28	-	-	37.28
-	(366,935.68)	-		(366,935.68)
-	23,270,841.70	-	-	23,270,841.70



0.018531083097

52,528,311,331

52,528,311,331

Tax Year 2020-21

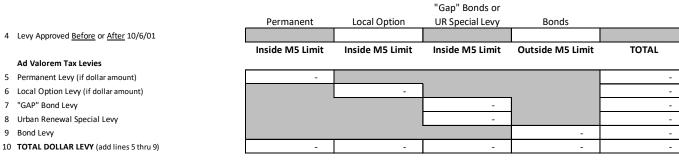
NOTE: Where urban renewal increment value impacts the district, report any reduced rate levies on a separate table 4a. **County: Washington**

1 Taxing District Code

2 Taxing District Name (Co. No.) 3 Counties in which District lies

Ad Valorem Tax Levies 5 Permanent Levy (if dollar amount) 6 Local Option Levy (if dollar amount)

340004500 **Clean Water Services (60)** Multnomah-Clackamas



Adjustments

7 "GAP" Bond Levy 8 Urban Renewal Special Levy

9 Bond Levy

- 11 Amount Raised in Other Counties
- 12 NET DOLLAR LEVY FOR TAX RATE (line 10 minus line 11)

Taxable Property Value (if an urban renewal plan is involved, report reduced rate levies separately)

- 13 Total Assessed Value
- Add: Non-Profit Housing Value 14
- Add: Fish and Wildlife Value 15
- Subtract: Urban Renewal Increment (amt. used only) 16
- 17 VALUE TO COMPUTE THE TAX RATE

Tax Computations

- 18 Tax Rate (for dollar levies, line 12 divided by line 17)
- 19 Amount Tax Rate Will Raise (line 17 times line 18)
- 20 Truncation Loss (for dollar levies only) (line 19 minus line 12)
- 21 Total Timber Offset Amount (county district only)
- 22 Timber Tax Rate (line 21 divided by line 17)
- 23 Billing Rate (line 18 minus line 22)
- 24 Calculated Tax for Extension for District (line 23 x line 17)
- 24a Gain from UR Division of Tax Rate Truncation
- 24b Gain or Loss from UR Division of Tax Across Counties
- 24c Net Tax for Extension (19+24a+24b)
- 25 Actual Tax Extended for District
- 26 District's Gain/Loss from Individual Extension (25 24c)
- 27 District's Compression Loss (enter as a negative number)
- 28 DISTRICT TAXES IMPOSED (line 24c+line 26+line 27)

Additional Taxes/Penalties

- 29 Farmland (ORS 308A.703)
- 30 Forestland (ORS 308A.703)
- 31 Small Tract Forestland (STF) (ORS 308A.703)
- 32 Open Space (ORS 308.770)
- 33
- 34 Historic Property (ORS 358.525)
- 35 Other_
- 36 Late Filing Fee County Only (ORS 308.302)
- 37 Roll Corrections (ORS 311.206), including omitted property/other roll corrections, but excluding roll corrections under ORS 311.208.
- 38 TOTAL ADDITIONAL TAXES/PENALTIES (lines 29 thru 37)
- 39 TOTAL TO BE RECEIVED (line 28 plus line 38)

40 Percentage Schedule (ORS 311.390)

-	-	-	-	-
-	-	-	-	-
-	-	-	-	-
			r	
-	-	-	-	-
-	-	-	-	-
-	-	-	-	-
-	-	-	-	-
-	-	-	-	-
-	-	-		-
-	-	-	-	-

65,950,561,239

1,217,293,883

64,733,267,356



Tax Year 2020-21

NOTE: Where urban renewal increment value impacts the district, report any reduced rate levies on a separate table 4a. **County: Washington**

- 1 Taxing District Code
- 340006150 Raleigh Water District (32) 2 Taxing District Name (Co. No.) 3 Counties in which District lies "Gap" Bonds or Permanent Local Option UR Special Levy Bonds 4 Levy Approved Before or After 10/6/01 Inside M5 Limit Inside M5 Limit Inside M5 Limit **Outside M5 Limit** TOTAL Ad Valorem Tax Levies 5 Permanent Levy (if dollar amount) 6 Local Option Levy (if dollar amount) 8 Urban Renewal Special Levy 10 TOTAL DOLLAR LEVY (add lines 5 thru 9) 11 Amount Raised in Other Counties 12 NET DOLLAR LEVY FOR TAX RATE (line 10 minus line 11)
 - Taxable Property Value (if an urban renewal plan is involved, report reduced rate levies separately)
- 13 Total Assessed Value

7 "GAP" Bond Levy

Adjustments

9 Bond Levy

- Add: Non-Profit Housing Value 14
- Add: Fish and Wildlife Value 15
- Subtract: Urban Renewal Increment (amt. used only) 16
- 17 VALUE TO COMPUTE THE TAX RATE

Tax Computations

- 18 Tax Rate (for dollar levies, line 12 divided by line 17)
- 19 Amount Tax Rate Will Raise (line 17 times line 18)
- 20 Truncation Loss (for dollar levies only) (line 19 minus line 12)
- 21 Total Timber Offset Amount (county district only)
- 22 Timber Tax Rate (line 21 divided by line 17)
- 23 Billing Rate (line 18 minus line 22)
- 24 Calculated Tax for Extension for District (line 23 x line 17)
- 24a Gain from UR Division of Tax Rate Truncation
- 24b Gain or Loss from UR Division of Tax Across Counties
- 24c Net Tax for Extension (19+24a+24b)
- 25 Actual Tax Extended for District
- 26 District's Gain/Loss from Individual Extension (25 24c)
- 27 District's Compression Loss (enter as a negative number)
- 28 DISTRICT TAXES IMPOSED (line 24c+line 26+line 27)

Additional Taxes/Penalties


- 29 Farmland (ORS 308A.703)
- 30 Forestland (ORS 308A.703)
- 31 Small Tract Forestland (STF) (ORS 308A.703)
- 32 Open Space (ORS 308.770)
- 33
- 34 Historic Property (ORS 358.525)
- 35 Other_
- 36 Late Filing Fee County Only (ORS 308.302)
- 37 Roll Corrections (ORS 311.206), including omitted property/other roll corrections, but excluding roll corrections under ORS 311.208.
- 38 TOTAL ADDITIONAL TAXES/PENALTIES (lines 29 thru 37)
- 39 TOTAL TO BE RECEIVED (line 28 plus line 38)

40 Percentage Schedule (ORS 311.390)

-	-	-	-	-
-	-	-	-	-
-	-	-	-	-
-	-	-	-	-
-	-	-	-	-
-	-	-	-	-
-	-	-	-	-
-	-	-	-	-
-	-	-		-
-	-	-	-	-

613,165,175

613,165,175



Tax Year 2020-21

NOTE: Where urban renewal increment value impacts the district, report any reduced rate levies on a separate table 4a. **County: Washington**

1 Taxing District Code

Taxing District Name (Co. No.)
 Counties in which District lies

340005120 **Rivergrove Water District (33)** Clackamas "Gap" Bonds or Permanent Local Option UR Special Levy Bonds

	Inside M5 Limit	Inside M5 Limit	Inside M5 Limit	Outside M5 Limit	TOTAL
E					
	-				
Ī		-			
			-		
			-		

8 Urban Renewal Special Levy

Ad Valorem Tax Levies5Permanent Levy (if dollar amount)6Local Option Levy (if dollar amount)

- 9 Bond Levy
- 10 TOTAL DOLLAR LEVY (add lines 5 thru 9)

4 Levy Approved Before or After 10/6/01

Adjustments

7 "GAP" Bond Levy

- 11 Amount Raised in Other Counties
- 12 NET DOLLAR LEVY FOR TAX RATE (line 10 minus line 11)

Taxable Property Value (if an urban renewal plan is involved, report reduced rate levies separately)

- 13 Total Assessed Value
- 14 Add: Non-Profit Housing Value
- 15 Add: Fish and Wildlife Value
- 16 Subtract: Urban Renewal Increment (amt. used only)
- 17 VALUE TO COMPUTE THE TAX RATE

Tax Computations

- 18 Tax Rate (for dollar levies, line 12 divided by line 17)
- 19 Amount Tax Rate Will Raise (line 17 times line 18)
- 20~ Truncation Loss (for dollar levies only) (line 19 minus line 12)
- 21 Total Timber Offset Amount (county district only)
- 22 Timber Tax Rate (line 21 divided by line 17)
- 23 Billing Rate (line 18 minus line 22)
- 24 Calculated Tax for Extension for District (line 23 x line 17)
- 24a Gain from UR Division of Tax Rate Truncation
- 24b Gain or Loss from UR Division of Tax Across Counties
- 24c Net Tax for Extension (19 + 24a + 24b)
- 25 Actual Tax Extended for District
- 26 District's Gain/Loss from Individual Extension (25 24c)
- 27 District's Compression Loss (enter as a negative number)
- 28 **DISTRICT TAXES IMPOSED** (line 24c+line 26+line 27)

Additional Taxes/Penalties

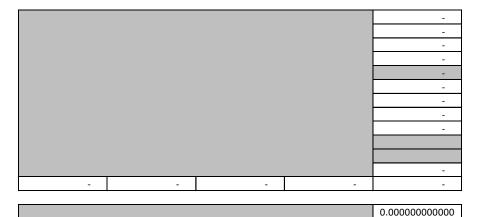
- 29 Farmland (ORS 308A.703)
- 30 Forestland (ORS 308A.703)
- 31 Small Tract Forestland (STF) (ORS 308A.703)
- 32 Open Space (ORS 308.770)
- 33
- 34 Historic Property (ORS 358.525)
- 35 Other_
- 36 Late Filing Fee County Only (ORS 308.302)
- 37 Roll Corrections (ORS 311.206), including omitted property/other roll corrections, but excluding roll corrections under ORS 311.208.
- 38 TOTAL ADDITIONAL TAXES/PENALTIES (lines 29 thru 37)
- 39 TOTAL TO BE RECEIVED (line 28 plus line 38)

40 Percentage Schedule (ORS 311.390)

-	-	-	-	-
-	-	-	-	-
-	-	-	-	-
-	-	-	-	-
-	-	-	-	-
-	-	-	-	-
-	-	-	-	-
-	-	-	-	-
-	-	-		-
-	-	-	-	-

6,908,550

6,908,550



Page 86

Tax Year 2020-21

NOTE: Where urban renewal increment value impacts the district, report any reduced rate levies on a separate table 4a. **County: Washington**

- 1 Taxing District Code
- 2 Taxing District Name (Co. No.)

Ad Valorem Tax Levies 5 Permanent Levy (if dollar amount) 6 Local Option Levy (if dollar amount)

7 "GAP" Bond Levy 8 Urban Renewal Special Levy

Adjustments

9 Bond Levy

3 Counties in which District lies

4 Levy Approved Before or After 10/6/01

10 TOTAL DOLLAR LEVY (add lines 5 thru 9)

340006940 **Tualatin Valley Water District (79)**

"Gap" Bonds or Permanent Local Option UR Special Levy Bonds Inside M5 Limit Inside M5 Limit Inside M5 Limit **Outside M5 Limit** TOTAL

11 Amount Raised in Other Counties	-	-	-	-	-
12 NET DOLLAR LEVY FOR TAX RATE (line 10 minus line 11)	-	-	-	-	-

Taxable Property Value (if an urban renewal plan is involved, report reduced rate levies separately)

- 13 Total Assessed Value
- Add: Non-Profit Housing Value 14

- Add: Fish and Wildlife Value 15
- Subtract: Urban Renewal Increment (amt. used only) 16
- 17 VALUE TO COMPUTE THE TAX RATE

Tax Computations

- 18 Tax Rate (for dollar levies, line 12 divided by line 17)
- 19 Amount Tax Rate Will Raise (line 17 times line 18)
- 20 Truncation Loss (for dollar levies only) (line 19 minus line 12)
- 21 Total Timber Offset Amount (county district only)
- 22 Timber Tax Rate (line 21 divided by line 17)
- 23 Billing Rate (line 18 minus line 22)
- 24 Calculated Tax for Extension for District (line 23 x line 17)
- 24a Gain from UR Division of Tax Rate Truncation
- 24b Gain or Loss from UR Division of Tax Across Counties
- 24c Net Tax for Extension (19+24a+24b)
- 25 Actual Tax Extended for District
- 26 District's Gain/Loss from Individual Extension (25 24c)
- 27 District's Compression Loss (enter as a negative number)
- 28 DISTRICT TAXES IMPOSED (line 24c+line 26+line 27)

Additional Taxes/Penalties

- 29 Farmland (ORS 308A.703)
- 30 Forestland (ORS 308A.703)
- 31 Small Tract Forestland (STF) (ORS 308A.703)
- 32 Open Space (ORS 308.770)
- 33
- 34 Historic Property (ORS 358.525)
- 35 Other_
- 36 Late Filing Fee County Only (ORS 308.302)
- 37 Roll Corrections (ORS 311.206), including omitted property/other roll corrections, but excluding roll corrections under ORS 311.208.
- 38 TOTAL ADDITIONAL TAXES/PENALTIES (lines 29 thru 37)
- 39 TOTAL TO BE RECEIVED (line 28 plus line 38)

40 Percentage Schedule (ORS 311.390)

-	-	-	-	-
-	-	-	-	-
-	-	-	-	-
			r	
-	-	-	-	-
-	-	-	-	-
-	-	-	-	-
-	-	-	-	-
-	-	-	-	-
-	-	-		-
-	-	-	-	-

26,270,063,652

26,197,432,352

72,631,300



Tax Year 2020-21

NOTE: Where urban renewal increment value impacts the district, report any reduced rate levies on a separate table 4a. **County: Washington**

1 Taxing District Code

2 Taxing District Name (Co. No.) 3 Counties in which District lies

Ad Valorem Tax Levies 5 Permanent Levy (if dollar amount) 6 Local Option Levy (if dollar amount)

7 "GAP" Bond Levy 8 Urban Renewal Special Levy

Adjustments

9 Bond Levy

4 Levy Approved Before or After 10/6/01

10 TOTAL DOLLAR LEVY (add lines 5 thru 9)

- 340006170 West Slope Water District (35) Multnomah "Gap" Bonds or Permanent Local Option **UR Special Levy** Bonds Inside M5 Limit Inside M5 Limit Inside M5 Limit **Outside M5 Limit** TOTAL 12 NET DOLLAR LEVY FOR TAX RATE (line 10 minus line 11) Taxable Property Value (if an urban renewal plan is involved, report reduced rate levies separately)
- 13 Total Assessed Value
- Add: Non-Profit Housing Value 14

11 Amount Raised in Other Counties

- Add: Fish and Wildlife Value 15
- Subtract: Urban Renewal Increment (amt. used only) 16
- 17 VALUE TO COMPUTE THE TAX RATE

Tax Computations

- 18 Tax Rate (for dollar levies, line 12 divided by line 17)
- 19 Amount Tax Rate Will Raise (line 17 times line 18)
- 20 Truncation Loss (for dollar levies only) (line 19 minus line 12)
- 21 Total Timber Offset Amount (county district only)
- 22 Timber Tax Rate (line 21 divided by line 17)
- 23 Billing Rate (line 18 minus line 22)
- 24 Calculated Tax for Extension for District (line 23 x line 17)
- 24a Gain from UR Division of Tax Rate Truncation
- 24b Gain or Loss from UR Division of Tax Across Counties
- 24c Net Tax for Extension (19+24a+24b)
- 25 Actual Tax Extended for District
- 26 District's Gain/Loss from Individual Extension (25 24c)
- 27 District's Compression Loss (enter as a negative number)
- 28 DISTRICT TAXES IMPOSED (line 24c+line 26+line 27)

Additional Taxes/Penalties

- 29 Farmland (ORS 308A.703)
- 30 Forestland (ORS 308A.703)
- 31 Small Tract Forestland (STF) (ORS 308A.703)
- 32 Open Space (ORS 308.770)
- 33
- 34 Historic Property (ORS 358.525)
- 35 Other_
- 36 Late Filing Fee County Only (ORS 308.302)
- 37 Roll Corrections (ORS 311.206), including omitted property/other roll corrections, but excluding roll corrections under ORS 311.208.
- 38 TOTAL ADDITIONAL TAXES/PENALTIES (lines 29 thru 37)
- 39 TOTAL TO BE RECEIVED (line 28 plus line 38)

40 Percentage Schedule (ORS 311.390)

-	-	-	-	-
-	-	-	-	-
-	-	-	-	-
-	-	-	-	-
-	-	-	-	-
-	-	-	-	-
-	-	-	-	-
-	-	-	-	-
-	-	-		-
-	-	-	-	-

1,491,929,303

1,491,752,303

177,000



Tax Year 2020-21

NOTE: Where urban renewal increment value impacts the district, report any reduced rate levies on a separate table 4a. **County: Washington**

- 1 Taxing District Code
- 2 Taxing District Name (Co. No.) 3 Counties in which District lies

Ad Valorem Tax Levies 5 Permanent Levy (if dollar amount) 6 Local Option Levy (if dollar amount)

7 "GAP" Bond Levy 8 Urban Renewal Special Levy

Adjustments

9 Bond Levy

4 Levy Approved Before or After 10/6/01

10 TOTAL DOLLAR LEVY (add lines 5 thru 9)

340006190 Wolsborn Water District (36)

"Gap" Bonds or Permanent Local Option UR Special Levy Bonds Inside M5 Limit Inside M5 Limit Inside M5 Limit **Outside M5 Limit** TOTAL

11 Amount Raised in Other Counties	-	-	-	-	-
12 NET DOLLAR LEVY FOR TAX RATE (line 10 minus line 11)	-	-	-	-	-

Taxable Property Value (if an urban renewal plan is involved, report reduced rate levies separately)

- 13 Total Assessed Value
- Add: Non-Profit Housing Value 14

- Add: Fish and Wildlife Value 15
- Subtract: Urban Renewal Increment (amt. used only) 16
- 17 VALUE TO COMPUTE THE TAX RATE

Tax Computations

- 18 Tax Rate (for dollar levies, line 12 divided by line 17)
- 19 Amount Tax Rate Will Raise (line 17 times line 18)
- 20 Truncation Loss (for dollar levies only) (line 19 minus line 12)
- 21 Total Timber Offset Amount (county district only)
- 22 Timber Tax Rate (line 21 divided by line 17)
- 23 Billing Rate (line 18 minus line 22)
- 24 Calculated Tax for Extension for District (line 23 x line 17)
- 24a Gain from UR Division of Tax Rate Truncation
- 24b Gain or Loss from UR Division of Tax Across Counties
- 24c Net Tax for Extension (19+24a+24b)
- 25 Actual Tax Extended for District
- 26 District's Gain/Loss from Individual Extension (25 24c)
- 27 District's Compression Loss (enter as a negative number)
- 28 DISTRICT TAXES IMPOSED (line 24c+line 26+line 27)

Additional Taxes/Penalties

- 29 Farmland (ORS 308A.703)
- 30 Forestland (ORS 308A.703)
- 31 Small Tract Forestland (STF) (ORS 308A.703)
- 32 Open Space (ORS 308.770)
- 33
- 34 Historic Property (ORS 358.525)
- 35 Other_
- 36 Late Filing Fee County Only (ORS 308.302)
- 37 Roll Corrections (ORS 311.206), including omitted property/other roll corrections, but excluding roll corrections under ORS 311.208.
- 38 TOTAL ADDITIONAL TAXES/PENALTIES (lines 29 thru 37)
- 39 TOTAL TO BE RECEIVED (line 28 plus line 38)

40 Percentage Schedule (ORS 311.390)

-	-	-	-	-
-	-	-	-	-
-	-	-	-	-
			r	
-	-	-	-	-
-	-	-	-	-
-	-	-	-	-
-	-	-	-	-
-	-	-	-	-
-	-	-		-
-	-	-	-	-

12,953,540

12,953,540



Tax Year 2020-21

NOTE: Where urban renewal increment value impacts the district, report any reduced rate levies on a separate table 4a. **County: Washington**

- 1 Taxing District Code
- Taxing District Name (Co. No.)
 Counties in which District lies

4 Levy Approved <u>Before</u> or <u>After</u> 10/6/01

Ad Valorem Tax Levies

- 5 Permanent Levy (if dollar amount)
- 6 Local Option Levy (if dollar amount)
- 7 "GAP" Bond Levy
- 8 Urban Renewal Special Levy

9 Bond Levy

10 TOTAL DOLLAR LEVY (add lines 5 thru 9)

Adjustments

- 11 Amount Raised in Other Counties
- 12 NET DOLLAR LEVY FOR TAX RATE (line 10 minus line 11)

Taxable Property Value (if an urban renewal plan is involved, report reduced rate levies separately)

- 13 Total Assessed Value
- 14 Add: Non-Profit Housing Value
- 15 Add: Fish and Wildlife Value
- 16 Subtract: Urban Renewal Increment (amt. used only)
- 17 VALUE TO COMPUTE THE TAX RATE

Tax Computations

- 18 Tax Rate (for dollar levies, line 12 divided by line 17)
- 19 Amount Tax Rate Will Raise (line 17 times line 18)
- 20 Truncation Loss (for dollar levies only) (line 19 minus line 12)
- 21 Total Timber Offset Amount (county district only)
- 22 Timber Tax Rate (line 21 divided by line 17)
- 23 Billing Rate (line 18 minus line 22)
- 24 Calculated Tax for Extension for District (line 23 x line 17)
- 24a Gain from UR Division of Tax Rate Truncation
- 24b Gain or Loss from UR Division of Tax Across Counties
- 24c Net Tax for Extension (19 + 24a + 24b)
- 25 Actual Tax Extended for District
- 26 District's Gain/Loss from Individual Extension (25 24c)
- 27 District's Compression Loss (enter as a negative number)
- 28 **DISTRICT TAXES IMPOSED** (line 24c+line 26+line 27)

Additional Taxes/Penalties

- 29 Farmland (ORS 308A.703)
- 30 Forestland (ORS 308A.703)
- 31 Small Tract Forestland (STF) (ORS 308A.703)
- 32 Open Space (ORS 308.770)
- 33
- 34 Historic Property (ORS 358.525)
- 35 Other_
- 36 Late Filing Fee County Only (ORS 308.302)
- 37 Roll Corrections (ORS 311.206), including omitted property/other roll corrections, but excluding roll corrections under ORS 311.208.
- 38 TOTAL ADDITIONAL TAXES/PENALTIES (lines 29 thru 37)
- 39 TOTAL TO BE RECEIVED (line 28 plus line 38)

40 Percentage Schedule (ORS 311.390)

340609000	I
Portland Community College (5)	
Columbia-Multnomah-Clackamas-Yamhill	

 "Gap" Bonds or

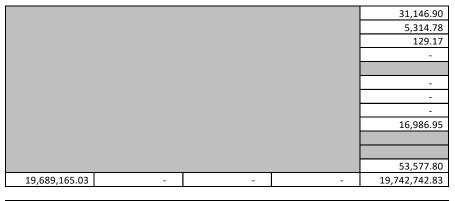
 Permanent
 Local Option
 UR Special Levy
 Bonds

 Inside M5 Limit
 Inside M5 Limit
 Outside M5 Limit
 TOTAL

-	-	-	-	-
-	-	-	-	-

71,273,364,154
-
-
1,264,835,957
70,008,528,197

0.2828	-	-	-	0.2828
19,798,411.77	-	-	-	19,798,411.77
-	-	-	-	-
4,622.52	-	-	-	4,622.52
(5,898.36)	-	-	-	(5,898.36)
19,797,135.93	-	-	-	19,797,135.93
19,797,780.16	-	-	-	19,797,780.16
644.23	-	-	-	644.23
(108,615.13)	-	-		(108,615.13)
19,689,165.03	-	-	-	19,689,165.03



Tax Year 2020-21

NOTE: Where urban renewal increment value impacts the district, report any reduced rate levies on a separate table 4a. **County: Washington**

Perman

Inside M5

- 1 Taxing District Code
- 2 Taxing District Name (Co. No.)
- 3 Counties in which District lies
- 4 Levy Approved <u>Before</u> or <u>After</u> 10/6/01

Ad Valorem Tax Levies

- 5 Permanent Levy (if dollar amount)
- 6 Local Option Levy (if dollar amount)
- 7 "GAP" Bond Levy
- 8 Urban Renewal Special Levy
- 9 Bond Levy
- 10 TOTAL DOLLAR LEVY (add lines 5 thru 9)

Adjustments

- 11 Amount Raised in Other Counties
- 12 NET DOLLAR LEVY FOR TAX RATE (line 10 minus line 11)

Taxable Property Value (if an urban renewal plan is involved, report reduced rate levies separately)

- 13 Total Assessed Value
- 14 Add: Non-Profit Housing Value
- 15 Add: Fish and Wildlife Value
- 16 Subtract: Urban Renewal Increment (amt. used only)
- 17 VALUE TO COMPUTE THE TAX RATE

Tax Computations

- 18 Tax Rate (for dollar levies, line 12 divided by line 17)
- 19 Amount Tax Rate Will Raise (line 17 times line 18)
- 20~ Truncation Loss (for dollar levies only) (line 19 minus line 12)
- 21 Total Timber Offset Amount (county district only)
- 22 Timber Tax Rate (line 21 divided by line 17)
- 23 Billing Rate (line 18 minus line 22)
- 24 Calculated Tax for Extension for District (line 23 x line 17)
- 24a Gain from UR Division of Tax Rate Truncation
- 24b Gain or Loss from UR Division of Tax Across Counties
- 24c Net Tax for Extension (19+24a+24b)
- 25 Actual Tax Extended for District
- 26 District's Gain/Loss from Individual Extension (25 24c)
- 27 District's Compression Loss (enter as a negative number)
- 28 **DISTRICT TAXES IMPOSED** (line 24c+line 26+line 27)

Additional Taxes/Penalties

- 29 Farmland (ORS 308A.703)
- 30 Forestland (ORS 308A.703)
- 31 Small Tract Forestland (STF) (ORS 308A.703)
- 32 Open Space (ORS 308.770)
- 33
- 34 Historic Property (ORS 358.525)
- 35 Other_
- 36 Late Filing Fee County Only (ORS 308.302)
- 37 Roll Corrections (ORS 311.206), including omitted property/other roll corrections, but excluding roll corrections under ORS 311.208.
- 38 TOTAL ADDITIONAL TAXES/PENALTIES (lines 29 thru 37)
- 39 TOTAL TO BE RECEIVED (line 28 plus line 38)

40 Percentage Schedule (ORS 311.390)

				IOIAL			
5 Limit	Inside M5 Limit	Inside M5 Limit	Outside M5 Limit	TOTAL			
			AFTER				
nent	Local Option	UR Special Levy	Bonds				
		"Gap" Bonds or					
	Columbia-Multnomah-Clackamas-Yamhill						

340609000

Portland Community College - After (94)

-				-
	-			-
		-		-
		-		-
			57,636,724.00	57,636,724.00
-	-	-	57,636,724.00	57,636,724.00

-	-	-	29,406,961.43	29,406,961.43
-	-	-	28,229,762.57	28,229,762.57

	71,273,364,154
	-
	-
	166,240,589
	71,107,123,565

-	-	-	0.3970	0.3970
-	-	-	28,229,528.06	28,229,528.06
-	-	-	234.52	234.52
-	-	-	175.20	175.20
-	-	-	(7,630.18)	(7,630.18)
-	-	-	28,222,073.08	28,222,073.08
-	-	-	28,222,079.10	28,222,079.10
-	-	-	6.02	6.02
-	-	-		-
-	-	-	28,222,079.10	28,222,079.10

				45,204.71
				7,526.44
				181.83
				-
				-
				-
				-
				24,569.62
				77,482.60
-	-	-	28,222,079.10	28,299,561.70
			· · · · · · · · · · · · · · · · · · ·	

Tax Year 2020-21

NOTE: Where urban renewal increment value impacts the district, report any reduced rate levies on a separate table 4a. **County: Washington**

- 1 Taxing District Code
- 2 Taxing District Name (Co. No.)
- 3 Counties in which District lies
- 4 Levy Approved <u>Before</u> or <u>After</u> 10/6/01

Ad Valorem Tax Levies

- 5 Permanent Levy (if dollar amount)
- 6 Local Option Levy (if dollar amount)
- 7 "GAP" Bond Levy
- 8 Urban Renewal Special Levy
- 9 Bond Levy
- 10 TOTAL DOLLAR LEVY (add lines 5 thru 9)

Adjustments

- 11 Amount Raised in Other Counties
- 12 NET DOLLAR LEVY FOR TAX RATE (line 10 minus line 11)

Taxable Property Value (if an urban renewal plan is involved, report reduced rate levies separately)

- 13 Total Assessed Value
- 14 Add: Non-Profit Housing Value
- 15 Add: Fish and Wildlife Value
- 16 Subtract: Urban Renewal Increment (amt. used only)
- 17 VALUE TO COMPUTE THE TAX RATE

Tax Computations

- 18 Tax Rate (for dollar levies, line 12 divided by line 17)
- 19 Amount Tax Rate Will Raise (line 17 times line 18)
- 20~ Truncation Loss (for dollar levies only) (line 19 minus line 12)
- 21 Total Timber Offset Amount (county district only)
- 22 Timber Tax Rate (line 21 divided by line 17)
- 23 Billing Rate (line 18 minus line 22)
- 24 Calculated Tax for Extension for District (line 23 x line 17)
- 24a Gain from UR Division of Tax Rate Truncation
- 24b Gain or Loss from UR Division of Tax Across Counties
- 24c Net Tax for Extension (19+24a+24b)
- 25 Actual Tax Extended for District
- 26 District's Gain/Loss from Individual Extension (25 24c)
- 27 District's Compression Loss (enter as a negative number)
- 28 **DISTRICT TAXES IMPOSED** (line 24c+line 26+line 27)

Additional Taxes/Penalties

- 29 Farmland (ORS 308A.703)
- 30 Forestland (ORS 308A.703)
- 31 Small Tract Forestland (STF) (ORS 308A.703)
- 32 Open Space (ORS 308.770)
- 33
- 34 Historic Property (ORS 358.525)
- 35 Other_
- 36 Late Filing Fee County Only (ORS 308.302)
- 37 Roll Corrections (ORS 311.206), including omitted property/other roll corrections, but excluding roll corrections under ORS 311.208.
- 38 TOTAL ADDITIONAL TAXES/PENALTIES (lines 29 thru 37)
- 39 TOTAL TO BE RECEIVED (line 28 plus line 38)

40 Percentage Schedule (ORS 311.390)

Permanent	Local Option	UR Special Levy	Bonds	
Inside M5 Limit	Inside M5 Limit	Inside M5 Limit	Outside M5 Limit	TOTAL
-				-
	-			-
		-		-
		-		-
			-	-
-	-	-	-	-

340503100

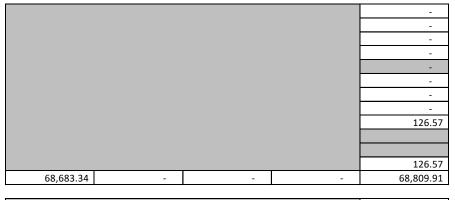
Clackamas ESD (6)

Multnomah-Clackamas

-	-	-	-	-
-	-	-	-	-

206,038,199
-
-
-
206,038,199

0.3687	-	-	-	0.3687
75,966.28	-	-	-	75,966.28
-	-	-	-	-
-	-	-	-	-
(7,189.95)	-	-	-	(7,189.95)
68,776.33	-	-	-	68,776.33
68,776.38	-	-	-	68,776.38
0.05	-	-	-	0.05
(93.04)	-	-		(93.04)
68,683.34	-	-	-	68,683.34



Tax Year 2020-21

NOTE: Where urban renewal increment value impacts the district, report any reduced rate levies on a separate table 4a. **County: Washington**

1 Taxing District Code

2 Taxing District Name (Co. No.)3 Counties in which District lies

- 4 Levy Approved <u>Before</u> or <u>After</u> 10/6/01

Ad Valorem Tax Levies

- 5 Permanent Levy (if dollar amount)
- 6 Local Option Levy (if dollar amount)
- 7 "GAP" Bond Levy
- 8 Urban Renewal Special Levy
- 9 Bond Levy
- 10 TOTAL DOLLAR LEVY (add lines 5 thru 9)

Adjustments

- 11 Amount Raised in Other Counties
- 12 NET DOLLAR LEVY FOR TAX RATE (line 10 minus line 11)

Taxable Property Value (if an urban renewal plan is involved, report reduced rate levies separately)

- 13 Total Assessed Value
- 14 Add: Non-Profit Housing Value
- 15 Add: Fish and Wildlife Value
- 16 Subtract: Urban Renewal Increment (amt. used only)
- 17 VALUE TO COMPUTE THE TAX RATE

Tax Computations

- 18 Tax Rate (for dollar levies, line 12 divided by line 17)
- 19 Amount Tax Rate Will Raise (line 17 times line 18)
- 20~ Truncation Loss (for dollar levies only) (line 19 minus line 12)
- 21 Total Timber Offset Amount (county district only)
- 22 Timber Tax Rate (line 21 divided by line 17)
- 23 Billing Rate (line 18 minus line 22)
- 24 Calculated Tax for Extension for District (line 23 x line 17)
- 24a Gain from UR Division of Tax Rate Truncation
- 24b Gain or Loss from UR Division of Tax Across Counties
- 24c Net Tax for Extension (19+24a+24b)
- 25 Actual Tax Extended for District
- 26 District's Gain/Loss from Individual Extension (25 24c)
- 27 District's Compression Loss (enter as a negative number)
- 28 **DISTRICT TAXES IMPOSED** (line 24c+line 26+line 27)

Additional Taxes/Penalties

- 29 Farmland (ORS 308A.703)
- 30 Forestland (ORS 308A.703)
- 31 Small Tract Forestland (STF) (ORS 308A.703)
- 32 Open Space (ORS 308.770)
- 33
- 34 Historic Property (ORS 358.525)
- 35 Other_
- 36 Late Filing Fee County Only (ORS 308.302)
- 37 Roll Corrections (ORS 311.206), including omitted property/other roll corrections, but excluding roll corrections under ORS 311.208.
- 38 TOTAL ADDITIONAL TAXES/PENALTIES (lines 29 thru 37)
- 39 TOTAL TO BE RECEIVED (line 28 plus line 38)

40 Percentage Schedule (ORS 311.390)

Permanent	Local Option	UR Special Levy	Bonds	
Inside M5 Limit	Inside M5 Limit	Inside M5 Limit	Outside M5 Limit	TOTAL
-		_		-
	-			-
		-		-
		-		-
			-	-
-	-	-	-	-

340526100

Multnomah ESD (8)

Multnomah-Clackamas

-	-	-	-	-
-	-	-	-	-

384,468,126
-
-
-
384,468,126

0.4576	-	_	_	0.4576
175,932.61	-	-	-	175,932.61
-	-	-	-	-
			·	
-	-	-	-	-
(3,923.69)	-	-	-	(3,923.69)
172,008.92	-	-	-	172,008.92
172,008.91	-	-	-	172,008.91
(0.01)	-	-	-	(0.01)
(581.21)	-	-		(581.21)
171,427.70	-	-	-	171,427.70

				-
				-
				-
				-
				-
				-
				-
				-
				-
				-
171,427.70	-	-	-	171,427.70

Tax Year 2020-21

NOTE: Where urban renewal increment value impacts the district, report any reduced rate levies on a separate table 4a. **County: Washington**

- 340505000 1 Taxing District Code NW Regional ESD (9) 2 Taxing District Name (Co. No.) 3 Counties in which District lies Multnomah-Clackamas-Columbia-Clatsop-Tillamook-Yamhill "Gap" Bonds or Permanent Local Option **UR Special Levy** Bonds 4 Levy Approved Before or After 10/6/01 Inside M5 Limit Inside M5 Limit Inside M5 Limit **Outside M5 Limit** Ad Valorem Tax Levies 5 Permanent Levy (if dollar amount) 6 Local Option Levy (if dollar amount) 7 "GAP" Bond Levy 8 Urban Renewal Special Levy 9 Bond Levy 10 TOTAL DOLLAR LEVY (add lines 5 thru 9) Adjustments 11 Amount Raised in Other Counties 12 NET DOLLAR LEVY FOR TAX RATE (line 10 minus line 11) Taxable Property Value (if an urban renewal plan is involved, report reduced rate levies separately) 13 Total Assessed Value 70,524,044,771 Add: Non-Profit Housing Value 14 Add: Fish and Wildlife Value 15 Subtract: Urban Renewal Increment (amt. used only) 16 17 VALUE TO COMPUTE THE TAX RATE 69,259,208,814 **Tax Computations** 18 Tax Rate (for dollar levies, line 12 divided by line 17) 0.1538 19 Amount Tax Rate Will Raise (line 17 times line 18) 10,652,066.32 20 Truncation Loss (for dollar levies only) (line 19 minus line 12) 21 Total Timber Offset Amount (county district only) 22 Timber Tax Rate (line 21 divided by line 17) 23 Billing Rate (line 18 minus line 22) 24 Calculated Tax for Extension for District (line 23 x line 17) 24a Gain from UR Division of Tax Rate Truncation 24b Gain or Loss from UR Division of Tax Across Counties
- 24c Net Tax for Extension (19+24a+24b)
- 25 Actual Tax Extended for District
- 26 District's Gain/Loss from Individual Extension (25 24c)
- 27 District's Compression Loss (enter as a negative number)
- 28 DISTRICT TAXES IMPOSED (line 24c+line 26+line 27)

Additional Taxes/Penalties

- 29 Farmland (ORS 308A.703)
- 30 Forestland (ORS 308A.703)
- 31 Small Tract Forestland (STF) (ORS 308A.703)
- 32 Open Space (ORS 308.770)
- 33
- 34 Historic Property (ORS 358.525)
- 35 Other_
- 36 Late Filing Fee County Only (ORS 308.302)
- 37 Roll Corrections (ORS 311.206), including omitted property/other roll corrections, but excluding roll corrections under ORS 311.208.
- 38 TOTAL ADDITIONAL TAXES/PENALTIES (lines 29 thru 37)
- 39 TOTAL TO BE RECEIVED (line 28 plus line 38)

40 Percentage Schedule (ORS 311.390)

3,187.56	-	-	-	3,187.56
2.90	-	-	-	2.90
10,655,256.78	-	-	-	10,655,256.78
10,655,686.19	-	-	-	10,655,686.19
429.41	-	-	-	429.41
(58,790.87)	-	-		(58,790.87)
10,596,895.32	-	-	-	10,596,895.32
				16,940.09
				2,890.65
				70.25
				-
				-
				_

10,596,895.32

0.008446760553

10,625,970.65

9,174.34

29,075.33

TOTAL

1,264,835,957

10,652,066.32

Tax Year 2020-21

NOTE: Where urban renewal increment value impacts the district, report any reduced rate levies on a separate table 4a. **County: Washington**

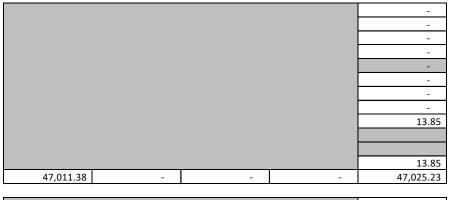
- 340527000 1 Taxing District Code Willamette ESD (10) 2 Taxing District Name (Co. No.) 3 Counties in which District lies Clackamas-Tillamook-Yamhill-Polk-Marion-Benton-Linn "Gap" Bonds or Permanent Local Option **UR Special Levy** Bonds 4 Levy Approved Before or After 10/6/01 Inside M5 Limit Inside M5 Limit Inside M5 Limit **Outside M5 Limit** Ad Valorem Tax Levies 5 Permanent Levy (if dollar amount) 6 Local Option Levy (if dollar amount) 7 "GAP" Bond Levy 8 Urban Renewal Special Levy 9 Bond Levy 10 TOTAL DOLLAR LEVY (add lines 5 thru 9) Adjustments 11 Amount Raised in Other Counties 12 NET DOLLAR LEVY FOR TAX RATE (line 10 minus line 11) Taxable Property Value (if an urban renewal plan is involved, report reduced rate levies separately) 13 Total Assessed Value Add: Non-Profit Housing Value 14 Add: Fish and Wildlife Value 15 Subtract: Urban Renewal Increment (amt. used only) 16 17 VALUE TO COMPUTE THE TAX RATE **Tax Computations** 0 2067 18 Tax Rate (for dollar levies, line 12 divided by line 17) 19 Amount Tax Rate Will Raise (line 17 times line 18) 20 Truncation Loss (for dollar levies only) (line 19 minus line 12) 21 Total Timber Offset Amount (county district only) 22 Timber Tax Rate (line 21 divided by line 17) 23 Billing Rate (line 18 minus line 22) 24 Calculated Tax for Extension for District (line 23 x line 17)
- 24a Gain from UR Division of Tax Rate Truncation
- 24b Gain or Loss from UR Division of Tax Across Counties
- 24c Net Tax for Extension (19+24a+24b)
- 25 Actual Tax Extended for District
- 26 District's Gain/Loss from Individual Extension (25 24c)
- 27 District's Compression Loss (enter as a negative number)
- 28 **DISTRICT TAXES IMPOSED** (line 24c+line 26+line 27)

Additional Taxes/Penalties

- 29 Farmland (ORS 308A.703)
- 30 Forestland (ORS 308A.703)
- 31 Small Tract Forestland (STF) (ORS 308A.703)
- 32 Open Space (ORS 308.770)
- 33
- 34 Historic Property (ORS 358.525)
- 35 Other_
- 36 Late Filing Fee County Only (ORS 308.302)
- 37 Roll Corrections (ORS 311.206), including omitted property/other roll corrections, but excluding roll corrections under ORS 311.208.
- 38 TOTAL ADDITIONAL TAXES/PENALTIES (lines 29 thru 37)
- 39 TOTAL TO BE RECEIVED (line 28 plus line 38)

40 Percentage Schedule (ORS 311.390)

47,119.83 - - 47,119.83 - - - - - - - - - - - - - - - - - - - - - - - - - 47,119.83 - - - - 47,119.83 - - 47,119.83 - 0.06 - - 0.00 - 0.00 (108.51) - - 0.00 -					
- -	0.2967	-	-	-	0.2967
- -	47,119.83	-	-	-	47,119.83
- - - - - - - - - 47,119.83 - - 47,119.83 - 47,119.83 - 47,119.83 - 47,119.83 - 47,119.83 - 47,119.83 - 47,119.83 - 0.00 - 0.00 - 0.00 - 0.00 - 0.00 - 0.00 - 0.00 - 0.00 - 0.00 - 0.00 - 0.00 - 0.00 - 0.00 - 0.00 - 0.00 - 0.00 - - 0.00 - - 0.00 - - 0.00 - - 0.00 - - 0.00 - - 0.00 - - 0.00 - - 0.00 - - - 0.00 - - - 0.00 - - - - - 0.00 - - - - <	-	-	-	-	-
- - - - 47,119.83 - - - 47,119.83 47,119.89 - - 47,119.83 0.06 - - 0.06 (108.51) - - (108.51)					
- - - - 47,119.83 - - - 47,119.83 47,119.89 - - 47,119.83 0.06 - - 0.06 (108.51) - - (108.51)					
- - - - - - - - - 47,119.83 - - 47,119.83 - 47,119.83 - 47,119.83 - 47,119.83 - 47,119.83 - 47,119.83 - 47,119.83 - 0.00 - 0.00 - 0.00 - 0.00 - 0.00 - 0.00 - 0.00 - 0.00 - 0.00 - 0.00 - 0.00 - 0.00 - 0.00 - 0.00 - 0.00 - 0.00 - - 0.00 - - 0.00 - - 0.00 - - 0.00 - - 0.00 - - 0.00 - - 0.00 - - 0.00 - - - 0.00 - - - 0.00 - - - - - 0.00 - - - - <					
- - - - - - - - - 47,119.83 - - 47,119.83 - 47,119.83 - 47,119.83 - 47,119.83 - 47,119.83 - 47,119.83 - 47,119.83 - 0.00 - 0.00 - 0.00 - 0.00 - 0.00 - 0.00 - 0.00 - 0.00 - 0.00 - 0.00 - 0.00 - 0.00 - 0.00 - 0.00 - 0.00 - 0.00 - - 0.00 - - 0.00 - - 0.00 - - 0.00 - - 0.00 - - 0.00 - - 0.00 - - 0.00 - - - 0.00 - - - 0.00 - - - - - 0.00 - - - - <					
47,119.83 - - 47,119.83 47,119.89 - - 47,119.83 0.06 - - 47,119.83 (108.51) - - 0.06	-	-	-	-	-
47,119.89 - - 47,119.89 0.06 - - 0.00 (108.51) - - (108.52)	-	-	-	-	-
0.06 - - 0.06 (108.51) - - (108.52)	47,119.83	-	-	-	47,119.83
(108.51) (108.52	47,119.89	-	-	-	47,119.89
	0.06	-	-	-	0.06
47,011.38 47,011.38	(108.51)	-	-		(108.51)
	47,011.38	-	-	-	47,011.38



0.000037381137

TOTAL

158,813,058

158,813,058

Tax Year 2020-21

NOTE: Where urban renewal increment value impacts the district, report any reduced rate levies on a separate table 4a. **County: Washington**

1 Taxing District Code

2 Taxing District Name (Co. No.) 3 Counties in which District lies

Ad Valorem Tax Levies 5 Permanent Levy (if dollar amount)

- 340411000 **Banks School District (13)** "Gap" Bonds or Permanent Local Option UR Special Levy Bonds 4 Levy Approved Before or After 10/6/01 Inside M5 Limit Inside M5 Limit Inside M5 Limit **Outside M5 Limit** TOTAL 6 Local Option Levy (if dollar amount) 10 TOTAL DOLLAR LEVY (add lines 5 thru 9)

Adjustments

7 "GAP" Bond Levy 8 Urban Renewal Special Levy

9 Bond Levy

11 Amount Raised in Other Counties 12 NET DOLLAR LEVY FOR TAX RATE (line 10 minus line 11)

Taxable Property Value (if an urban renewal plan is involved, report reduced rate levies separately)

- 13 Total Assessed Value
- Add: Non-Profit Housing Value 14
- Add: Fish and Wildlife Value 15
- Subtract: Urban Renewal Increment (amt. used only) 16
- 17 VALUE TO COMPUTE THE TAX RATE

Tax Computations

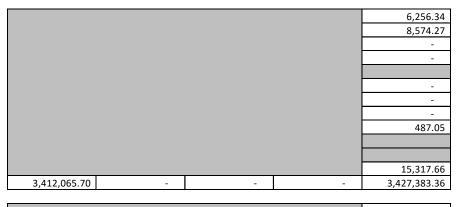
- 18 Tax Rate (for dollar levies, line 12 divided by line 17)
- 19 Amount Tax Rate Will Raise (line 17 times line 18)
- 20 Truncation Loss (for dollar levies only) (line 19 minus line 12)
- 21 Total Timber Offset Amount (county district only)
- 22 Timber Tax Rate (line 21 divided by line 17)
- 23 Billing Rate (line 18 minus line 22)
- 24 Calculated Tax for Extension for District (line 23 x line 17)
- 24a Gain from UR Division of Tax Rate Truncation
- 24b Gain or Loss from UR Division of Tax Across Counties
- 24c Net Tax for Extension (19+24a+24b)
- 25 Actual Tax Extended for District
- 26 District's Gain/Loss from Individual Extension (25 24c)
- 27 District's Compression Loss (enter as a negative number)
- 28 DISTRICT TAXES IMPOSED (line 24c+line 26+line 27)

Additional Taxes/Penalties

- 29 Farmland (ORS 308A.703)
- 30 Forestland (ORS 308A.703)
- 31 Small Tract Forestland (STF) (ORS 308A.703)
- 32 Open Space (ORS 308.770)
- 33
- 34 Historic Property (ORS 358.525)
- 35 Other_
- 36 Late Filing Fee County Only (ORS 308.302)
- 37 Roll Corrections (ORS 311.206), including omitted property/other roll corrections, but excluding roll corrections under ORS 311.208.
- 38 TOTAL ADDITIONAL TAXES/PENALTIES (lines 29 thru 37)
- 39 TOTAL TO BE RECEIVED (line 28 plus line 38)

40 Percentage Schedule (ORS 311.390)

5.0152	-	-	-	5.0152
3,433,364.33	-	-	-	3,433,364.33
-	-	-	-	-
13.30	-	-	-	13.30
-	-	-	-	-
3,433,377.63	-	-	-	3,433,377.63
3,433,540.10	-	-	-	3,433,540.10
162.47	-	-	-	162.47
(21,474.40)	-	-		(21,474.40)
3,412,065.70	-	-	-	3,412,065.70



0.002724483957

690,049,005

5,457,297

684,591,708

Tax Year 2020-21

NOTE: Where urban renewal increment value impacts the district, report any reduced rate levies on a separate table 4a. **County: Washington**

- 1 Taxing District Code
- 2 Taxing District Name (Co. No.)
- 3 Counties in which District lies
- 4 Levy Approved <u>Before</u> or <u>After</u> 10/6/01

Ad Valorem Tax Levies

- 5 Permanent Levy (if dollar amount)
- 6 Local Option Levy (if dollar amount)
- 7 "GAP" Bond Levy
- 8 Urban Renewal Special Levy

9 Bond Levy

10 TOTAL DOLLAR LEVY (add lines 5 thru 9)

Adjustments

- 11 Amount Raised in Other Counties
- 12 NET DOLLAR LEVY FOR TAX RATE (line 10 minus line 11)

Taxable Property Value (if an urban renewal plan is involved, report reduced rate levies separately)

- 13 Total Assessed Value
- 14 Add: Non-Profit Housing Value
- 15 Add: Fish and Wildlife Value
- 16 Subtract: Urban Renewal Increment (amt. used only)
- 17 VALUE TO COMPUTE THE TAX RATE

Tax Computations

- 18 Tax Rate (for dollar levies, line 12 divided by line 17)
- 19 Amount Tax Rate Will Raise (line 17 times line 18)
- 20 Truncation Loss (for dollar levies only) (line 19 minus line 12)
- 21 Total Timber Offset Amount (county district only)
- 22 Timber Tax Rate (line 21 divided by line 17)
- 23 Billing Rate (line 18 minus line 22)
- 24 Calculated Tax for Extension for District (line 23 x line 17)
- 24a Gain from UR Division of Tax Rate Truncation
- 24b Gain or Loss from UR Division of Tax Across Counties
- 24c Net Tax for Extension (19+24a+24b)
- 25 Actual Tax Extended for District
- 26 District's Gain/Loss from Individual Extension (25 24c)
- 27 District's Compression Loss (enter as a negative number)
- 28 **DISTRICT TAXES IMPOSED** (line 24c+line 26+line 27)

Additional Taxes/Penalties

- 29 Farmland (ORS 308A.703)
- 30 Forestland (ORS 308A.703)
- 31 Small Tract Forestland (STF) (ORS 308A.703)
- 32 Open Space (ORS 308.770)
- 33
- 34 Historic Property (ORS 358.525)
- 35 Other_
- 36 Late Filing Fee County Only (ORS 308.302)
- 37 Roll Corrections (ORS 311.206), including omitted property/other roll corrections, but excluding roll corrections under ORS 311.208.
- 38 TOTAL ADDITIONAL TAXES/PENALTIES (lines 29 thru 37)
- 39 TOTAL TO BE RECEIVED (line 28 plus line 38)

40 Percentage Schedule (ORS 311.390)


340411000	
Banks School District - After (155)	

		"Gap" Bonds or		
Permanent	Local Option	UR Special Levy	Bonds	
			AFTER	
Inside M5 Limit	Inside M5 Limit	Inside M5 Limit	Outside M5 Limit	TOTAL
-				-
	-			-
		-		-
		-		-
			1,279,853.00	1,279,853.00
-	-	-	1,279,853.00	1,279,853.00

-	-	-	-	-
-	-	-	1,279,853.00	1,279,853.00

690,049,005
-
-
-
690,049,005

-	-	-	1.8547	1.8547
-	-	-	1,279,833.89	1,279,833.89
-	-	-	19.11	19.11
-	-	-	-	-
-	-	-	-	-
-	-	-	1,279,833.89	1,279,833.89
-	-	-	1,279,834.27	1,279,834.27
-	-	-	0.38	0.38
-	-	-		-
-	-	_	1,279,834.27	1,279,834.27



Tax Year 2020-21

NOTE: Where urban renewal increment value impacts the district, report any reduced rate levies on a separate table 4a. **County: Washington**

- 1 Taxing District Code
- 340416000 **Beaverton School District (19)** 2 Taxing District Name (Co. No.) 3 Counties in which District lies Multnomah "Gap" Bonds or Permanent Local Option **UR Special Levy** Bonds Inside M5 Limit Inside M5 Limit Inside M5 Limit **Outside M5 Limit** TOTAL 4,558,567.00 4,558,567.00 4,558,567.00 4,558,567.00 15,473.16 15,473.16 4,543,093.84 4,543,093.84
 - 33,241,403,017 336,170,047 32,905,232,970

4.6930	-	-	0.1380	4.8310
154,424,258.33	-	-	4,540,922.15	158,965,180.48
-	-	-	2,171.69	2,171.69
763.98	-	-	621.57	1,385.55
-	-	-	-	-
154,425,022.31	-	-	4,541,543.72	158,966,566.03
154,425,021.60	-	-	4,541,545.89	158,966,567.49
(0.71)	-	-	2.17	1.46
(232,281.46)	-	-		(232,281.46)
154,192,740.14	-	-	4,541,545.89	158,734,286.03

			37,704.58
			43,882.18
			-
			-
			-
			-
			-
			24,339.01
			105,925.77
154,192,740.14 -	-	4,541,545.89	158,840,211.80

0.126264722488

4 Levy Approved Before or After 10/6/01

Ad Valorem Tax Levies

- 5 Permanent Levy (if dollar amount)
- 6 Local Option Levy (if dollar amount)
- 7 "GAP" Bond Levy
- 8 Urban Renewal Special Levy
- 9 Bond Levy
- 10 TOTAL DOLLAR LEVY (add lines 5 thru 9)

Adjustments

11	Amount Raised in Other Counties	

12 NET DOLLAR LEVY FOR TAX RATE (line 10 minus line 11)

Taxable Property Value (if an urban renewal plan is involved, report reduced rate levies separately)

- 13 Total Assessed Value
- Add: Non-Profit Housing Value 14
- Add: Fish and Wildlife Value 15
- Subtract: Urban Renewal Increment (amt. used only) 16
- 17 VALUE TO COMPUTE THE TAX RATE

Tax Computations

- 18 Tax Rate (for dollar levies, line 12 divided by line 17)
- 19 Amount Tax Rate Will Raise (line 17 times line 18)
- 20 Truncation Loss (for dollar levies only) (line 19 minus line 12)
- 21 Total Timber Offset Amount (county district only)
- 22 Timber Tax Rate (line 21 divided by line 17)
- 23 Billing Rate (line 18 minus line 22)
- 24 Calculated Tax for Extension for District (line 23 x line 17)
- 24a Gain from UR Division of Tax Rate Truncation
- 24b Gain or Loss from UR Division of Tax Across Counties
- 24c Net Tax for Extension (19+24a+24b)
- 25 Actual Tax Extended for District
- 26 District's Gain/Loss from Individual Extension (25 24c)
- 27 District's Compression Loss (enter as a negative number)
- 28 DISTRICT TAXES IMPOSED (line 24c+line 26+line 27)

Additional Taxes/Penalties

- 29 Farmland (ORS 308A.703)
- 30 Forestland (ORS 308A.703)
- 31 Small Tract Forestland (STF) (ORS 308A.703)
- 32 Open Space (ORS 308.770)
- 33
- 34 Historic Property (ORS 358.525)
- 35 Other_
- 36 Late Filing Fee County Only (ORS 308.302)
- 37 Roll Corrections (ORS 311.206), including omitted property/other roll corrections, but excluding roll corrections under ORS 311.208.
- 38 TOTAL ADDITIONAL TAXES/PENALTIES (lines 29 thru 37)
- 39 TOTAL TO BE RECEIVED (line 28 plus line 38)

40 Percentage Schedule (ORS 311.390)

Tax Year 2020-21

NOTE: Where urban renewal increment value impacts the district, report any reduced rate levies on a separate table 4a. **County: Washington**

- 1 Taxing District Code
- 2 Taxing District Name (Co. No.)
- 3 Counties in which District lies
- 4 Levy Approved Before or After 10/6/01

Ad Valorem Tax Levies

- 5 Permanent Levy (if dollar amount)
- 6 Local Option Levy (if dollar amount)
- 7 "GAP" Bond Levy
- 8 Urban Renewal Special Levy
- 9 Bond Levy
- 10 TOTAL DOLLAR LEVY (add lines 5 thru 9)

Adjustments

- 11 Amount Raised in Other Counties
- 12 NET DOLLAR LEVY FOR TAX RATE (line 10 minus line 11)

Taxable Property Value (if an urban renewal plan is involved, report reduced rate levies separately)

- 13 Total Assessed Value
- Add: Non-Profit Housing Value 14
- Add: Fish and Wildlife Value 15
- Subtract: Urban Renewal Increment (amt. used only) 16
- 17 VALUE TO COMPUTE THE TAX RATE

Tax Computations

- 18 Tax Rate (for dollar levies, line 12 divided by line 17)
- 19 Amount Tax Rate Will Raise (line 17 times line 18)
- 20 Truncation Loss (for dollar levies only) (line 19 minus line 12)
- 21 Total Timber Offset Amount (county district only)
- 22 Timber Tax Rate (line 21 divided by line 17)
- 23 Billing Rate (line 18 minus line 22)
- 24 Calculated Tax for Extension for District (line 23 x line 17)
- 24a Gain from UR Division of Tax Rate Truncation
- 24b Gain or Loss from UR Division of Tax Across Counties
- 24c Net Tax for Extension (19+24a+24b)
- 25 Actual Tax Extended for District
- 26 District's Gain/Loss from Individual Extension (25 24c)
- 27 District's Compression Loss (enter as a negative number)
- 28 DISTRICT TAXES IMPOSED (line 24c+line 26+line 27)

Additional Taxes/Penalties

- 29 Farmland (ORS 308A.703)
- 30 Forestland (ORS 308A.703)
- 31 Small Tract Forestland (STF) (ORS 308A.703)
- 32 Open Space (ORS 308.770)
- 33
- 34 Historic Property (ORS 358.525)
- 35 Other_
- 36 Late Filing Fee County Only (ORS 308.302)
- 37 Roll Corrections (ORS 311.206), including omitted property/other roll corrections, but excluding roll corrections under ORS 311.208.
- 38 TOTAL ADDITIONAL TAXES/PENALTIES (lines 29 thru 37)
- 39 TOTAL TO BE RECEIVED (line 28 plus line 38)

40 Percentage Schedule (ORS 311.390)

		"Gap" Bonds or		
Permanent	Local Option	UR Special Levy	Bonds	
	AFTER		AFTER	
Inside M5 Limit	Inside M5 Limit	Inside M5 Limit	Outside M5 Limit	TOTAL
-				-
	-			-
		-		-
		-		-
			64,862,808.00	64,862,808.00
-	-	-	64,862,808.00	64,862,808.00

340416000

Beaverton School District - After (106)

Multnomah

-	-	-	217,945.06	217,945.06
-	-	-	64,644,862.94	64,644,862.94

33,241,403,017
-
-
-
33,241,403,017

-	1.2500	-	1.9447	3.1947
-	41,551,753.77	-	64,644,556.45	106,196,310.22
-	-	-	306.49	306.49
-	-	-	-	-
-	-	-	-	-
-	41,551,753.77	-	64,644,556.45	106,196,310.22
-	41,551,861.12	-	64,644,557.27	106,196,418.39
-	107.35	-	0.82	108.17
-	(4,858,393.54)	-		(4,858,393.54)
-	36,693,467.58	-	64,644,557.27	101,338,024.85

				25,715.97
				29,018.92
				-
				-
				-
				-
				-
				16,457.72
				71,192.61
-	36,693,467.58	-	64,644,557.27	101,409,217.46

33,241,403,017
-
-
-
33,241,403,017

Tax Year 2020-21

NOTE: Where urban renewal increment value impacts the district, report any reduced rate levies on a separate table 4a. **County: Washington**

- 1 Taxing District Code
- 2 Taxing District Name (Co. No.)3 Counties in which District lies
- 4 Levy Approved <u>Before</u> or <u>After</u> 10/6/01

Ad Valorem Tax Levies

- 5 Permanent Levy (if dollar amount)
- 6 Local Option Levy (if dollar amount)
- 7 "GAP" Bond Levy
- 8 Urban Renewal Special Levy
- 9 Bond Levy
- 10 TOTAL DOLLAR LEVY (add lines 5 thru 9)

Adjustments

- 11 Amount Raised in Other Counties
- 12 NET DOLLAR LEVY FOR TAX RATE (line 10 minus line 11)

Taxable Property Value (if an urban renewal plan is involved, report reduced rate levies separately)

- 13 Total Assessed Value
- 14 Add: Non-Profit Housing Value
- 15 Add: Fish and Wildlife Value
- 16 Subtract: Urban Renewal Increment (amt. used only)
- 17 VALUE TO COMPUTE THE TAX RATE

Tax Computations

- 18 Tax Rate (for dollar levies, line 12 divided by line 17)
- 19 Amount Tax Rate Will Raise (line 17 times line 18)
- 20 $\,$ Truncation Loss (for dollar levies only) (line 19 minus line 12) $\,$
- 21 Total Timber Offset Amount (county district only)
- 22 Timber Tax Rate (line 21 divided by line 17)
- 23 Billing Rate (line 18 minus line 22)
- 24 Calculated Tax for Extension for District (line 23 x line 17)
- 24a Gain from UR Division of Tax Rate Truncation
- 24b Gain or Loss from UR Division of Tax Across Counties
- 24c Net Tax for Extension (19+24a+24b)
- 25 Actual Tax Extended for District
- 26 District's Gain/Loss from Individual Extension (25 24c)
- 27 District's Compression Loss (enter as a negative number)
- 28 **DISTRICT TAXES IMPOSED** (line 24c+line 26+line 27)

Additional Taxes/Penalties

- 29 Farmland (ORS 308A.703)
- 30 Forestland (ORS 308A.703)
- 31 Small Tract Forestland (STF) (ORS 308A.703)
- 32 Open Space (ORS 308.770)
- 33
- 34 Historic Property (ORS 358.525)
- 35 Other_
- 36 Late Filing Fee County Only (ORS 308.302)
- 37 Roll Corrections (ORS 311.206), including omitted property/other roll corrections, but excluding roll corrections under ORS 311.208.
- 38 TOTAL ADDITIONAL TAXES/PENALTIES (lines 29 thru 37)
- 39 TOTAL TO BE RECEIVED (line 28 plus line 38)

40 Percentage Schedule (ORS 311.390)

340412000	
Forest Grove School District (14)	

 "Gap" Bonds or

 Permanent
 Local Option
 UR Special Levy
 Bonds

 Inside M5 Limit
 Inside M5 Limit
 Outside M5 Limit
 TOTAL

 3,770,853.00
 3,770,853.00

 3,770,853.00
 3,770,853.00

-	-	-	-	-
-	-	-	3,770,853.00	3,770,853.00

2,948,252,752
-
-
43,803,873
2,904,448,879

4.9142	-	-	1.2983	6.2125
14,273,042.68	-	-	3,770,845.98	18,043,888.66
-	-	-	7.02	7.02
		-		
151.63	-	-	141.65	293.28
-	-	-	-	-
14,273,194.31	-	-	3,770,987.63	18,044,181.94
14,273,194.20	-	-	3,770,987.54	18,044,181.74
(0.11)	-	-	(0.09)	(0.20)
(71,816.78)	-	-		(71,816.78)
14,201,377.42	-	-	3,770,987.54	17,972,364.96

				11,984.87
				1,416.46
				111.10
				-
				-
				-
				-
				27,440.53
				40,952.96
14,201,377.42	-	-	3,770,987.54	18,013,317.92

Tax Year 2020-21

NOTE: Where urban renewal increment value impacts the district, report any reduced rate levies on a separate table 4a. **County: Washington**

- 1 Taxing District Code
- 2 Taxing District Name (Co. No.) 3 Counties in which District lies
- 4 Levy Approved Before or After 10/6/01

Ad Valorem Tax Levies

- 5 Permanent Levy (if dollar amount)
- 6 Local Option Levy (if dollar amount)
- 7 "GAP" Bond Levy
- 8 Urban Renewal Special Levy

9 Bond Levy

10 TOTAL DOLLAR LEVY (add lines 5 thru 9)

Adjustments

- 11 Amount Raised in Other Counties
- 12 NET DOLLAR LEVY FOR TAX RATE (line 10 minus line 11)

Taxable Property Value (if an urban renewal plan is involved, report reduced rate levies separately)

- 13 Total Assessed Value
- Add: Non-Profit Housing Value 14
- Add: Fish and Wildlife Value 15
- Subtract: Urban Renewal Increment (amt. used only) 16
- 17 VALUE TO COMPUTE THE TAX RATE

Tax Computations

- 18 Tax Rate (for dollar levies, line 12 divided by line 17)
- 19 Amount Tax Rate Will Raise (line 17 times line 18)
- 20 Truncation Loss (for dollar levies only) (line 19 minus line 12)
- 21 Total Timber Offset Amount (county district only)
- 22 Timber Tax Rate (line 21 divided by line 17)
- 23 Billing Rate (line 18 minus line 22)
- 24 Calculated Tax for Extension for District (line 23 x line 17)
- 24a Gain from UR Division of Tax Rate Truncation
- 24b Gain or Loss from UR Division of Tax Across Counties
- 24c Net Tax for Extension (19+24a+24b)
- 25 Actual Tax Extended for District
- 26 District's Gain/Loss from Individual Extension (25 24c)
- 27 District's Compression Loss (enter as a negative number)
- 28 DISTRICT TAXES IMPOSED (line 24c+line 26+line 27)

Additional Taxes/Penalties

- 29 Farmland (ORS 308A.703)
- 30 Forestland (ORS 308A.703)
- 31 Small Tract Forestland (STF) (ORS 308A.703)
- 32 Open Space (ORS 308.770)
- 33
- 34 Historic Property (ORS 358.525)
- 35 Other_
- 36 Late Filing Fee County Only (ORS 308.302)
- 37 Roll Corrections (ORS 311.206), including omitted property/other roll corrections, but excluding roll corrections under ORS 311.208.
- 38 TOTAL ADDITIONAL TAXES/PENALTIES (lines 29 thru 37)
- 39 TOTAL TO BE RECEIVED (line 28 plus line 38)

40 Percentage Schedule (ORS 311.390)

Forest Grove School District - After (143)	

		"Gap" Bonds or		
Permanent	Local Option	UR Special Levy	Bonds	
			AFTER	
Inside M5 Limit	Inside M5 Limit	Inside M5 Limit	Outside M5 Limit	TOTAL
-		_		-
	-			-
		-		-
		-		-
			3,845,851.00	3,845,851.00

3,845,851.00

3,845,851.00

-	-	-	-	-
-	-	-	3,845,851.00	3,845,851.00

2,948,252,752
-
-
-
2,948,252,752

-	-	-	1.3044	1.3044
-	-	-	3,845,700.89	3,845,700.89
-	-	-	150.11	150.11
-	-	-	-	-
-	-	-	-	-
-	-	-	3,845,700.89	3,845,700.89
-	-	-	3,845,701.75	3,845,701.75
-	-	-	0.86	0.86
-	-	-		-
-	-	-	3,845,701.75	3,845,701.75

				2,519.10
				297.41
				23.33
				-
				-
				-
				-
				5,827.79
				8,667.63
-	-	-	3,845,701.75	3,854,369.38

0.003063902236

340412000

Tax Year 2020-21

NOTE: Where urban renewal increment value impacts the district, report any reduced rate levies on a separate table 4a. **County: Washington**

- 1 Taxing District Code
- Gaston School District (27) 2 Taxing District Name (Co. No.) 3 Counties in which District lies Yamhill "Gap" Bonds or Permanent Local Option **UR Special Levy** Bonds 4 Levy Approved Before or After 10/6/01 Inside M5 Limit Inside M5 Limit Inside M5 Limit **Outside M5 Limit** TOTAL Ad Valorem Tax Levies 5 Permanent Levy (if dollar amount) 6 Local Option Levy (if dollar amount) 7 "GAP" Bond Levy 8 Urban Renewal Special Levy 9 Bond Levy 553,000.00 553,000.00 553,000.00 10 TOTAL DOLLAR LEVY (add lines 5 thru 9) 553,000.00 Adjustments 103,708.84 103,708.84 11 Amount Raised in Other Counties 449,291.16 12 NET DOLLAR LEVY FOR TAX RATE (line 10 minus line 11) 449,291.16

Taxable Property Value (if an urban renewal plan is involved, report reduced rate levies separately)

- 13 Total Assessed Value
- 14 Add: Non-Profit Housing Value
- 15 Add: Fish and Wildlife Value
- 16 Subtract: Urban Renewal Increment (amt. used only)
- $17\$ Value to compute the tax rate

Tax Computations

- 18 Tax Rate (for dollar levies, line 12 divided by line 17)
- 19 Amount Tax Rate Will Raise (line 17 times line 18)
- 20 $\,$ Truncation Loss (for dollar levies only) (line 19 minus line 12) $\,$
- 21 Total Timber Offset Amount (county district only)
- 22 Timber Tax Rate (line 21 divided by line 17)
- 23 Billing Rate (line 18 minus line 22)
- 24 Calculated Tax for Extension for District (line 23×10^{-1})
- 24a Gain from UR Division of Tax Rate Truncation
- 24b Gain or Loss from UR Division of Tax Across Counties
- 24c Net Tax for Extension (19 + 24a + 24b)
- 25 Actual Tax Extended for District
- 26 District's Gain/Loss from Individual Extension (25 24c)
- 27 District's Compression Loss (enter as a negative number)
- 28 **DISTRICT TAXES IMPOSED** (line 24c+line 26+line 27)

Additional Taxes/Penalties

- 29 Farmland (ORS 308A.703)
- 30 Forestland (ORS 308A.703)
- 31 Small Tract Forestland (STF) (ORS 308A.703)
- 32 Open Space (ORS 308.770)
- 33
- 34 Historic Property (ORS 358.525)
- 35 Other_
- 36 Late Filing Fee County Only (ORS 308.302)
- 37 Roll Corrections (ORS 311.206), including omitted property/other roll corrections, but excluding roll corrections under ORS 311.208.
- 38 TOTAL ADDITIONAL TAXES/PENALTIES (lines 29 thru 37)
- 39 TOTAL TO BE RECEIVED (line 28 plus line 38)

40 Percentage Schedule (ORS 311.390)

				227,657,105
5.0494	-	-	1.9735	7.0229
1,149,531.79	-	-	449,281.30	1,598,813.08
-	-	-	9.86	9.86
-	-	-	-	-
-	-	-	-	-
1,149,531.79	-	-	449,281.30	1,598,813.08
1,149,531.76	-	-	449,281.25	1,598,813.01

				2,369.86
				2,467.74
				-
				-
				-
				-
				-
				9.79
				4,847.39
1,141,892.29	-	-	449,281.25	1,596,020.93

0.001268703546

227,657,105

(0.07)

(7,639.47)

1,591,173.54

(0.05)

449,281.25

(0.03)

(7,639.47)

1,141,892.29

y reduced rate levies on a separate table 4a. 340420000

Tax Year 2020-21

NOTE: Where urban renewal increment value impacts the district, report any reduced rate levies on a separate table 4a. **County: Washington**

1 Taxing District Code

2 Taxing District Name (Co. No.)

3 Counties in which District lies

Ad Valorem Tax Levies 5 Permanent Levy (if dollar amount) 6 Local Option Levy (if dollar amount)

7 "GAP" Bond Levy 8 Urban Renewal Special Levy

Adjustments

9 Bond Levy

4 Levy Approved Before or After 10/6/01

10 TOTAL DOLLAR LEVY (add lines 5 thru 9)

340421000 Hillsboro School District (28) Multnomah-Yamhill "Gap" Bonds or Permanent Local Option **UR Special Levy** Bonds Inside M5 Limit Inside M5 Limit Inside M5 Limit **Outside M5 Limit** TOTAL 12 NET DOLLAR LEVY FOR TAX RATE (line 10 minus line 11)

Taxable Property Value (if an urban renewal plan is involved, report reduced rate levies separat

- 13 Total Assessed Value
- Add: Non-Profit Housing Value 14

11 Amount Raised in Other Counties

- Add: Fish and Wildlife Value 15
- Subtract: Urban Renewal Increment (amt. used only) 16
- 17 VALUE TO COMPUTE THE TAX RATE

Tax Computations

- 18 Tax Rate (for dollar levies, line 12 divided by line 17)
- 19 Amount Tax Rate Will Raise (line 17 times line 18)
- 20 Truncation Loss (for dollar levies only) (line 19 minus line 12)
- 21 Total Timber Offset Amount (county district only)
- 22 Timber Tax Rate (line 21 divided by line 17)
- 23 Billing Rate (line 18 minus line 22)
- 24 Calculated Tax for Extension for District (line 23 x line 17)
- 24a Gain from UR Division of Tax Rate Truncation
- 24b Gain or Loss from UR Division of Tax Across Counties
- 24c Net Tax for Extension (19+24a+24b)
- 25 Actual Tax Extended for District
- 26 District's Gain/Loss from Individual Extension (25 24c)
- 27 District's Compression Loss (enter as a negative number)
- 28 DISTRICT TAXES IMPOSED (line 24c+line 26+line 27)

Additional Taxes/Penalties

- 29 Farmland (ORS 308A.703)
- 30 Forestland (ORS 308A.703)
- 31 Small Tract Forestland (STF) (ORS 308A.703)
- 32 Open Space (ORS 308.770)
- 33
- 34 Historic Property (ORS 358.525)
- 35 Other_
- 36 Late Filing Fee County Only (ORS 308.302)
- 37 Roll Corrections (ORS 311.206), including omitted property/other roll corrections, but excluding roll corrections under ORS 311.208.
- 38 TOTAL ADDITIONAL TAXES/PENALTIES (lines 29 thru 37)
- 39 TOTAL TO BE RECEIVED (line 28 plus line 38)

40 Percentage Schedule (ORS 311.390)

4.9749	-	-	-	4.9749
84,297,841.16	-	-	-	84,297,841.16
-	-	-	-	-
982.24	-	-	-	982.24
-	-	-	-	-
84,298,823.40	-	-	-	84,298,823.40
84,303,160.18	-	-	-	84,303,160.18
4,336.78	-	-	-	4,336.78
(969,052.45)	-	-		(969,052.45)
83,334,107.73				83,334,107.73

				430,719.09
				21,921.62
				2,182.62
				-
				-
				-
				-
				207,567.21
				662,390.54
83,334,107.73	-	-	-	83,996,498.27

-	-	-	-	-
-	-	-	-	-

17,506,912,143
-
-
562,281,867
16,944,630,276

				-
				562,281,867
				16,944,630,276
4.9749	-	-	-	4.9749
84,297,841.16	-	-	-	84,297,841.16
-	-	-	-	-
982.24	-	-	-	982.24
-	-	-	-	-

Tax Year 2020-21

NOTE: Where urban renewal increment value impacts the district, report any reduced rate levies on a separate table 4a. **County: Washington**

- 1 Taxing District Code 2 Taxing District Name (Co. No.) 3 Counties in which District lies 4 Levy Approved Before or After 10/6/01 Ad Valorem Tax Levies 5 Permanent Levy (if dollar amount) 6 Local Option Levy (if dollar amount) 7 "GAP" Bond Levy 8 Urban Renewal Special Levy 9 Bond Levy 10 TOTAL DOLLAR LEVY (add lines 5 thru 9) Adjustments 11 Amount Raised in Other Counties 12 NET DOLLAR LEVY FOR TAX RATE (line 10 minus line 11) Taxable Property Value (if an urban renewal plan is involved, report reduced rate levies separately) 13 Total Assessed Value 14 Add: Non-Profit Housing Value Add: Fish and Wildlife Value 15 16 Subtract: Urban Renewal Increment (amt. used only) 17 VALUE TO COMPUTE THE TAX RATE **Tax Computations** 18 Tax Rate (for dollar levies, line 12 divided by line 17) 19 Amount Tax Rate Will Raise (line 17 times line 18) 20 Truncation Loss (for dollar levies only) (line 19 minus line 12) 21 Total Timber Offset Amount (county district only) 22 Timber Tax Rate (line 21 divided by line 17) 23 Billing Rate (line 18 minus line 22) 24 Calculated Tax for Extension for District (line 23 x line 17) 24a Gain from UR Division of Tax Rate Truncation 24b Gain or Loss from UR Division of Tax Across Counties 24c Net Tax for Extension (19+24a+24b) 25 Actual Tax Extended for District 26 District's Gain/Loss from Individual Extension (25 - 24c) 27 District's Compression Loss (enter as a negative number) 28 DISTRICT TAXES IMPOSED (line 24c+line 26+line 27) Additional Taxes/Penalties
- Additional Taxes/Penalties
- 29 Farmland (ORS 308A.703)
- 30 Forestland (ORS 308A.703)
- 31 Small Tract Forestland (STF) (ORS 308A.703)
- 32 Open Space (ORS 308.770)
- 33
- 34 Historic Property (ORS 358.525)
- 35 Other_
- 36 Late Filing Fee County Only (ORS 308.302)
- 37 Roll Corrections (ORS 311.206), including omitted property/other roll corrections, but excluding roll corrections under ORS 311.208.
- 38 TOTAL ADDITIONAL TAXES/PENALTIES (lines 29 thru 37)
- 39 TOTAL TO BE RECEIVED (line 28 plus line 38)

40 Percentage Schedule (ORS 311.390)

Hillsboro School District - After (90)						
	Multnomah-Yamhill					
		"Gap" Bonds or				
Permanent	Local Option	UR Special Levy	Bonds			
			AFTER			
Inside M5 Limit	Inside M5 Limit	Inside M5 Limit	Outside M5 Limit	TOTAL		
-				-		
	-			-		
		-		-		
		-		-		
			23,894,060.00	23,894,060.00		
-	-	-	23,894,060.00	23,894,060.00		
				0.005.4		

340421000

-	-	-	3,985.45	3,985.45
-	-	-	23,890,074.55	23,890,074.55

17,506,912,143
-
-
-
17,506,912,143

			-	
-	-	-	1.3646	1.3646
-	-	-	23,889,932.31	23,889,932.31
-	-	-	142.24	142.24
-	-	-	-	-
-	-	-	-	-
-	-	-	23,889,932.31	23,889,932.31
-	-	-	23,889,932.44	23,889,932.44
-	-	-	0.13	0.13
-	-	-		-
-	-	-	23,889,932.44	23,889,932.44

				123,155.58
				6,222.22
				600.56
				-
				-
				-
				-
				59,232.16
				189,210.52
-	-	-	23,889,932.44	24,079,142.96

Tax Year 2020-21

NOTE: Where urban renewal increment value impacts the district, report any reduced rate levies on a separate table 4a. **County: Washington**

- 1 Taxing District Code
- 2 Taxing District Name (Co. No.)
- 3 Counties in which District lies
- 4 Levy Approved <u>Before</u> or <u>After</u> 10/6/01

Ad Valorem Tax Levies

- 5 Permanent Levy (if dollar amount)
- 6 Local Option Levy (if dollar amount)
- 7 "GAP" Bond Levy
- 8 Urban Renewal Special Levy
- 9 Bond Levy
- 10 TOTAL DOLLAR LEVY (add lines 5 thru 9)

Adjustments

- 11 Amount Raised in Other Counties
- 12 NET DOLLAR LEVY FOR TAX RATE (line 10 minus line 11)

Taxable Property Value (if an urban renewal plan is involved, report reduced rate levies separately)

- 13 Total Assessed Value
- 14 Add: Non-Profit Housing Value
- 15 Add: Fish and Wildlife Value
- 16 Subtract: Urban Renewal Increment (amt. used only)
- 17 VALUE TO COMPUTE THE TAX RATE

Tax Computations

- 18 Tax Rate (for dollar levies, line 12 divided by line 17)
- 19 Amount Tax Rate Will Raise (line 17 times line 18)
- 20 Truncation Loss (for dollar levies only) (line 19 minus line 12)
- 21 Total Timber Offset Amount (county district only)
- 22 Timber Tax Rate (line 21 divided by line 17)
- 23 Billing Rate (line 18 minus line 22)
- 24 Calculated Tax for Extension for District (line 23 x line 17)
- 24a Gain from UR Division of Tax Rate Truncation
- 24b Gain or Loss from UR Division of Tax Across Counties
- 24c Net Tax for Extension (19+24a+24b)
- 25 Actual Tax Extended for District
- 26 District's Gain/Loss from Individual Extension (25 24c)
- 27 District's Compression Loss (enter as a negative number)
- 28 **DISTRICT TAXES IMPOSED** (line 24c+line 26+line 27)

Additional Taxes/Penalties

- 29 Farmland (ORS 308A.703)
- 30 Forestland (ORS 308A.703)
- 31 Small Tract Forestland (STF) (ORS 308A.703)
- 32 Open Space (ORS 308.770)
- 33
- 34 Historic Property (ORS 358.525)
- 35 Other_
- 36 Late Filing Fee County Only (ORS 308.302)
- 37 Roll Corrections (ORS 311.206), including omitted property/other roll corrections, but excluding roll corrections under ORS 311.208.
- 38 TOTAL ADDITIONAL TAXES/PENALTIES (lines 29 thru 37)
- 39 TOTAL TO BE RECEIVED (line 28 plus line 38)

40 Percentage Schedule (ORS 311.390)

Permanent	Local Option	UR Special Levy	Bonds	
			AFTER	
Inside M5 Limit	Inside M5 Limit	Inside M5 Limit	Outside M5 Limit	TOTAL
-				-
	-			-
		-		-
		-		-
			15,965,449.00	15,965,449.00
-	-	-	15,965,449.00	15,965,449.00

Hillsboro School District - Bond - After (138)

Multnomah-Yamhill "Gap" Bonds or

-	-	-	2,660.44	2,660.44
-	-	-	15,962,788.56	15,962,788.56

17,523,653,383
-
-
-
17,523,653,383

-	-	-	0.9109	0.9109
-	-	-	15,962,295.87	15,962,295.87
-	-	-	492.69	492.69
-	-	-	-	-
-	-	-	-	-
-	-	-	15,962,295.87	15,962,295.87
-	-	-	15,962,294.98	15,962,294.98
-	-	-	(0.89)	(0.89)
-	-	-		-
-	-	-	15,962,294.98	15,962,294.98

				82,209.02
				4,153.46
				400.89
				-
				-
				-
				-
				39,538.74
				126,302.11
-	-	-	15,962,294.98	16,088,597.09

0.012789093037

340421100

Tax Year 2020-21

NOTE: Where urban renewal increment value impacts the district, report any reduced rate levies on a separate table 4a. **County: Washington**

- 1 Taxing District Code
- 2 Taxing District Name (Co. No.)
- 3 Counties in which District lies
- 4 Levy Approved Before or After 10/6/01

Ad Valorem Tax Levies

- 5 Permanent Levy (if dollar amount)
- 6 Local Option Levy (if dollar amount)
- 7 "GAP" Bond Levy
- 8 Urban Renewal Special Levy
- 9 Bond Levy
- 10 TOTAL DOLLAR LEVY (add lines 5 thru 9)

Adjustments

- 11 Amount Raised in Other Counties
- 12 NET DOLLAR LEVY FOR TAX RATE (line 10 minus line 11)

Taxable Property Value (if an urban renewal plan is involved, report reduced rate levies separately)

- 13 Total Assessed Value
- Add: Non-Profit Housing Value 14
- Add: Fish and Wildlife Value 15
- Subtract: Urban Renewal Increment (amt. used only) 16
- 17 VALUE TO COMPUTE THE TAX RATE

Tax Computations

- 18 Tax Rate (for dollar levies, line 12 divided by line 17)
- 19 Amount Tax Rate Will Raise (line 17 times line 18)
- 20 Truncation Loss (for dollar levies only) (line 19 minus line 12)
- 21 Total Timber Offset Amount (county district only)
- 22 Timber Tax Rate (line 21 divided by line 17)
- 23 Billing Rate (line 18 minus line 22)
- 24 Calculated Tax for Extension for District (line 23 x line 17)
- 24a Gain from UR Division of Tax Rate Truncation
- 24b Gain or Loss from UR Division of Tax Across Counties
- 24c Net Tax for Extension (19+24a+24b)
- 25 Actual Tax Extended for District
- 26 District's Gain/Loss from Individual Extension (25 24c)
- 27 District's Compression Loss (enter as a negative number)
- 28 DISTRICT TAXES IMPOSED (line 24c+line 26+line 27)

Additional Taxes/Penalties

- 29 Farmland (ORS 308A.703)
- 30 Forestland (ORS 308A.703)
- 31 Small Tract Forestland (STF) (ORS 308A.703)
- 32 Open Space (ORS 308.770)
- 33
- 34 Historic Property (ORS 358.525)
- 35 Other_
- 36 Late Filing Fee County Only (ORS 308.302)
- 37 Roll Corrections (ORS 311.206), including omitted property/other roll corrections, but excluding roll corrections under ORS 311.208.
- 38 TOTAL ADDITIONAL TAXES/PENALTIES (lines 29 thru 37)
- 39 TOTAL TO BE RECEIVED (line 28 plus line 38)

40 Percentage Schedule (ORS 311.390)

		"Gap" Bonds or		
Permanent	Local Option	UR Special Levy	Bonds	
nside M5 Limit	Inside M5 Limit	Inside M5 Limit	Outside M5 Limit	TOTAL
-				-
	-			-
		-		-
		-		-
			8,057,507.00	8,057,507.0
-	-	-	8,057,507.00	8,057,507.0

-	-	-	7,983,245.48	7,983,245.48
-	-	-	74,261.52	74,261.52

80,196,196
-
-
-
80,196,196

4.4707	-	-	0.9259	5.3966
358,533.13	-	-	74,253.66	432,786.79
-	-	-	7.86	7.86
-	-	-	-	-
(3,489.63)	-	-	(721.21)	(4,210.84)
355,043.50	-	-	73,532.45	428,575.95
355,043.56	-	-	73,532.50	428,576.06
0.06	-	-	0.05	0.11
(839.96)	-	-		(839.96)
354,203.60	-	-	73,532.50	427,736.10

				-
				-
				-
				-
				-
				-
				-
				-
				1,852.54
				1,852.54
354,203.60	-	-	73,532.50	429,588.64

0.000341487145

8,057,507.00

340118000 Lake Oswego School District (66)

Multnomah-Clackamas

Tax Year 2020-21

NOTE: Where urban renewal increment value impacts the district, report any reduced rate levies on a separate table 4a. **County: Washington**

Permanent

Local Option

- 1 Taxing District Code
- Taxing District Name (Co. No.)
 Counties in which District lies
- 4 Levy Approved <u>Before</u> or <u>After</u> 10/6/01

Ad Valorem Tax Levies

- 5 Permanent Levy (if dollar amount)
- 6 Local Option Levy (if dollar amount)
- 7 "GAP" Bond Levy
- 8 Urban Renewal Special Levy
- 9 Bond Levy
- 10 TOTAL DOLLAR LEVY (add lines 5 thru 9)

Adjustments

11	Amount Raised in Other Counties	

12 NET DOLLAR LEVY FOR TAX RATE (line 10 minus line 11)

Taxable Property Value (if an urban renewal plan is involved, report reduced rate levies separately)

- 13 Total Assessed Value
- 14 Add: Non-Profit Housing Value
- 15 Add: Fish and Wildlife Value
- 16 Subtract: Urban Renewal Increment (amt. used only)
- 17 VALUE TO COMPUTE THE TAX RATE

Tax Computations

- 18 Tax Rate (for dollar levies, line 12 divided by line 17)
- 19 Amount Tax Rate Will Raise (line 17 times line 18)
- 20 $\,$ Truncation Loss (for dollar levies only) (line 19 minus line 12) $\,$
- 21 Total Timber Offset Amount (county district only)
- 22 Timber Tax Rate (line 21 divided by line 17)
- 23 Billing Rate (line 18 minus line 22)
- 24 Calculated Tax for Extension for District (line 23 x line 17)
- 24a Gain from UR Division of Tax Rate Truncation
- 24b Gain or Loss from UR Division of Tax Across Counties
- 24c Net Tax for Extension (19 + 24a + 24b)
- 25 Actual Tax Extended for District
- 26 District's Gain/Loss from Individual Extension (25 24c)
- 27 District's Compression Loss (enter as a negative number)
- 28 **DISTRICT TAXES IMPOSED** (line 24c+line 26+line 27)

Additional Taxes/Penalties

- 29 Farmland (ORS 308A.703)
- 30 Forestland (ORS 308A.703)
- 31 Small Tract Forestland (STF) (ORS 308A.703)
- 32 Open Space (ORS 308.770)
- 33
- 34 Historic Property (ORS 358.525)
- 35 Other
- 36 Late Filing Fee County Only (ORS 308.302)
- 37 Roll Corrections (ORS 311.206), including omitted property/other roll corrections, but excluding roll corrections under ORS 311.208.
- 38 TOTAL ADDITIONAL TAXES/PENALTIES (lines 29 thru 37)
- 39 TOTAL TO BE RECEIVED (line 28 plus line 38)

40 Percentage Schedule (ORS 311.390)

Inside M5 Limit	Inside M5 Limit	Inside M5 Limit	Outside M5 Limit	TOTAL
-				-
	-			-
		-		-
		-		-
			9,742,493.00	9,742,493.00
-	-	-	9,742,493.00	9,742,493.00
-	-	-	9,654,129.87	9,654,129.87

340118000

Lake Oswego School District - After (135)

Multnomah-Clackamas

UR Special Levy

Bonds


AFTER

88,363.13

88,363.13

80,196,196
-
-
-
80,196,196

-	-	-	1.1018	1.1018
-	-	-	88,360.17	88,360.17
-	-	-	2.96	2.96
-	-	-	-	-
-	-	-	(616.19)	(616.19)
-	-	-	87,743.98	87,743.98
-	-	-	87,743.90	87,743.90
-	-	-	(0.08)	(0.08)
-	-	-		-
-	-	-	87,743.90	87,743.90



Tax Year 2020-21

NOTE: Where urban renewal increment value impacts the district, report any reduced rate levies on a separate table 4a. **County: Washington**

- 1 Taxing District Code
- 2 Taxing District Name (Co. No.)
- 3 Counties in which District lies

Ad Valorem Tax Levies 5 Permanent Levy (if dollar amount) 6 Local Option Levy (if dollar amount)

7 "GAP" Bond Levy 8 Urban Renewal Special Levy

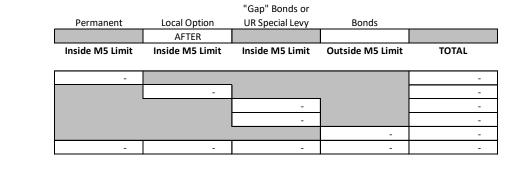
Adjustments

9 Bond Levy

4 Levy Approved Before or After 10/6/01

10 TOTAL DOLLAR LEVY (add lines 5 thru 9)

342161000 Lake Oswego School District - After 1/1/2013 (148) Multnomah-Clackamas



11 Amount Raised in Other Counties	-	-	-	-	-
12 NET DOLLAR LEVY FOR TAX RATE (line 10 minus line 11)	-	-	-	-	-

Taxable Property Value (if an urban renewal plan is involved, report reduced rate levies separately)

- 13 Total Assessed Value
- Add: Non-Profit Housing Value 14

- Add: Fish and Wildlife Value 15
- Subtract: Urban Renewal Increment (amt. used only) 16
- 17 VALUE TO COMPUTE THE TAX RATE

Tax Computations

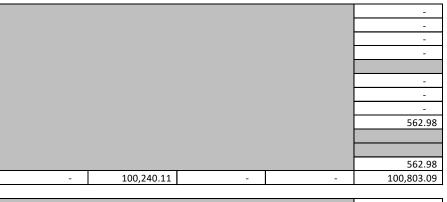
- 18 Tax Rate (for dollar levies, line 12 divided by line 17)
- 19 Amount Tax Rate Will Raise (line 17 times line 18)
- 20 Truncation Loss (for dollar levies only) (line 19 minus line 12)
- 21 Total Timber Offset Amount (county district only)
- 22 Timber Tax Rate (line 21 divided by line 17)
- 23 Billing Rate (line 18 minus line 22)
- 24 Calculated Tax for Extension for District (line 23 x line 17)
- 24a Gain from UR Division of Tax Rate Truncation
- 24b Gain or Loss from UR Division of Tax Across Counties
- 24c Net Tax for Extension (19+24a+24b)
- 25 Actual Tax Extended for District
- 26 District's Gain/Loss from Individual Extension (25 24c)
- 27 District's Compression Loss (enter as a negative number)
- 28 DISTRICT TAXES IMPOSED (line 24c+line 26+line 27)

Additional Taxes/Penalties

- 29 Farmland (ORS 308A.703)
- 30 Forestland (ORS 308A.703)
- 31 Small Tract Forestland (STF) (ORS 308A.703)
- 32 Open Space (ORS 308.770)
- 33
- 34 Historic Property (ORS 358.525)
- 35 Other_
- 36 Late Filing Fee County Only (ORS 308.302)
- 37 Roll Corrections (ORS 311.206), including omitted property/other roll corrections, but excluding roll corrections under ORS 311.208.
- 38 TOTAL ADDITIONAL TAXES/PENALTIES (lines 29 thru 37)
- 39 TOTAL TO BE RECEIVED (line 28 plus line 38)

40 Percentage Schedule (ORS 311.390)

-	1.6400	-	-	1.6400
-	131,521.76	-	-	131,521.76
-	-	-	-	-
-	-	-	-	-
-	-	-	-	-
-	131,521.76	-	-	131,521.76
-	131,521.76	-	-	131,521.76
-	(0.00)	-	-	(0.00)
-	(31,281.65)	-		(31,281.65)
-	100,240.11	-	-	100,240.11



0.000080130050

80,196,196

80,196,196

Tax Year 2020-21

NOTE: Where urban renewal increment value impacts the district, report any reduced rate levies on a separate table 4a. **County: Washington**

- 1 Taxing District Code
- 2 Taxing District Name (Co. No.)
- 3 Counties in which District lies
- 4 Levy Approved Before or After 10/6/01

Ad Valorem Tax Levies

- 5 Permanent Levy (if dollar amount)
- 6 Local Option Levy (if dollar amount)
- 7 "GAP" Bond Levy
- 8 Urban Renewal Special Levy
- 9 Bond Levy
- 10 TOTAL DOLLAR LEVY (add lines 5 thru 9)

Adjustments

- 11 Amount Raised in Other Counties
- 12 NET DOLLAR LEVY FOR TAX RATE (line 10 minus line 11)

Taxable Property Value (if an urban renewal plan is involved, report reduced rate levies separately)

- 13 Total Assessed Value
- Add: Non-Profit Housing Value 14
- Add: Fish and Wildlife Value 15
- Subtract: Urban Renewal Increment (amt. used only) 16
- 17 VALUE TO COMPUTE THE TAX RATE

Tax Computations

- 18 Tax Rate (for dollar levies, line 12 divided by line 17)
- 19 Amount Tax Rate Will Raise (line 17 times line 18)
- 20 Truncation Loss (for dollar levies only) (line 19 minus line 12)
- 21 Total Timber Offset Amount (county district only)
- 22 Timber Tax Rate (line 21 divided by line 17)
- 23 Billing Rate (line 18 minus line 22)
- 24 Calculated Tax for Extension for District (line 23 x line 17)
- 24a Gain from UR Division of Tax Rate Truncation
- 24b Gain or Loss from UR Division of Tax Across Counties
- 24c Net Tax for Extension (19+24a+24b)
- 25 Actual Tax Extended for District
- 26 District's Gain/Loss from Individual Extension (25 24c)
- 27 District's Compression Loss (enter as a negative number)
- 28 DISTRICT TAXES IMPOSED (line 24c+line 26+line 27)

Additional Taxes/Penalties

- 29 Farmland (ORS 308A.703)
- 30 Forestland (ORS 308A.703)
- 31 Small Tract Forestland (STF) (ORS 308A.703)
- 32 Open Space (ORS 308.770)
- 33
- 34 Historic Property (ORS 358.525)
- 35 Other_
- 36 Late Filing Fee County Only (ORS 308.302)
- 37 Roll Corrections (ORS 311.206), including omitted property/other roll corrections, but excluding roll corrections under ORS 311.208.
- 38 TOTAL ADDITIONAL TAXES/PENALTIES (lines 29 thru 37)
- 39 TOTAL TO BE RECEIVED (line 28 plus line 38)

40 Percentage Schedule (ORS 311.390)

Permanent	Local Option	UR Special Levy	Bonds	
Inside M5 Limit	Inside M5 Limit	Inside M5 Limit	Outside M5 Limit	TOTAL
-				-
	-			-
		-		-
		-		-
			-	-
-	-	-	-	-

340429000

Newberg School District (18)

Clackamas-Yamhill "Gap" Bonds or

-	-	-	-	-
-	-	-	-	-

158,813,058
-
-
-
158,813,058

4.6616	-	-	-	4.6616
740,322.95	-	-	-	740,322.95
-	-	-	-	-
-	-	-	-	-
-	-	-	-	-
740,322.95	-	-	-	740,322.95
740,322.87	-	-	-	740,322.87
(0.08)	-	-	-	(0.08)
(1,704.82)	-	-		(1,704.82)
738,618.05	-	-	-	738,618.05

				-
				-
				-
				-
				-
				-
				-
				-
				217.65
				217.65
738,618.05	-	-	-	738,835.70

Tax Year 2020-21

NOTE: Where urban renewal increment value impacts the district, report any reduced rate levies on a separate table 4a. **County: Washington**

Permanent

Inside M5 Limit

Local Option

Inside M5 Limit

- 1 Taxing District Code
- Taxing District Name (Co. No.)
 Counties in which District lies
- 4 Levy Approved <u>Before</u> or <u>After</u> 10/6/01

Ad Valorem Tax Levies

- 5 Permanent Levy (if dollar amount)
- 6 Local Option Levy (if dollar amount)
- 7 "GAP" Bond Levy
- 8 Urban Renewal Special Levy
- 9 Bond Levy
- 10 TOTAL DOLLAR LEVY (add lines 5 thru 9)

Adjustments

11	Amount Raised in Other Counties

12 NET DOLLAR LEVY FOR TAX RATE (line 10 minus line 11)

Taxable Property Value (if an urban renewal plan is involved, report reduced rate levies separately)

- 13 Total Assessed Value
- 14 Add: Non-Profit Housing Value
- 15 Add: Fish and Wildlife Value
- 16 Subtract: Urban Renewal Increment (amt. used only)
- 17 VALUE TO COMPUTE THE TAX RATE

Tax Computations

- 18 Tax Rate (for dollar levies, line 12 divided by line 17)
- 19 Amount Tax Rate Will Raise (line 17 times line 18)
- 20 Truncation Loss (for dollar levies only) (line 19 minus line 12)
- 21 Total Timber Offset Amount (county district only)
- 22 Timber Tax Rate (line 21 divided by line 17)
- 23 Billing Rate (line 18 minus line 22)
- 24 Calculated Tax for Extension for District (line 23 x line 17)
- 24a Gain from UR Division of Tax Rate Truncation
- 24b Gain or Loss from UR Division of Tax Across Counties
- 24c Net Tax for Extension (19 + 24a + 24b)
- 25 Actual Tax Extended for District
- 26 District's Gain/Loss from Individual Extension (25 24c)
- 27 District's Compression Loss (enter as a negative number)
- 28 **DISTRICT TAXES IMPOSED** (line 24c+line 26+line 27)

Additional Taxes/Penalties

- 29 Farmland (ORS 308A.703)
- 30 Forestland (ORS 308A.703)
- 31 Small Tract Forestland (STF) (ORS 308A.703)
- 32 Open Space (ORS 308.770)
- 33
- 34 Historic Property (ORS 358.525)
- 35 Other_
- 36 Late Filing Fee County Only (ORS 308.302)
- 37 Roll Corrections (ORS 311.206), including omitted property/other roll corrections, but excluding roll corrections under ORS 311.208.
- 38 TOTAL ADDITIONAL TAXES/PENALTIES (lines 29 thru 37)
- 39 TOTAL TO BE RECEIVED (line 28 plus line 38)

40 Percentage Schedule (ORS 311.390)

			1,900,000.00	1,900,000.00	
-	-	-	1,900,000.00	1,900,000.00	
-	-	-	1,825,099.89	1,825,099.89	
-	-	-	74,900.11	74,900.11	
rt reduced rate levies separately)					
	158,813,058				

340429000

Newberg School District - After (159)

Clackamas-Yamhill "Gap" Bonds or

UR Special Levy

Inside M5 Limit

Bonds


AFTER

Outside M5 Limit

TOTAL

130,013,030
-
-
-
158,813,058

			0.4746	0.1716
-	-	-	0.4716	0.4716
-	-	-	74,896.24	74,896.24
-	-	-	3.87	3.87
-	-	-	-	-
-	-	-	-	-
-	-	-	74,896.24	74,896.24
-	-	-	74,896.28	74,896.28
-	-	-	0.04	0.04
-	-	-		-
-	-	-	74,896.28	74,896.28



Tax Year 2020-21

NOTE: Where urban renewal increment value impacts the district, report any reduced rate levies on a separate table 4a. **County: Washington**

- 1 Taxing District Code
- 2 Taxing District Name (Co. No.) 3 Counties in which District lies
- 4 Levy Approved Before or After 10/6/01

Ad Valorem Tax Levies

- 5 Permanent Levy (if dollar amount)
- 6 Local Option Levy (if dollar amount)
- 7 "GAP" Bond Levy
- 8 Urban Renewal Special Levy
- 9 Bond Levy
- 10 TOTAL DOLLAR LEVY (add lines 5 thru 9)

Adjustments

- 11 Amount Raised in Other Counties
- 12 NET DOLLAR LEVY FOR TAX RATE (line 10 minus line 11)

Taxable Property Value (if an urban renewal plan is involved, report reduced rate levies separately)

- 13 Total Assessed Value
- Add: Non-Profit Housing Value 14
- Add: Fish and Wildlife Value 15
- Subtract: Urban Renewal Increment (amt. used only) 16
- 17 VALUE TO COMPUTE THE TAX RATE

Tax Computations

- 18 Tax Rate (for dollar levies, line 12 divided by line 17)
- 19 Amount Tax Rate Will Raise (line 17 times line 18)
- 20 Truncation Loss (for dollar levies only) (line 19 minus line 12)
- 21 Total Timber Offset Amount (county district only)
- 22 Timber Tax Rate (line 21 divided by line 17)
- 23 Billing Rate (line 18 minus line 22)
- 24 Calculated Tax for Extension for District (line 23 x line 17)
- 24a Gain from UR Division of Tax Rate Truncation
- 24b Gain or Loss from UR Division of Tax Across Counties
- 24c Net Tax for Extension (19+24a+24b)
- 25 Actual Tax Extended for District
- 26 District's Gain/Loss from Individual Extension (25 24c)
- 27 District's Compression Loss (enter as a negative number)
- 28 DISTRICT TAXES IMPOSED (line 24c+line 26+line 27)

Additional Taxes/Penalties

- 29 Farmland (ORS 308A.703)
- 30 Forestland (ORS 308A.703)
- 31 Small Tract Forestland (STF) (ORS 308A.703)
- 32 Open Space (ORS 308.770)
- 33
- 34 Historic Property (ORS 358.525)
- 35 Other_
- 36 Late Filing Fee County Only (ORS 308.302)
- 37 Roll Corrections (ORS 311.206), including omitted property/other roll corrections, but excluding roll corrections under ORS 311.208.
- 38 TOTAL ADDITIONAL TAXES/PENALTIES (lines 29 thru 37)
- 39 TOTAL TO BE RECEIVED (line 28 plus line 38)

40 Percentage Schedule (ORS 311.390)

Permanent	Local Option	"Gap" Bonds or UR Special Levy	Bonds	
Inside M5 Limit	Inside M5 Limit	Inside M5 Limit	Outside M5 Limit	TOTAL
-				-
	-			-
		-		-
		-		-
			-	-

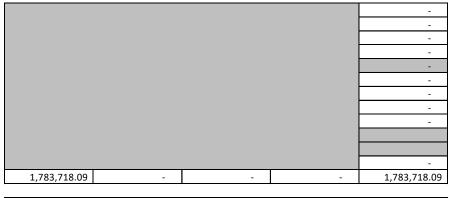
340346000

Portland School District (25)

Multnomah-Clackamas

ſ	-	-	-	-	-
	-	-	-	-	-

4 7742				4 7742
4.7743	-	-	-	4.7743
1,835,566.17	-	-	-	1,835,566.17
-	-	-	-	-
		1	1	
-	-	-	-	-
(45,789.37)	-	-	-	(45,789.37)
1,789,776.80	-	-	-	1,789,776.80
1,789,776.77	-	-	-	1,789,776.77
(0.03)	-	-	-	(0.03)
(6,058.68)	-	-		(6,058.68)
1,783,718.09	-	-	-	1,783,718.09



Tax Year 2020-21

NOTE: Where urban renewal increment value impacts the district, report any reduced rate levies on a separate table 4a. **County: Washington**

- 1 Taxing District Code
- 2 Taxing District Name (Co. No.)
- 3 Counties in which District lies
- 4 Levy Approved Before or After 10/6/01

Ad Valorem Tax Levies

- 5 Permanent Levy (if dollar amount)
- 6 Local Option Levy (if dollar amount)
- 7 "GAP" Bond Levy
- 8 Urban Renewal Special Levy
- 9 Bond Levy
- 10 TOTAL DOLLAR LEVY (add lines 5 thru 9)

Adjustments

- 11 Amount Raised in Other Counties
- 12 NET DOLLAR LEVY FOR TAX RATE (line 10 minus line 11)

Taxable Property Value (if an urban renewal plan is involved, report reduced rate levies separately)

- 13 Total Assessed Value
- Add: Non-Profit Housing Value 14
- Add: Fish and Wildlife Value 15
- Subtract: Urban Renewal Increment (amt. used only) 16
- 17 VALUE TO COMPUTE THE TAX RATE

Tax Computations

- 18 Tax Rate (for dollar levies, line 12 divided by line 17)
- 19 Amount Tax Rate Will Raise (line 17 times line 18)
- 20 Truncation Loss (for dollar levies only) (line 19 minus line 12)
- 21 Total Timber Offset Amount (county district only)
- 22 Timber Tax Rate (line 21 divided by line 17)
- 23 Billing Rate (line 18 minus line 22)
- 24 Calculated Tax for Extension for District (line 23 x line 17)
- 24a Gain from UR Division of Tax Rate Truncation
- 24b Gain or Loss from UR Division of Tax Across Counties
- 24c Net Tax for Extension (19+24a+24b)
- 25 Actual Tax Extended for District
- 26 District's Gain/Loss from Individual Extension (25 24c)
- 27 District's Compression Loss (enter as a negative number)
- 28 DISTRICT TAXES IMPOSED (line 24c+line 26+line 27)

Additional Taxes/Penalties

- 29 Farmland (ORS 308A.703)
- 30 Forestland (ORS 308A.703)
- 31 Small Tract Forestland (STF) (ORS 308A.703)
- 32 Open Space (ORS 308.770)
- 33
- 34 Historic Property (ORS 358.525)
- 35 Other_
- 36 Late Filing Fee County Only (ORS 308.302)
- 37 Roll Corrections (ORS 311.206), including omitted property/other roll corrections, but excluding roll corrections under ORS 311.208.
- 38 TOTAL ADDITIONAL TAXES/PENALTIES (lines 29 thru 37)
- 39 TOTAL TO BE RECEIVED (line 28 plus line 38)

40 Percentage Schedule (ORS 311.390)

Permanent	Local Option	"Gap" Bonds or UR Special Levy	Bonds AFTER	
Inside M5 Limit	Inside M5 Limit	Inside M5 Limit	Outside M5 Limit	TOTAL
-				-
	-			-
		-		-
		-		-
			136,000,000.00	136,000,000.00
-	-	-	136,000,000.00	136,000,000.00

340346000

Portland School District - After (88)

Multnomah-Clackamas

-	-	-	135,076,620.51	135,076,620.51
-	-	-	923,379.49	923,379.49

384,468,126
-
-
-
384,468,126

0.5038	-	-	2.4017	2.9055
193,695.04	-	-	923,377.10	1,117,072.14
-	-	-	2.39	2.39
-	-	-	-	-
(4,433.77)	-	-	(21,250.65)	(25,684.42)
189,261.27	-	-	902,126.45	1,091,387.72
189,261.06	-	-	902,126.45	1,091,387.51
(0.21)	-	-	0.00	(0.21)
(639.76)	-	-		(639.76)
188,621.30	-	-	902,126.45	1,090,747.75

				-
				-
				-
				-
				-
				-
				-
				-
				-
				-
188,621.30	-	-	902,126.45	1,090,747.75

Tax Year 2020-21

NOTE: Where urban renewal increment value impacts the district, report any reduced rate levies on a separate table 4a. **County: Washington**

- 1 Taxing District Code
- 2 Taxing District Name (Co. No.)

Ad Valorem Tax Levies 5 Permanent Levy (if dollar amount) 6 Local Option Levy (if dollar amount)

7 "GAP" Bond Levy 8 Urban Renewal Special Levy

Adjustments

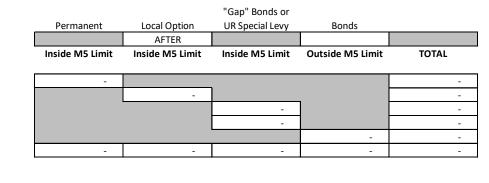
9 Bond Levy

3 Counties in which District lies

4 Levy Approved Before or After 10/6/01

10 TOTAL DOLLAR LEVY (add lines 5 thru 9)

340346000 Portland School District - After 1/1/2013 (146) Multnomah-Clackamas



11 Amount Raised in Other Counties	-	-	-	-	-
12 NET DOLLAR LEVY FOR TAX RATE (line 10 minus line 11)	-	-	-	-	-

Taxable Property Value (if an urban renewal plan is involved, report reduced rate levies separately)

- 13 Total Assessed Value
- Add: Non-Profit Housing Value 14

- Add: Fish and Wildlife Value 15
- Subtract: Urban Renewal Increment (amt. used only) 16
- 17 VALUE TO COMPUTE THE TAX RATE

Tax Computations


- 18 Tax Rate (for dollar levies, line 12 divided by line 17)
- 19 Amount Tax Rate Will Raise (line 17 times line 18)
- 20 Truncation Loss (for dollar levies only) (line 19 minus line 12)
- 21 Total Timber Offset Amount (county district only)
- 22 Timber Tax Rate (line 21 divided by line 17)
- 23 Billing Rate (line 18 minus line 22)
- 24 Calculated Tax for Extension for District (line 23 x line 17)
- 24a Gain from UR Division of Tax Rate Truncation
- 24b Gain or Loss from UR Division of Tax Across Counties
- 24c Net Tax for Extension (19+24a+24b)
- 25 Actual Tax Extended for District
- 26 District's Gain/Loss from Individual Extension (25 24c)
- 27 District's Compression Loss (enter as a negative number)
- 28 DISTRICT TAXES IMPOSED (line 24c+line 26+line 27)

Additional Taxes/Penalties

- 29 Farmland (ORS 308A.703)
- 30 Forestland (ORS 308A.703)
- 31 Small Tract Forestland (STF) (ORS 308A.703)
- 32 Open Space (ORS 308.770)
- 33
- 34 Historic Property (ORS 358.525)
- 35 Other_
- 36 Late Filing Fee County Only (ORS 308.302)
- 37 Roll Corrections (ORS 311.206), including omitted property/other roll corrections, but excluding roll corrections under ORS 311.208.
- 38 TOTAL ADDITIONAL TAXES/PENALTIES (lines 29 thru 37)
- 39 TOTAL TO BE RECEIVED (line 28 plus line 38)

40 Percentage Schedule (ORS 311.390)

-	1.9900	-	-	1.9900
-	765,091.57	-	-	765,091.57
-	-	-	-	-
-	-	-	-	-
-	-	-	-	-
-	765,091.57	-	-	765,091.57
-	765,091.64	-	-	765,091.64
-	0.07	-	-	0.07
-	(125,561.27)	-		(125,561.27)
-	639,530.37	-	-	639,530.37



0.000508373313

384,468,126

384,468,126

Tax Year 2020-21

NOTE: Where urban renewal increment value impacts the district, report any reduced rate levies on a separate table 4a. **County: Washington**

- 1 Taxing District Code
- 2 Taxing District Name (Co. No.)
- 3 Counties in which District lies
- 4 Levy Approved <u>Before</u> or <u>After</u> 10/6/01

Ad Valorem Tax Levies

- 5 Permanent Levy (if dollar amount)
- 6 Local Option Levy (if dollar amount)
- 7 "GAP" Bond Levy
- 8 Urban Renewal Special Levy
- 9 Bond Levy
- 10 TOTAL DOLLAR LEVY (add lines 5 thru 9)

Adjustments

- 11 Amount Raised in Other Counties
- 12 NET DOLLAR LEVY FOR TAX RATE (line 10 minus line 11)

Taxable Property Value (if an urban renewal plan is involved, report reduced rate levies separately)

- 13 Total Assessed Value
- 14 Add: Non-Profit Housing Value
- 15 Add: Fish and Wildlife Value
- 16 Subtract: Urban Renewal Increment (amt. used only)
- 17 VALUE TO COMPUTE THE TAX RATE

Tax Computations

- 18 Tax Rate (for dollar levies, line 12 divided by line 17)
- 19 Amount Tax Rate Will Raise (line 17 times line 18)
- 20 Truncation Loss (for dollar levies only) (line 19 minus line 12)
- 21 Total Timber Offset Amount (county district only)
- 22 Timber Tax Rate (line 21 divided by line 17)
- 23 Billing Rate (line 18 minus line 22)
- 24 Calculated Tax for Extension for District (line 23 x line 17)
- 24a Gain from UR Division of Tax Rate Truncation
- 24b Gain or Loss from UR Division of Tax Across Counties
- 24c Net Tax for Extension (19+24a+24b)
- 25 Actual Tax Extended for District
- 26 District's Gain/Loss from Individual Extension (25 24c)
- 27 District's Compression Loss (enter as a negative number)
- 28 **DISTRICT TAXES IMPOSED** (line 24c+line 26+line 27)

Additional Taxes/Penalties

- 29 Farmland (ORS 308A.703)
- 30 Forestland (ORS 308A.703)
- 31 Small Tract Forestland (STF) (ORS 308A.703)
- 32 Open Space (ORS 308.770)
- 33
- 34 Historic Property (ORS 358.525)
- 35 Other_
- 36 Late Filing Fee County Only (ORS 308.302)
- 37 Roll Corrections (ORS 311.206), including omitted property/other roll corrections, but excluding roll corrections under ORS 311.208.
- 38 TOTAL ADDITIONAL TAXES/PENALTIES (lines 29 thru 37)
- 39 TOTAL TO BE RECEIVED (line 28 plus line 38)

40 Percentage Schedule (ORS 311.390)

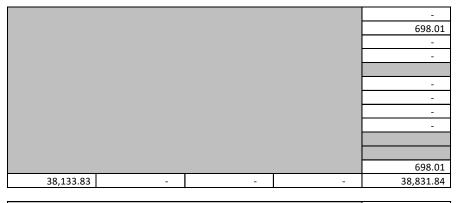
Permanent	Local Option	UR Special Levy	Bonds	
Inside M5 Limit	Inside M5 Limit	Inside M5 Limit	Outside M5 Limit	TOTAL
-		_		-
	-		_	-
		-		-
		-		-
			-	-
-	-	-	-	-

340151000

-	-	-	-	-
-	-	-	-	-

7,718,926
-
-
-
7,718,926

4.9725	-	-	-	4.9725
38,382.36	-	-	-	38,382.36
-	-	-	-	-
-	-	-	-	-
-	-	-	-	-
38,382.36	-	-	-	38,382.36
38,382.31	-	-	-	38,382.31
(0.05)	-	-	-	(0.05)
(248.48)	-	-		(248.48)
38,133.83	-	-	-	38,133.83



0.000030868075

Scappoose School District (26) Multnomah-Columbia "Gap" Bonds or

Tax Year 2020-21

NOTE: Where urban renewal increment value impacts the district, report any reduced rate levies on a separate table 4a. **County: Washington**

- 1 Taxing District Code
- 2 Taxing District Name (Co. No.)
- 3 Counties in which District lies
- 4 Levy Approved <u>Before</u> or <u>After</u> 10/6/01

Ad Valorem Tax Levies

- 5 Permanent Levy (if dollar amount)
- 6 Local Option Levy (if dollar amount)
- 7 "GAP" Bond Levy
- 8 Urban Renewal Special Levy
- 9 Bond Levy
- 10 TOTAL DOLLAR LEVY (add lines 5 thru 9)

Adjustments

11	Amount Raised in Other Counties	

12 NET DOLLAR LEVY FOR TAX RATE (line 10 minus line 11)

Taxable Property Value (if an urban renewal plan is involved, report reduced rate levies separately)

- 13 Total Assessed Value
- 14 Add: Non-Profit Housing Value
- 15 Add: Fish and Wildlife Value
- 16 Subtract: Urban Renewal Increment (amt. used only)
- 17 VALUE TO COMPUTE THE TAX RATE

Tax Computations

- 18 Tax Rate (for dollar levies, line 12 divided by line 17)
- 19 Amount Tax Rate Will Raise (line 17 times line 18)
- 20~ Truncation Loss (for dollar levies only) (line 19 minus line 12)
- 21 Total Timber Offset Amount (county district only)
- 22 Timber Tax Rate (line 21 divided by line 17)
- 23 Billing Rate (line 18 minus line 22)
- 24 Calculated Tax for Extension for District (line 23 x line 17)
- 24a Gain from UR Division of Tax Rate Truncation
- 24b Gain or Loss from UR Division of Tax Across Counties
- 24c Net Tax for Extension (19+24a+24b)
- 25 Actual Tax Extended for District
- 26 District's Gain/Loss from Individual Extension (25 24c)
- 27 District's Compression Loss (enter as a negative number)
- 28 **DISTRICT TAXES IMPOSED** (line 24c+line 26+line 27)

Additional Taxes/Penalties

- 29 Farmland (ORS 308A.703)
- 30 Forestland (ORS 308A.703)
- 31 Small Tract Forestland (STF) (ORS 308A.703)
- 32 Open Space (ORS 308.770)
- 33
- 34 Historic Property (ORS 358.525)
- 35 Other_
- 36 Late Filing Fee County Only (ORS 308.302)
- 37 Roll Corrections (ORS 311.206), including omitted property/other roll corrections, but excluding roll corrections under ORS 311.208.
- 38 TOTAL ADDITIONAL TAXES/PENALTIES (lines 29 thru 37)
- 39 TOTAL TO BE RECEIVED (line 28 plus line 38)


40 Percentage Schedule (ORS 311.390)

		"Gap" Bonds or		
Permanent	Local Option	UR Special Levy	Bonds	
			AFTER	
Inside M5 Limit	Inside M5 Limit	Inside M5 Limit	Outside M5 Limit	TOTAL
-				-
	-			-
		-		-
		-		-
			2,760,650.00	2,760,650.00
-	-	-	2,760,650.00	2,760,650.00

-	-	-	2,749,702.69	2,749,702.69
-	-	-	10,947.31	10,947.31

7,718,926
-
-
-
7,718,926

-	-	-	1.4182	1.4182
-	-	-	10,946.98	10,946.98
-	-	-	0.33	0.33
-	-	-	-	-
-	-	-	-	-
-	-	-	10,946.98	10,946.98
-	-	-	10,946.97	10,946.97
-	-	-	(0.01)	(0.01)
-	-	-		-
-	-	-	10,946.97	10,946.97



0.000008860180

340151000 Scappoose School District - After (162)

Multnomah-Columbia

"Gap" Bonds or

Tax Year 2020-21

NOTE: Where urban renewal increment value impacts the district, report any reduced rate levies on a separate table 4a. **County: Washington**

- 1 Taxing District Code
- 2 Taxing District Name (Co. No.)
- 3 Counties in which District lies
- 4 Levy Approved <u>Before</u> or <u>After</u> 10/6/01

Ad Valorem Tax Levies

- 5 Permanent Levy (if dollar amount)
- 6 Local Option Levy (if dollar amount)
- 7 "GAP" Bond Levy
- 8 Urban Renewal Special Levy
- 9 Bond Levy
- 10 TOTAL DOLLAR LEVY (add lines 5 thru 9)

Adjustments

- 11 Amount Raised in Other Counties
- 12 NET DOLLAR LEVY FOR TAX RATE (line 10 minus line 11)

Taxable Property Value (if an urban renewal plan is involved, report reduced rate levies separately)

- 13 Total Assessed Value
- 14 Add: Non-Profit Housing Value
- 15 Add: Fish and Wildlife Value
- 16 Subtract: Urban Renewal Increment (amt. used only)
- 17 VALUE TO COMPUTE THE TAX RATE

Tax Computations

- 18 Tax Rate (for dollar levies, line 12 divided by line 17)
- 19 Amount Tax Rate Will Raise (line 17 times line 18)
- 20 Truncation Loss (for dollar levies only) (line 19 minus line 12)
- 21 Total Timber Offset Amount (county district only)
- 22 Timber Tax Rate (line 21 divided by line 17)
- 23 Billing Rate (line 18 minus line 22)
- 24 Calculated Tax for Extension for District (line 23 x line 17)
- 24a Gain from UR Division of Tax Rate Truncation
- 24b Gain or Loss from UR Division of Tax Across Counties
- 24c Net Tax for Extension (19+24a+24b)
- 25 Actual Tax Extended for District
- 26 District's Gain/Loss from Individual Extension (25 24c)
- 27 District's Compression Loss (enter as a negative number)
- 28 DISTRICT TAXES IMPOSED (line 24c+line 26+line 27)

Additional Taxes/Penalties

- 29 Farmland (ORS 308A.703)
- 30 Forestland (ORS 308A.703)
- 31 Small Tract Forestland (STF) (ORS 308A.703)
- 32 Open Space (ORS 308.770)
- 33
- 34 Historic Property (ORS 358.525)
- 35 Other_
- 36 Late Filing Fee County Only (ORS 308.302)
- 37 Roll Corrections (ORS 311.206), including omitted property/other roll corrections, but excluding roll corrections under ORS 311.208.
- 38 TOTAL ADDITIONAL TAXES/PENALTIES (lines 29 thru 37)
- 39 TOTAL TO BE RECEIVED (line 28 plus line 38)

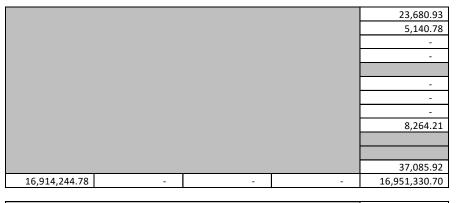
40 Percentage Schedule (ORS 311.390)

		"Gap" Bonds or		
Permanent	Local Option	UR Special Levy	Bonds	
Inside M5 Limit	Inside M5 Limit	Inside M5 Limit	Outside M5 Limit	TOTAL
-		_		-
	-			-
		-		-
		-		-
			-	-
-	-	-	-	-

-	-	-	-	-
-	-	-	-	-

3,727,278,723
-
-
196,201,686
3,531,077,037

			1	l
4.8123	-	-	-	4.8123
16,992,602.03	-	-	-	16,992,602.03
-	-	-	-	-
181.71	-	-	-	181.71
82.14	-	-	-	82.14
16,992,865.88	-	-	-	16,992,865.88
17,001,622.19	-	-	-	17,001,622.19
8,756.31	-	-	-	8,756.31
(87,377.41)	-	-		(87,377.41)
16,914,244.78	-	-	-	16,914,244.78



0.013474894313

340419000 Sherwood School District (23) Clackamas-Yamhill

Tax Year 2020-21

NOTE: Where urban renewal increment value impacts the district, report any reduced rate levies on a separate table 4a. **County: Washington**

- 1 Taxing District Code
- Taxing District Name (Co. No.)
 Counties in which District lies
- 4 Levy Approved <u>Before</u> or <u>After</u> 10/6/01

Ad Valorem Tax Levies

- 5 Permanent Levy (if dollar amount)
- 6 Local Option Levy (if dollar amount)
- 7 "GAP" Bond Levy
- 8 Urban Renewal Special Levy
- 9 Bond Levy
- 10 TOTAL DOLLAR LEVY (add lines 5 thru 9)

Adjustments

11	Amount Raised in	Other Counties

12 NET DOLLAR LEVY FOR TAX RATE (line 10 minus line 11)

Taxable Property Value (if an urban renewal plan is involved, report reduced rate levies separately)

- 13 Total Assessed Value
- 14 Add: Non-Profit Housing Value
- 15 Add: Fish and Wildlife Value
- 16 Subtract: Urban Renewal Increment (amt. used only)
- 17 VALUE TO COMPUTE THE TAX RATE

Tax Computations

- 18 Tax Rate (for dollar levies, line 12 divided by line 17)
- 19 Amount Tax Rate Will Raise (line 17 times line 18)
- 20~ Truncation Loss (for dollar levies only) (line 19 minus line 12)
- 21 Total Timber Offset Amount (county district only)
- 22 Timber Tax Rate (line 21 divided by line 17)
- 23 Billing Rate (line 18 minus line 22)
- 24 Calculated Tax for Extension for District (line 23 x line 17)
- 24a Gain from UR Division of Tax Rate Truncation
- 24b Gain or Loss from UR Division of Tax Across Counties
- 24c Net Tax for Extension (19+24a+24b)
- 25 Actual Tax Extended for District
- 26 District's Gain/Loss from Individual Extension (25 24c)
- 27 District's Compression Loss (enter as a negative number)
- 28 **DISTRICT TAXES IMPOSED** (line 24c+line 26+line 27)

Additional Taxes/Penalties

- 29 Farmland (ORS 308A.703)
- 30 Forestland (ORS 308A.703)
- 31 Small Tract Forestland (STF) (ORS 308A.703)
- 32 Open Space (ORS 308.770)
- 33
- 34 Historic Property (ORS 358.525)
- 35 Other_
- 36 Late Filing Fee County Only (ORS 308.302)
- 37 Roll Corrections (ORS 311.206), including omitted property/other roll corrections, but excluding roll corrections under ORS 311.208.
- 38 TOTAL ADDITIONAL TAXES/PENALTIES (lines 29 thru 37)
- 39 TOTAL TO BE RECEIVED (line 28 plus line 38)

40 Percentage Schedule (ORS 311.390)

		"Gap" Bonds or		
Permanent	Local Option	UR Special Levy	Bonds	
			AFTER	
Inside M5 Limit	Inside M5 Limit	Inside M5 Limit	Outside M5 Limit	TOTAL
-				-
	-			-
		-		-
		-		-
			14,751,207.00	14,751,207.00
-	-	-	14,751,207.00	14,751,207.00

340419000

Sherwood School District - After (91)

Clackamas-Yamhill

-	-	-	1,107,478.53	1,107,478.53
-	-	-	13,643,728.47	13,643,728.47

3,727,278,723
-
-
166,240,589
3,561,038,134

-	-	-	3.8313	3.8313
-	-	-	13,643,405.40	13,643,405.40
-	-	-	323.06	323.06
-	-	-	191.98	191.98
-	-	-	-	-
-	-	-	13,643,597.38	13,643,597.38
-	-	-	13,643,597.12	13,643,597.12
-	-	-	(0.26)	(0.26)
-	-	-		-
-	-	-	13,643,597.12	13,643,597.12

				18,853.57
				4,092.83
				-
				-
				-
				-
				-
				7,003.50
				29,949.90
-	-	-	13,643,597.12	13,673,547.02

Tax Year 2020-21

NOTE: Where urban renewal increment value impacts the district, report any reduced rate levies on a separate table 4a. **County: Washington**

1 Taxing District Code

2 Taxing District Name (Co. No.) 3 Counties in which District lies

- 340413000 **Tigard-Tualatin School District (15)** Clackamas "Gap" Bonds or Permanent Local Option **UR Special Levy** Bonds 4 Levy Approved Before or After 10/6/01 Inside M5 Limit Inside M5 Limit Inside M5 Limit **Outside M5 Limit** TOTAL
- 8 Urban Renewal Special Levy 9 Bond Levy

Ad Valorem Tax Levies 5 Permanent Levy (if dollar amount) 6 Local Option Levy (if dollar amount)

10 TOTAL DOLLAR LEVY (add lines 5 thru 9)

Adjustments

7 "GAP" Bond Levy

- 11 Amount Raised in Other Counties
- 12 NET DOLLAR LEVY FOR TAX RATE (line 10 minus line 11)

Taxable Property Value (if an urban renewal plan is involved, report reduced rate levies separately)

- 13 Total Assessed Value
- Add: Non-Profit Housing Value 14
- Add: Fish and Wildlife Value 15
- Subtract: Urban Renewal Increment (amt. used only) 16
- 17 VALUE TO COMPUTE THE TAX RATE

Tax Computations

- 18 Tax Rate (for dollar levies, line 12 divided by line 17)
- 19 Amount Tax Rate Will Raise (line 17 times line 18)
- 20 Truncation Loss (for dollar levies only) (line 19 minus line 12)
- 21 Total Timber Offset Amount (county district only)
- 22 Timber Tax Rate (line 21 divided by line 17)
- 23 Billing Rate (line 18 minus line 22)
- 24 Calculated Tax for Extension for District (line 23 x line 17)
- 24a Gain from UR Division of Tax Rate Truncation
- 24b Gain or Loss from UR Division of Tax Across Counties
- 24c Net Tax for Extension (19+24a+24b)
- 25 Actual Tax Extended for District
- 26 District's Gain/Loss from Individual Extension (25 24c)
- 27 District's Compression Loss (enter as a negative number)
- 28 DISTRICT TAXES IMPOSED (line 24c+line 26+line 27)

Additional Taxes/Penalties

- 29 Farmland (ORS 308A.703)
- 30 Forestland (ORS 308A.703)
- 31 Small Tract Forestland (STF) (ORS 308A.703)
- 32 Open Space (ORS 308.770)
- 33
- 34 Historic Property (ORS 358.525)
- 35 Other_
- 36 Late Filing Fee County Only (ORS 308.302)
- 37 Roll Corrections (ORS 311.206), including omitted property/other roll corrections, but excluding roll corrections under ORS 311.208.
- 38 TOTAL ADDITIONAL TAXES/PENALTIES (lines 29 thru 37)
- 39 TOTAL TO BE RECEIVED (line 28 plus line 38)

40 Percentage Schedule (ORS 311.390)

4.9892	-	-	-	4.9892
60,244,588.13	-	-	-	60,244,588.13
-	-	-	-	-
189.58	-	-	-	189.58
-	-	-	-	-
60,244,777.71	-	-	-	60,244,777.71
60,244,827.50	-	-	-	60,244,827.50
49.79	-	-	-	49.79
(492,114.72)	-	-		(492,114.72)
59,752,712.78	-	-	-	59,752,712.78

				35,564.95
				8,888.45
				-
				-
				-
				-
				-
				32,209.23
				76,662.63
59,752,712.78	-	-	-	59,829,375.41

0.047559364201

12,195,920,812

120,921,187

12,074,999,625

Tax Year 2020-21

NOTE: Where urban renewal increment value impacts the district, report any reduced rate levies on a separate table 4a. **County: Washington**

- 1 Taxing District Code
- 2 Taxing District Name (Co. No.)
- 3 Counties in which District lies
- 4 Levy Approved Before or After 10/6/01

Ad Valorem Tax Levies

- 5 Permanent Levy (if dollar amount)
- 6 Local Option Levy (if dollar amount)
- 7 "GAP" Bond Levy
- 8 Urban Renewal Special Levy
- 9 Bond Levy
- 10 TOTAL DOLLAR LEVY (add lines 5 thru 9)

Adjustments

- 11 Amount Raised in Other Counties
- 12 NET DOLLAR LEVY FOR TAX RATE (line 10 minus line 11)

Taxable Property Value (if an urban renewal plan is involved, report reduced rate levies separately)

- 13 Total Assessed Value
- Add: Non-Profit Housing Value 14
- Add: Fish and Wildlife Value 15
- Subtract: Urban Renewal Increment (amt. used only) 16
- 17 VALUE TO COMPUTE THE TAX RATE

Tax Computations

- 18 Tax Rate (for dollar levies, line 12 divided by line 17)
- 19 Amount Tax Rate Will Raise (line 17 times line 18)
- 20 Truncation Loss (for dollar levies only) (line 19 minus line 12)
- 21 Total Timber Offset Amount (county district only)
- 22 Timber Tax Rate (line 21 divided by line 17)
- 23 Billing Rate (line 18 minus line 22)
- 24 Calculated Tax for Extension for District (line 23 x line 17)
- 24a Gain from UR Division of Tax Rate Truncation
- 24b Gain or Loss from UR Division of Tax Across Counties
- 24c Net Tax for Extension (19+24a+24b)
- 25 Actual Tax Extended for District
- 26 District's Gain/Loss from Individual Extension (25 24c)
- 27 District's Compression Loss (enter as a negative number)
- 28 DISTRICT TAXES IMPOSED (line 24c+line 26+line 27)

Additional Taxes/Penalties

- 29 Farmland (ORS 308A.703)
- 30 Forestland (ORS 308A.703)
- 31 Small Tract Forestland (STF) (ORS 308A.703)
- 32 Open Space (ORS 308.770)
- 33
- 34 Historic Property (ORS 358.525)
- 35 Other_
- 36 Late Filing Fee County Only (ORS 308.302)
- 37 Roll Corrections (ORS 311.206), including omitted property/other roll corrections, but excluding roll corrections under ORS 311.208.
- 38 TOTAL ADDITIONAL TAXES/PENALTIES (lines 29 thru 37)
- 39 TOTAL TO BE RECEIVED (line 28 plus line 38)

40 Percentage Schedule (ORS 311.390)

		"Gap" Bonds or		
Permanent	Local Option	UR Special Levy	Bonds	
	AFTER		AFTER	
Inside M5 Limit	Inside M5 Limit	Inside M5 Limit	Outside M5 Limit	TOTAL
-				-
	-			-
		-		-
		-		-
			22,630,300.00	22,630,300.00
-	-	-	22,630,300.00	22,630,300.00

340413000

Tigard-Tualatin School District - After (80)

Clackamas

-	-	-	666,858.25	666,858.25
-	-	-	21,963,441.75	21,963,441.75

12,195,920,812
-
-
-
12,195,920,812

-	1.0000	-	1.8008	2.8008
-	12,195,920.81	-	21,962,414.20	34,158,335.01
-	-	-	1,027.55	1,027.55
-	-	-	-	-
-	-	-	-	-
-	12,195,920.81	-	21,962,414.20	34,158,335.01
-	12,195,922.90	-	21,962,414.60	34,158,337.50
-	2.09	-	0.40	2.49
-	(2,103,388.87)	-		(2,103,388.87)
-	10,092,534.03	-	21,962,414.60	32,054,948.63

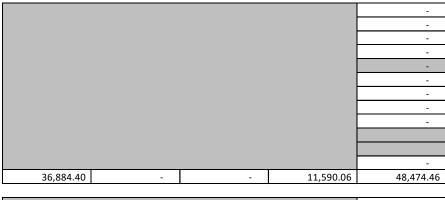
		19,965.19
		5,090.12
		-
		-
		-
		-
		-
		18,333.57
		43,388.88
- 10,092,534.03 -	21,962,414.60	32,098,337.51

Tax Year 2020-21

NOTE: Where urban renewal increment value impacts the district, report any reduced rate levies on a separate table 4a. **County: Washington**

- 1 Taxing District Code
- 340154000 Vernonia School District (20) 2 Taxing District Name (Co. No.) 3 Counties in which District lies Columbia "Gap" Bonds or Permanent Local Option **UR Special Levy** Bonds 4 Levy Approved Before or After 10/6/01 AFTER Inside M5 Limit Inside M5 Limit Inside M5 Limit **Outside M5 Limit** TOTAL 994,000.00 994,000.00 994,000.00 994,000.00 09.47 90.53
 - 8.850 7,388,850

5.0121	-	-	1.5686	6.5807
37,033.66	-	-	11,590.15	48,623.81
-	-	-	0.38	0.38
-	-	-	-	-
-	-	-	-	-
37,033.66	-	-	11,590.15	48,623.81
37,033.63	-	-	11,590.06	48,623.69
(0.03)	-	-	(0.09)	(0.12)
(149.23)	-	-		(149.23)
36,884.40	-	-	11,590.06	48,474.46



0.000038533153

Ad Valorem Tax Levies

- 5 Permanent Levy (if dollar amount)
- 6 Local Option Levy (if dollar amount)
- 7 "GAP" Bond Levy
- 8 Urban Renewal Special Levy
- 9 Bond Levy
- 10 TOTAL DOLLAR LEVY (add lines 5 thru 9)

Adjustments

11	Amount Raised	in Other	Counties	

12 NET DOLLAR LEVY FOR TAX RATE (line 10 minus line 11)

Taxable Property Value (if an urban renewal plan is involved, report reduced

- 13 Total Assessed Value
- Add: Non-Profit Housing Value 14
- Add: Fish and Wildlife Value 15
- Subtract: Urban Renewal Increment (amt. used only) 16
- 17 VALUE TO COMPUTE THE TAX RATE

Tax Computations

- 18 Tax Rate (for dollar levies, line 12 divided by line 17)
- 19 Amount Tax Rate Will Raise (line 17 times line 18)
- 20 Truncation Loss (for dollar levies only) (line 19 minus line 12)
- 21 Total Timber Offset Amount (county district only)
- 22 Timber Tax Rate (line 21 divided by line 17)
- 23 Billing Rate (line 18 minus line 22)
- 24 Calculated Tax for Extension for District (line 23 x line 17)
- 24a Gain from UR Division of Tax Rate Truncation
- 24b Gain or Loss from UR Division of Tax Across Counties
- 24c Net Tax for Extension (19+24a+24b)
- 25 Actual Tax Extended for District
- 26 District's Gain/Loss from Individual Extension (25 24c)
- 27 District's Compression Loss (enter as a negative number)
- 28 DISTRICT TAXES IMPOSED (line 24c+line 26+line 27)

Additional Taxes/Penalties

- 29 Farmland (ORS 308A.703)
- 30 Forestland (ORS 308A.703)
- 31 Small Tract Forestland (STF) (ORS 308A.703)
- 32 Open Space (ORS 308.770)
- 33
- 34 Historic Property (ORS 358.525)
- 35 Other
- 36 Late Filing Fee County Only (ORS 308.302)
- 37 Roll Corrections (ORS 311.206), including omitted property/other roll corrections, but excluding roll corrections under ORS 311.208.
- 38 TOTAL ADDITIONAL TAXES/PENALTIES (lines 29 thru 37)
- 39 TOTAL TO BE RECEIVED (line 28 plus line 38)

40 Percentage Schedule (ORS 311.390)

-	-	-	982,409.47	982,40
-	-	-	11,590.53	11,59
ed rate levies se	parately)			
				7,388

Tax Year 2020-21

NOTE: Where urban renewal increment value impacts the district, report any reduced rate levies on a separate table 4a. **County: Washington**

- 1 Taxing District Code
- Taxing District Name (Co. No.)
 Counties in which District lies
- 4 Levy Approved <u>Before</u> or <u>After</u> 10/6/01

Ad Valorem Tax Levies

- 5 Permanent Levy (if dollar amount)
- 6 Local Option Levy (if dollar amount)
- 7 "GAP" Bond Levy
- 8 Urban Renewal Special Levy
- 9 Bond Levy
- 10 TOTAL DOLLAR LEVY (add lines 5 thru 9)

Adjustments

- 11 Amount Raised in Other Counties
- 12 NET DOLLAR LEVY FOR TAX RATE (line 10 minus line 11)

Taxable Property Value (if an urban renewal plan is involved, report reduced rate levies separately)

- 13 Total Assessed Value
- 14 Add: Non-Profit Housing Value
- 15 Add: Fish and Wildlife Value
- 16 Subtract: Urban Renewal Increment (amt. used only)
- 17 VALUE TO COMPUTE THE TAX RATE

Tax Computations

- 18 Tax Rate (for dollar levies, line 12 divided by line 17)
- 19 Amount Tax Rate Will Raise (line 17 times line 18)
- 20 $\,$ Truncation Loss (for dollar levies only) (line 19 minus line 12) $\,$
- 21 Total Timber Offset Amount (county district only)
- 22 Timber Tax Rate (line 21 divided by line 17)
- 23 Billing Rate (line 18 minus line 22)
- 24 Calculated Tax for Extension for District (line 23 x line 17)
- 24a Gain from UR Division of Tax Rate Truncation
- 24b Gain or Loss from UR Division of Tax Across Counties
- 24c Net Tax for Extension (19+24a+24b)
- 25 Actual Tax Extended for District
- 26 District's Gain/Loss from Individual Extension (25 24c)
- 27 District's Compression Loss (enter as a negative number)
- 28 **DISTRICT TAXES IMPOSED** (line 24c+line 26+line 27)

Additional Taxes/Penalties

- 29 Farmland (ORS 308A.703)
- 30 Forestland (ORS 308A.703)
- 31 Small Tract Forestland (STF) (ORS 308A.703)
- 32 Open Space (ORS 308.770)
- 33
- 34 Historic Property (ORS 358.525)
- 35 Other_
- 36 Late Filing Fee County Only (ORS 308.302)
- 37 Roll Corrections (ORS 311.206), including omitted property/other roll corrections, but excluding roll corrections under ORS 311.208.
- 38 TOTAL ADDITIONAL TAXES/PENALTIES (lines 29 thru 37)
- 39 TOTAL TO BE RECEIVED (line 28 plus line 38)

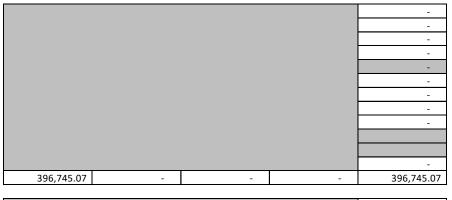
40 Percentage Schedule (ORS 311.390)

		"Gap" Bonds or		
Permanent	Local Option	UR Special Levy	Bonds	
Inside M5 Limit	Inside M5 Limit	Inside M5 Limit	Outside M5 Limit	TOTAL
-		_		-
	-			-
		-		-
		-		-
			-	-
-	-	-	-	-

-	-	-	-	-
-	-	-	-	-



4.8684	-	-	-	4.8684
473,721.81	-	-	-	473,721.81
-	-	-	-	-
-	-	-	-	-
(76,663.02)	-	-	-	(76,663.02)
397,058.79	-	-	-	397,058.79
397,058.81	-	-	-	397,058.81
0.02	-	-	-	0.02
(313.74)	-	-		(313.74)
396,745.07	-	-	-	396,745.07



0.000315379246

340117000 West Linn-Wilsonville School District (24)

Clackamas

Tax Year 2020-21

NOTE: Where urban renewal increment value impacts the district, report any reduced rate levies on a separate table 4a. **County: Washington**

Inside

- 1 Taxing District Code
- 2 Taxing District Name (Co. No.)
- 3 Counties in which District lies
- 4 Levy Approved Before or After 10/6/01

Ad Valorem Tax Levies

- 5 Permanent Levy (if dollar amount)
- 6 Local Option Levy (if dollar amount)
- 7 "GAP" Bond Levy
- 8 Urban Renewal Special Levy
- 9 Bond Levy
- 10 TOTAL DOLLAR LEVY (add lines 5 thru 9)

Adjustments

- 11 Amount Raised in Other Counties
- 12 NET DOLLAR LEVY FOR TAX RATE (line 10 minus line 11)

Taxable Property Value (if an urban renewal plan is involved, report reduced rate levies separately)

- 13 Total Assessed Value
- Add: Non-Profit Housing Value 14
- Add: Fish and Wildlife Value 15
- Subtract: Urban Renewal Increment (amt. used only) 16
- 17 VALUE TO COMPUTE THE TAX RATE

Tax Computations

- 18 Tax Rate (for dollar levies, line 12 divided by line 17)
- 19 Amount Tax Rate Will Raise (line 17 times line 18)
- 20 Truncation Loss (for dollar levies only) (line 19 minus line 12)
- 21 Total Timber Offset Amount (county district only)
- 22 Timber Tax Rate (line 21 divided by line 17)
- 23 Billing Rate (line 18 minus line 22)
- 24 Calculated Tax for Extension for District (line 23 x line 17)
- 24a Gain from UR Division of Tax Rate Truncation
- 24b Gain or Loss from UR Division of Tax Across Counties
- 24c Net Tax for Extension (19+24a+24b)
- 25 Actual Tax Extended for District
- 26 District's Gain/Loss from Individual Extension (25 24c)
- 27 District's Compression Loss (enter as a negative number)
- 28 DISTRICT TAXES IMPOSED (line 24c+line 26+line 27)

Additional Taxes/Penalties

- 29 Farmland (ORS 308A.703)
- 30 Forestland (ORS 308A.703)
- 31 Small Tract Forestland (STF) (ORS 308A.703)
- 32 Open Space (ORS 308.770)
- 33
- 34 Historic Property (ORS 358.525)
- 35 Other_
- 36 Late Filing Fee County Only (ORS 308.302)
- 37 Roll Corrections (ORS 311.206), including omitted property/other roll corrections, but excluding roll corrections under ORS 311.208.
- 38 TOTAL ADDITIONAL TAXES/PENALTIES (lines 29 thru 37)
- 39 TOTAL TO BE RECEIVED (line 28 plus line 38)

40 Percentage Schedule (ORS 311.390)

-				-
iside M5 Limit	Inside M5 Limit	Inside M5 Limit	Outside M5 Limit	TOTAL
	AFTER		AFTER	
Permanent	Local Option	"Gap" Bonds or UR Special Levy	Bonds	

340117000

West Linn-Wilsonville School District - After (84)

Clackamas

	-			-
		-		-
		-		-
			30,204,461.00	30,204,461.00
-	-	-	30,204,461.00	30,204,461.00

-	-	-	29,880,314.80	29,880,314.80
-	-	-	324,146.20	324,146.20

-	1.5000	-	3.3312	4.8312
-	145,958.16	-	324,143.89	470,102.05
-	-	-	2.31	2.31
-	-	-	-	-
-	-	-	-	-
-	145,958.16	-	324,143.89	470,102.05
-	145,958.35	-	324,143.85	470,102.20
-	0.19	-	(0.04)	0.15
-	(33,220.55)	-		(33,220.55)
-	112,737.80	-	324,143.85	436,881.65

					-
					-
					-
					-
					-
					-
					-
- <u>- 112,737.80</u> - <u>324,143.85</u> 436,881.65					-
- 112,737.80 - 324,143.85 436,881.65					-
- <u>112,737.80</u> - <u>324,143.85</u> 436,881.65					
- <u>112,737.80</u> - <u>324,143.85</u> 436,881.65					
- <u>112,737.80</u> - <u>324,143.85</u> <u>436,881.65</u>					-
	-	112,737.80	-	324,143.85	436,881.65

Tax Year 2020-21

NOTE: Where urban renewal increment value impacts the district, report any reduced rate levies on a separate table 4a. **County: Washington**

- 1 Taxing District Code
- 2 Taxing District Name (Co. No.)

3 Counties in which District lies

Grand Total

Multnomah-Clackamas-Tillamook-Yamhill-Polk-Columbia-Clatsop-Benton-Marion-Linn

				"Gap" Bonds or		
		Permanent	Local Option	UR Special Levy	Bonds	
4 Levy Approved Befor	r <u>e</u> or <u>After</u> 10/6/01					
		Inside M5 Limit	Inside M5 Limit	Inside M5 Limit	Outside M5 Limit	TOTAL
Ad Valorem Tax Lev	vies					
5 Permanent Levy (if d	lollar amount)	5,976,108.00				5,976,108.00
6 Local Option Levy (ii	f dollar amount)		-			-
7 "GAP" Bond Levy				182,346,015.00		182,346,015.00
8 Urban Renewal Spec	cial Levy			-		-
9 Bond Levy					539,055,083.00	539,055,083.00
10 TOTAL DOLLAR LEV	Y (add lines 5 thru 9)	5,976,108.00	-	182,346,015.00	539,055,083.00	727,377,206.00

_

Adjustments	
-------------	--

- 11 Amount Raised in Other Counties
- 12 NET DOLLAR LEVY FOR TAX RATE (line 10 minus line 11)

Taxable Property Value (if an urban renewal plan is involved, report reduced rate levies separately)

5,976,108.00

- 13 Total Assessed Value
- 14 Add: Non-Profit Housing Value
- 15 Add: Fish and Wildlife Value
- 16 Subtract: Urban Renewal Increment (amt. used only)
- 17 VALUE TO COMPUTE THE TAX RATE

Tax Computations

- 18 Tax Rate (for dollar levies, line 12 divided by line 17)
- 19 Amount Tax Rate Will Raise (line 17 times line 18)
- 20 Truncation Loss (for dollar levies only) (line 19 minus line 12)
- 21 Total Timber Offset Amount (county district only)
- 22 Timber Tax Rate (line 21 divided by line 17)
- 23 Billing Rate (line 18 minus line 22)
- 24 Calculated Tax for Extension for District (line 23 x line 17)
- 24a Gain from UR Division of Tax Rate Truncation
- 24b Gain or Loss from UR Division of Tax Across Counties
- 24c Net Tax for Extension (19 + 24a + 24b)
- 25 Actual Tax Extended for District
- 26 District's Gain/Loss from Individual Extension (25 24c)
- 27 District's Compression Loss (enter as a negative number)
- 28 DISTRICT TAXES IMPOSED (line 24c+line 26+line 27)

Additional Taxes/Penalties

- 29 Farmland (ORS 308A.703)
- 30 Forestland (ORS 308A.703)
- 31 Small Tract Forestland (STF) (ORS 308A.703)
- 32 Open Space (ORS 308.770)
- 33
- 34 Historic Property (ORS 358.525)
- 35 Other
- 36 Late Filing Fee County Only (ORS 308.302)
- 37 Roll Corrections (ORS 311.206), including omitted property/other roll corrections, but excluding roll corrections under ORS 311.208.
- 38 TOTAL ADDITIONAL TAXES/PENALTIES (lines 29 thru 37)
- 39 TOTAL TO BE RECEIVED (line 28 plus line 38)

40 Percentage Schedule (ORS 311.390)

127.7355	18.9956	2.9598	31.2918	180.9827
828,244,377.62	177,556,879.21	509,792.34	238,159,580.51	1,244,470,629.67
6,914.45	-	0.27	13,084.86	19,999.58
26,043.00	-	-	1,558.85	27,601.85
(398,977.11)	-	(52,326.14)	(44,938.01)	(496,241.26)
827,871,443.51	177,556,879.21	457,466.20	238,116,201.35	1,244,001,990.26
827,913,054.24	177,557,023.88	457,466.01	238,116,226.26	1,244,043,770.39
41,610.73	144.67	(0.19)	24.91	41,780.13
(2,066,914.76)	(8,141,361.72)	(2,389.47)		(10,210,665.95)
825,846,139.48	169,415,662.16	455,076.54	238,116,226.26	1,233,833,104.44

181,870,980.18

475,034.82

300,882,417.63

238,172,665.37

482,753,397.81

244,623,808.19

1,446,955,729,149

14,494,538,291

1,432,461,190,858

				1,742,700.61
				312,733.74
				5,705.00
				-
				-
				-
				1,317,752.32
				1,051,478.32
				4,430,369.99
825,846,139.48	169,415,662.16	455,076.54	238,116,226.26	1,238,263,474.43
-				

SAL Table 5 -- Summary of Special Assessments, Fees, and Charges Tax Year 2020-21

County: Washington

District or Assessment Name	(1)	(2)	(3)	(4)	(5)	(9)
(Do not include any assessments shown on Table 4a)	Amount Extended Inside Measure 5 Limits	Amount Extended Outside Measure 5 Limits	Total Extended (1) + (2)	Loss Due To Compression	Amount Imposed (3) - (4)	Percentage Schedule (Optional, see instructions)
DD#7 - Drainage District - #7	2,999.74	0.00	2,999.74	00.0	2,999.74	0.000002384543
FP - Service District - Fire Patrol	0.00	200,635.92	200,635.92	0.00	200,635.92	0.000159488825
FPSC - Service District - Fire Patrol	00.0	61,180.00	61,180.00	0.00	61,180.00	0.000048632998
METZP - LID - Metzger Park	158,993.86	0.00	158,993.86	0.00	158,993.86	0.000126386860
MHRF - Fee - Mfd Dwelling	18,040.00	0.00	18,040.00	10.07	18,029.93	0.000014332291
RDMLID - LID - Road Maintenance	28,158.00	0.00	28,158.00	1,462.87	26,695.13	0.000021220402
SDL - Service District - Street Lighting	2,029,699.74	0.00	2,029,699.74	395.32	2,029,304.42	0.001613127788
Banks UR	59,175.04	0.00	59,175.04	0.00	59,175.04	0.000047039222
Beaverton UR	4,976,517.35	0.00	4,976,517.35	0.00	4,976,517.35	0.003955916295
Cornelius UR	53,531.68	0.00	53,531.68	0.00	53,531.68	0.000042553222
Forest Grove UR	522,713.14	0.00	522,713.14	0.00	522,713.14	0.000415513357
Hillsboro UR	5,717,033.64	0.00	5,717,033.64	0.00	5,717,033.64	0.004544564993
North Plains UR	711,104.03	0.00	711,104.03	0.00	711,104.03	0.000565268404
Sherwood UR	2,915,105.54	0.00	2,915,105.54	0.00	2,915,105.54	0.002317265810
Tigard UR	1,451,018.95	0.00	1,451,018.95	0.00	1,451,018.95	0.001153439063
Lake Oswego UR	9,512.33	0.00	9,512.33	0.00	9,512.33	0.000007561509
Wilsonville UR	572,077.30	0.00	572,077.30	0.00	572,077.30	0.000454753747
Portland UR	245,534.85	0.00	245,534.85	1,045.17	244,489.68	0.000194348907
	19,471,215.19	261,815.92	19,733,031.11	2,913.43	19,730,117.68	0.015683798236

01.03	Washington County				
01.03	Washington County				
-		-	2.8884	0.0674	2.9558
-	Hillsboro School District	4.9749	-	2.2755	7.2504
	Metro	-	0.1926	0.3974	0.5900
	NW Regional ESD	0.1538	-	-	0.1538
	Port of Portland	-	0.0701	-	0.0701
	Portland Community College	0.2828	-	0.3970	0.6798
	Tri-Met	-	-	-	-
	Tualatin Soil & Water District	-	0.0854	-	0.0854
-	Tualatin Valley Fire & Rescue	-	1.9752	0.1415	2.1167
	Total Tax Rate	5.4115	5.2117	3.2788	13.9020
-	Assessed Value	\$1,001,450			
01.04	Washington County	-	2.8884	0.0674	2.9558
	Hillsboro School District	4.9749	-	2.2755	7.2504
	NW Regional ESD	0.1538	-	-	0.1538
	Port of Portland	-	0.0701	-	0.0701
	Portland Community College	0.2828	-	0.3970	0.6798
	Tri-Met	_	_	-	_
	Tualatin Soil & Water District	_	0.0854	-	0.0854
	Tualatin Valley Fire & Rescue	_	1.9752	0.1415	2.1167
-					
	Total Tax Rate	5.4115	5.0191	2.8814	13.3120
	Assessed Value	\$60,438,556			
01.06	Washington County		2.8884	0.0674	2.9558
01.00	Hillsboro School District	4.9749	-	2.2755	7.2504
		0.1538		2.2755	0.1538
-	NW Regional ESD Port of Portland	-	- 0.0701	-	0.1538
-	Portland Community College	0.2828	-	0.397	0.6798
-	Tualatin Soil & Water District	-	0.0854	-	0.0798
-					
	Tualatin Valley Fire & Rescue	-	1.9752	0.1415	2.1167
	Total Tax Rate	5.4115	5.0191	2.8814	13.312

ax Code	District	School	Government	Unlimited	Total
I					
001.07	Washington County	-	2.8884	0.0674	2.9558
	Enhanced Sheriff Patrol	-	1.3165	-	1.3165
	Hillsboro School District	4.9749	-	2.2755	7.2504
	NW Regional ESD	0.1538	-	-	0.1538
	Port of Portland	-	0.0701	-	0.0701
	Portland Community College	0.2828	-	0.397	0.6798
	Tri-Met	-	-	-	-
	Tualatin Soil & Water District	-	0.0854	-	0.0854
	Tualatin Valley Fire & Rescue	-	1.9752	0.1415	2.1167
	Tualatin Valley Water District	-	-	-	-
	Urban Road Maintenance	-	0.2456	-	0.2456
	Total Tax Rate	5.4115	6.5812	2.8814	14.8741
	Assessed Value	\$45,800	0.3012	2.0014	14.0741
001.12	Washington County	-	2.8093	0.0674	2.8767
	City of Hillsboro	-	5.2614	-	5.2614
	Clean Water Services	-	-	-	-
	Hillsboro School District	4.7805	-	2.2755	7.0560
	Metro	-	0.1893	0.3974	0.5867
	NW Regional ESD	0.1485	-	-	0.1485
	Port of Portland	-	0.0677	-	0.0677
	Portland Community College	0.2730	-	0.3970	0.6700
	Tri-Met	-	-	-	-
	Tualatin Soil & Water District	-	0.0825	-	0.0825
	Urban Renewal - Hillsboro	-	0.4223	-	0.4223
	Total Tax Rate	5.2020	8.8325	3.1373	17.1718
	Assessed Value	\$2,796,946,062			
001.13	Washington County	-	2.8884	0.0674	2.9558
-	Clean Water Services	-	-	-	-
	Enhanced Sheriff Patrol	-	1.3165	-	1.3165
	Hillsboro School District	4.9749	-	2.2755	7.2504
	Metro	-	0.1926	0.3974	0.5900
	NW Regional ESD	0.1538	-	-	0.1538
	Port of Portland	-	0.0701	-	0.0701
	Portland Community College	0.2828	-	0.3970	0.6798
	Tri-Met	-	-	-	-
	Tualatin Soil & Water District	-	0.0854	-	0.0854
	Tualatin Valley Fire & Rescue	-	1.9752	0.1415	2.1167
	Urban Road Maintenance		0.2456	-	0.2456
	Total Tax Rate	5.4115	6.7738	3.2788	15.4641

ax Code	District	School	Government	Unlimited	Total
001.15	Washington County	-	2.8884	0.0674	2.9558
	Clean Water Services	_	_	-	_
	Enhanced Sheriff Patrol	_	1.3165	-	1.3165
	Hillsboro School District	4.9749	-	2.2755	7.2504
	Metro	-	0.1926	0.3974	0.5900
	NW Regional ESD	0.1538	_	_	0.1538
	Port of Portland	-	0.0701	-	0.0701
	Portland Community College	0.2828	_	0.3970	0.6798
	Tri-Met	-	-	-	-
	Tualatin Soil & Water District	-	0.0854	-	0.0854
	Tualatin Valley Fire & Rescue	-	1.9752	0.1415	2.1167
	Urban Road Maintenance	-	0.2456	-	0.2456
	Total Tax Rate	5.4115	6.7738	3.2788	15.4641
I	Assessed Value	\$20,000			
		, ,,,,,			
001.16	Washington County	-	2.8093	0.0674	2.8767
	City of Hillsboro	-	5.2614	-	5.2614
	Clean Water Services	-	_	-	-
	Hillsboro School District	4.7805	_	2.2755	7.0560
	NW Regional ESD	0.1485	_	-	0.1485
	Port of Portland	_	0.0677	-	0.0677
	Portland Community College	0.2730	_	0.3970	0.6700
	, c	-	_	-	-
	Tualatin Soil & Water District	-	0.0825	-	0.0825
	Tualatin Valley Water District	-	_	-	-
	Urban Renewal - Hillsboro	-	0.4190	-	0.4190
	Total Tax Rate	5.2020	8.6399	2.7399	16.5818
	Assessed Value	\$2,602,070			
		1		1	
001.17	Washington County	-	2.8093	0.0674	2.8767
	City of Hillsboro	-	5.2614	-	5.2614
	Clean Water Services	-	-	-	-
	Hillsboro School District	4.7805	-	2.2755	7.0560
	Metro	-	0.1893	0.3974	0.5867
	NW Regional ESD	0.1485	-	-	0.1485
	Port of Portland	-	0.0677	-	0.0677
	Portland Community College	0.2730	-	0.3970	0.6700
	Tri-Met	-	-	-	-
	Tualatin Soil & Water District	-	0.0825	-	0.0825
	Tualatin Valley Water District	-	-	-	-
	Urban Renewal - Hillsboro	-	0.4223	-	0.4223
	Total Tau Data	E 3030	0.0325	2 4 2 7 2	47 4740
	Total Tax Rate	5.2020	8.8325	3.1373	17.1718

x Code	District	School	Government	Unlimited	Total
01.19	Washington County	-	2.8093	0.0674	2.8767
	City of Hillsboro	-	5.2614	-	5.2614
	Hillsboro School District	4.7805	-	2.2755	7.0560
	Metro	-	0.1893	0.3974	0.5867
	NW Regional ESD	0.1485	-	-	0.1485
	Port of Portland	-	0.0677	-	0.0677
	Portland Community College	0.2730	-	0.3970	0.6700
	Tualatin Soil & Water District	-	0.0825	-	0.0825
	Urban Renewal - Hillsboro	-	0.4223	-	0.4223
	Tabel Tau Data	5 2020	0.0335	2 4 2 2	47 4740
	Total Tax Rate Assessed Value	5.2020 \$132,970	8.8325	3.1373	17.1718
		<i>Ţ</i> Ţ <i>ŢŢŢŢŢŢŢŢŢŢŢŢ</i>			
01.20	Washington County	-	2.8884	0.0674	2.9558
	Hillsboro School District	4.9749	-	2.2755	7.2504
	Metro	-	0.1926	0.3974	0.5900
	NW Regional ESD	0.1538	-	-	0.1538
	Port of Portland	-	0.0701	-	0.0701
	Portland Community College	0.2828	-	0.3970	0.6798
	Tualatin Soil & Water District	-	0.0854	-	0.0854
	Tualatin Valley Fire & Rescue	-	1.9752	0.1415	2.1167
	Total Tax Rate	5.4115	5.2117	3.2788	13.9020
	Assessed Value	\$17,211,749	5.2117	3.2700	13.3020
01.23	Washington County		2.8884	0.0674	2.0559
01.23	Washington County Hillsboro School District	4.9749	2.0004	2.2755	2.9558 7.2504
	NW Regional ESD	0.1538	-	-	0.1538
	Port of Portland	-	0.0701		0.1338
	Portland Community College	0.2828	-	0.3970	0.6798
	Tri-Met	-	_	-	-
	Tualatin Soil & Water District	-	0.0854	-	0.0854
	Tualatin Valley Fire & Rescue	_	1.9752	0.1415	2.1167
	Total Tax Rate	5.4115	5.0191	2.8814	13.3120

01.24	Washington County Hillsboro School District	-			
			2.8884	0.0674	2.9558
-		4.9749	2.0004	2.2755	7.2504
-	NW Regional ESD	0.1538		-	0.1538
	Port of Portland	-	0.0701		0.1338
	Portland Community College	0.2828	-	0.3970	0.6798
	Tualatin Soil & Water District	-	0.0854	-	0.0854
	Tualatin Valley Fire & Rescue		1.9752	0.1415	2.1167
-					
	Total Tax Rate	5.4115	5.0191	2.8814	13.3120
	Assessed Value	\$197,680,774	· · · · ·		
01.25	Washington County	-	2.8884	0.0674	2.9558
	Hillsboro School District	4.9749	-	2.2755	7.2504
	NW Regional ESD	0.1538		2.2755	0.1538
	Port of Portland	-	0.0701		0.1338
	Portland Community College	0.2828	-	0.3970	0.6798
	Tualatin Soil & Water District	-	0.0854	-	0.0854
	Tualatin Valley Fire & Rescue		1.9752	0.1415	2.1167
	Total Tax Rate	5.4115	5.0191	2.8814	13.3120
	Assessed Value	\$1,665,237	· · ·		
01.26	Washington County	-	2.8884	0.0674	2.9558
	Hillsboro School District	4.9749	-	2.2755	7.2504
	NW Regional ESD	0.1538	_	-	0.1538
	Port of Portland	-	0.0701	-	0.0701
	Portland Community College	0.2828	-	0.3970	0.6798
	Tualatin Soil & Water District	-	0.0854	-	0.0854
	Total Tax Rate	5.4115	3.0439	2.7399	11.1953

ax Code	District	School	Government	Unlimited	Total
001.27	Washington County	-	2.8884	0.0674	2.9558
	Clean Water Services	-	-	-	-
	Enhanced Sheriff Patrol	-	1.3165	-	1.3165
	Hillsboro School District	4.9749	-	2.2755	7.2504
	Metro	-	0.1926	0.3974	0.5900
	NW Regional ESD	0.1538	-	-	0.1538
	Port of Portland	-	0.0701	-	0.0701
	Portland Community College	0.2828	-	0.3970	0.6798
	Tri-Met	-	-	-	-
	Tualatin Soil & Water District	-	0.0854	-	0.0854
	Tualatin Valley Fire & Rescue	-	1.9752	0.1415	2.1167
	Tualatin Valley Water District	-	-	-	-
	Urban Road Maintenance	-	0.2456	-	0.2456
	Total Tax Rate	5.4115	6.7738	3.2788	15.4641
'	Assessed Value	\$2,558,644		· · · ·	
001.28	Washington County	-	2.8884	0.0674	2.9558
001.28	Clean Water Services	_	_	-	-
	Enhanced Sheriff Patrol	_	1.3165	-	1.3165
	Hillsboro School District	4.9749	<u> </u>	2.2755	7.2504
	Metro	-	0.1926	0.3974	0.5900
	NW Regional ESD	0.1538	<u>-</u>	-	0.1538
	Port of Portland	-	0.0701	-	0.0701
	Portland Community College	0.2828	-	0.3970	0.6798
	Tri-Met	-	_	-	-
	Tualatin Soil & Water District	_	0.0854	-	0.0854
	Tualatin Valley Fire & Rescue	_	1.9752	0.1415	2.1167
	Tualatin Valley Water District	_	_	-	_
	Urban Road Maintenance	_	0.2456	-	0.2456
	Total Tax Rate	5.4115	6.7738	3.2788	15.4641
	Assessed Value	\$169,000		0.2100	
		<i>Q103,000</i>			
		1			
001.34	Washington County	-	2.8093	0.0674	2.8767
	City of Hillsboro	-	5.2614	-	5.2614
	Clean Water Services	-	-	-	-
	Hillsboro School District	4.7805	-	2.2755	7.0560
	Metro	-	0.1893	0.3974	0.5867
	NW Regional ESD	0.1485	-	-	0.1485
	Port of Portland	-	0.0677	-	0.0677
	Portland Community College	0.2730	-	0.3970	0.6700
	Tri-Met	-	-	-	-
	Tualatin Hills Park & Recreation	-	1.3073	0.2863	1.5936
	Tualatin Soil & Water District	-	0.0825	-	0.0825
	Tualatin Valley Water District	-	-	-	-
	Urban Renewal - Hillsboro	-	0.4223	-	0.4223
	Total Tax Rate	5.2020	10.1398	3.4236	18.7654

ax Code	District	School	Government	Unlimited	Total
001.36	Washington County	-	2.8884	0.0674	2.9558
	Clean Water Services	-	-	-	-
	Enhanced Sheriff Patrol	-	1.3165	-	1.3165
	Hillsboro School District	4.9749	-	2.2755	7.2504
	Metro	-	0.1926	0.3974	0.5900
	NW Regional ESD	0.1538	-	-	0.1538
	Port of Portland	-	0.0701	-	0.0701
	Portland Community College	0.2828	-	0.3970	0.6798
	Tri-Met	-	-	-	-
	Tualatin Hills Park & Recreation	-	1.3073	0.2863	1.5936
	Tualatin Soil & Water District	-	0.0854	-	0.0854
	Tualatin Valley Fire & Rescue	_	1.9752	0.1415	2.1167
	Tualatin Valley Water District	_	-	-	-
	Urban Road Maintenance	_	0.2456	-	0.2456
	Total Tax Rate	5.4115	8.0811	3.5651	17.0577
	Assessed Value	\$124,681,905			
001.37	Washington County		2.8884	0.0674	2.9558
01.57	Clean Water Services	-	-	-	-
	Enhanced Sheriff Patrol	-	1.3165	-	1.3165
	Hillsboro School District	4.9749	-	2.2755	7.2504
			0.1926	0.3974	0.5900
	Metro	-	-	0.3974	
	NW Regional ESD Port of Portland	0.1538		-	0.1538
			0.0701	-	
	Portland Community College	0.2828	-	0.3970	0.6798
	Tri-Met	-			
	Tualatin Hills Park & Recreation	-	1.3073	0.2863	1.5936
	Tualatin Soil & Water District	-	0.0854	-	0.0854
	Tualatin Valley Fire & Rescue	-	1.9752	0.1415	2.1167
	Tualatin Valley Water District	-	-	-	-
	Urban Road Maintenance	-	0.2456	-	0.2456
	Total Tax Rate Assessed Value	5.4115 \$300,939,173	8.0811	3.5651	17.0577
		1			
001.38	Washington County	-	2.8093	0.0674	2.8767
	City of Hillsboro	-	5.2614	-	5.2614
	Clean Water Services	-	-	-	-
	Hillsboro School District	4.7805	-	2.2755	7.0560
	Metro	-	0.1893	0.3974	0.5867
	NW Regional ESD	0.1485	-	-	0.1485
	Port of Portland	-	0.0677	-	0.0677
	Portland Community College	0.2730	-	0.3970	0.6700
	Tri-Met	-	-	-	-
	Tualatin Soil & Water District	-	0.0825	-	0.0825
	Tualatin Valley Water District	-	-	-	-
	Urban Road Maintenance	-	0.2456	-	0.2456
	Urban Renewal - Hillsboro	-	0.4223	-	0.4223
	Total Tax Rate	5.2020	9.0781	3.1373	17.4174

ax Code	District	School	Government	Unlimited	Total
		1			
001.39	Washington County	-	2.8093	0.0674	2.8767
	City of Hillsboro	-	5.2614	-	5.2614
	Clean Water Services	-	-	-	-
	Hillsboro School District	4.7805	-	2.2755	7.0560
	Metro	-	0.1893	0.3974	0.5867
	NW Regional ESD	0.1485	-	-	0.1485
	Port of Portland	-	0.0677	-	0.0677
	Portland Community College	0.2730	-	0.3970	0.6700
	Tri-Met	-	-	-	-
	Tualatin Hills Park & Recreation	-	1.3073	0.2863	1.5936
	Tualatin Soil & Water District	-	0.0825	-	0.0825
	Urban Renewal - Hillsboro	-	0.4223	-	0.4223
	Total Tax Rate	5.2020	10 1309	3.4236	10 7054
			10.1398	3.4236	18.7654
	Assessed Value	\$25,000			
001.41	Washington County	_	2.8884	0.0074	2.0558
001.41	Washington County Hillsboro School District	4.9749	-	0.0674 2.2755	2.9558
			-	-	
	NW Regional ESD Port of Portland	0.1538			0.1538
		-	0.0701	-	0.0701
	Portland Community College Tualatin Soil & Water District	0.2828	- 0.0854	0.3970	0.6798
	Total Tax Rate	5.4115	3.0439	2.7399	11.1953
	Assessed Value	\$630,000			
001.44	Washington County	-	2.8884	0.0674	2.9558
	Hillsboro School District	4.9749	-	2.2755	7.2504
	NW Regional ESD	0.1538	-	-	0.1538
	Port of Portland	-	0.0701	-	0.0701
	Portland Community College	0.2828	-	0.3970	0.6798
	Tri-Met	-	-	-	-
	Tualatin Soil & Water District	-	0.0854	-	0.0854
	Tualatin Valley Fire & Rescue	-	1.9752	0.1415	2.1167
	Tualatin Valley Water District	-		-	-
	Total Tax Rate	5.4115	5.0191	2.8814	13.3120

001.50 W Ci Ci Ci Ci Ci Ci Ci Ci Ci Ci Ci Ci Ci	Vashington County ity of North Plains lean Water Services illsboro School District W Regional ESD ort of Portland ortland Community College ualatin Soil & Water District ualatin Valley Fire & Rescue Irban Renewal - North Plains otal Tax Rate ssessed Value Vashington County ity of North Plains lean Water Services illsboro School District		2.5120 1.8077 - - 0.0584 - 0.0712 1.7198 1.9272 8.0963	0.0674 2.2755 0.3970 - 0.1415 2.8814	2.5794 1.8077 - 6.4174 0.1281 0.0584 0.6325 0.0712 1.8613 1.9272 15.4832
2001.50 W Ci DO1.50 W Ci PC	ity of North Plains lean Water Services illsboro School District W Regional ESD ort of Portland ortland Community College ualatin Soil & Water District ualatin Valley Fire & Rescue rban Renewal - North Plains otal Tax Rate ssessed Value Vashington County ity of North Plains lean Water Services	- - 4.1419 0.1281 - 0.2355 - - - - - - - - - - - - - - - - - -	1.8077 - - - 0.0584 - 0.0712 1.7198 1.9272 8.0963	- - 2.2755 - - 0.3970 - 0.1415 -	1.8077 - 6.4174 0.1281 0.0584 0.6325 0.0712 1.8613 1.9272
001.50 W PC PC PC PC PC PC PC PC PC PC	lean Water Services illsboro School District W Regional ESD ort of Portland ortland Community College ualatin Soil & Water District ualatin Valley Fire & Rescue rban Renewal - North Plains otal Tax Rate ssessed Value Vashington County ity of North Plains lean Water Services	4.1419 0.1281 - 0.2355 - - - - - - - - - - - - - - - - - -	- - 0.0584 - 0.0712 1.7198 1.9272 8.0963	- 2.2755 - - 0.3970 - 0.1415 -	- 6.4174 0.1281 0.0584 0.6325 0.0712 1.8613 1.9272
H N Pro Tu Tu Tu Tu OU.50 W Ci Cl H N Pro Pro	illsboro School District W Regional ESD ort of Portland ortland Community College ualatin Soil & Water District ualatin Valley Fire & Rescue rban Renewal - North Plains otal Tax Rate ssessed Value Vashington County ity of North Plains lean Water Services	4.1419 0.1281 - 0.2355 - - - - - - - - - - - - - - - - - -	- 0.0584 - 0.0712 1.7198 1.9272 8.0963	2.2755 - - 0.3970 - 0.1415 - -	6.4174 0.1281 0.0584 0.6325 0.0712 1.8613 1.9272
001.50 W Ci Pa Do1.50 W Ci Pa Pa	W Regional ESD ort of Portland ortland Community College ualatin Soil & Water District ualatin Valley Fire & Rescue rban Renewal - North Plains otal Tax Rate ssessed Value Vashington County ity of North Plains lean Water Services	0.1281 - 0.2355 - - - - - - - - - - - - -	- 0.0712 1.7198 1.9272 8.0963	- 0.3970 - 0.1415 -	0.1281 0.0584 0.6325 0.0712 1.8613 1.9272
2001.50 W Ci DO1.50 W Ci DO1.50 PC	ort of Portland ortland Community College ualatin Soil & Water District ualatin Valley Fire & Rescue rban Renewal - North Plains otal Tax Rate ssessed Value Vashington County ity of North Plains lean Water Services	- 0.2355 	- 0.0712 1.7198 1.9272 8.0963	- 0.1415 -	0.0584 0.6325 0.0712 1.8613 1.9272
001.50 W Ci Provide State Provide State Prov	ortland Community College ualatin Soil & Water District ualatin Valley Fire & Rescue rban Renewal - North Plains otal Tax Rate ssessed Value Vashington County ity of North Plains lean Water Services	0.2355 - - - - 4.5055 \$8,301,150	- 0.0712 1.7198 1.9272 8.0963	- 0.1415 -	0.6325 0.0712 1.8613 1.9272
001.50 W Ci Pro Pro	ualatin Soil & Water District ualatin Valley Fire & Rescue Irban Renewal - North Plains otal Tax Rate ssessed Value Vashington County ity of North Plains lean Water Services	- - - - - - - - - - - - - - - - - - -	0.0712 1.7198 1.9272 8.0963	- 0.1415 -	0.0712 1.8613 1.9272
001.50 W CCI H N PC	ualatin Valley Fire & Rescue rban Renewal - North Plains otal Tax Rate ssessed Value Vashington County ity of North Plains lean Water Services	- - - 4.5055 \$8,301,150	1.7198 1.9272 8.0963	0.1415 -	1.8613 1.9272
001.50 W CT Cl Hi N Pe	rban Renewal - North Plains otal Tax Rate ssessed Value Vashington County ity of North Plains lean Water Services	4.5055 \$8,301,150	1.9272 8.0963	-	1.9272
001.50 W Ci Cl H N Pe	otal Tax Rate ssessed Value Vashington County ity of North Plains lean Water Services	4.5055 \$8,301,150	8.0963		
2001.50 W CI CI HI N Pe	ssessed Value Vashington County ity of North Plains lean Water Services	\$8,301,150		2.8814	15.4832
2001.50 W Ci Cl Hi N Pe	ssessed Value Vashington County ity of North Plains lean Water Services	\$8,301,150		2.8814	15.4832
001.50 W Ci Cl H N Pc Pc	Vashington County ity of North Plains Iean Water Services				
Ci Cl Hi N Po	ity of North Plains lean Water Services	-			
Ci Cl Hi N Po	ity of North Plains lean Water Services	-	1		
Ci Cl Hi N Po	ity of North Plains lean Water Services	-	2.5120	0.0674	2.5794
CI Hi Po Po	lean Water Services		1.8077	-	1.8077
Hi N' Po		-	_	-	-
N' Po Po		4.1419	-	2.2755	6.4174
Po Po	W Regional ESD	0.1281	_	_	0.1281
Po	ort of Portland		0.0584	-	0.0584
	ortland Community College	0.2355	_	0.3970	0.6325
	ualatin Soil & Water District	_	0.0712	_	0.0712
Т	ualatin Valley Fire & Rescue	_	1.7198	0.1415	1.8613
	rban Renewal - North Plains	-	1.9272	-	1.9272
Т	otal Tax Rate	4.5055	8.0963	2.8814	15.4832
As	ssessed Value	\$24,387,288			
001.53 W	/ashington County	-	2.8093	0.0674	2.8767
Ci	ity of Hillsboro	-	5.2614	-	5.2614
Н	illsboro School District	4.7805	-	2.2755	7.0560
Μ	1etro	-	0.1893	0.3974	0.5867
N	W Regional ESD	0.1485	-	-	0.1485
Po	ort of Portland	-	0.0677	-	0.0677
Po	ortland Community College	0.2730	-	0.3970	0.6700
Tr	ri-Met	-	-	-	-
Т	ualatin Soil & Water District	-	0.0825	-	0.0825
U	rban Renewal - Hillsboro	-	0.4223	-	0.4223
	otal Tax Rate	5.2020	8.8325	3.1373	17.1718

ax Code	District	School	Government	Unlimited	Total
001.54	Washington County	-	2.5120	0.0674	2.5794
	City of North Plains	-	1.8077	-	1.8077
	Clean Water Services	-	-	-	-
	Hillsboro School District	4.1419	-	2.2755	6.4174
	NW Regional ESD	0.1281	-	-	0.1281
	Port of Portland	-	0.0584	-	0.0584
	Portland Community College	0.2355	-	0.3970	0.6325
	Tualatin Soil & Water District	-	0.0712	-	0.0712
	Tualatin Valley Fire & Rescue	-	1.7198	0.1415	1.8613
	Urban Renewal - North Plains	-	1.9272	-	1.9272
	Total Tax Rate	4.5055	8.0963	2.8814	15.4832
	Assessed Value	\$69,529,040	0.0505	2.0014	13.4032
		<i>\$03,323,040</i>			
001.58	Washington County	-	2.8093	0.0674	2.8767
	City of Hillsboro	-	5.2614	-	5.2614
	Clean Water Services	-	-	-	-
	Hillsboro School District	4.7805	-	2.2755	7.0560
	Metro	-	0.1893	0.3974	0.5867
	NW Regional ESD	0.1485	-	-	0.1485
	Port of Portland	-	0.0677	-	0.0677
	Portland Community College	0.2730	-	0.3970	0.6700
	Tualatin Soil & Water District	-	0.0825	-	0.0825
	Tualatin Valley Water District	-	-	-	-
	Urban Renewal - Hillsboro	-	0.4223	-	0.4223
	Total Tax Rate	5.2020	8.8325	3.1373	17.1718
	Assessed Value	\$12,000			
001.61	Washington County	_	2.8093	0.0674	2.8767
	City of Hillsboro		5.2614		5.2614
	Clean Water Services	-	-	-	-
	Hillsboro School District	4.7805		2.2755	7.0560
	Metro	-	0.1893	0.3974	0.5867
	NW Regional ESD	0.1485	-	-	0.1485
	Port of Portland	-	0.0677	-	0.0677
	Portland Community College	0.2730	-	0.3970	0.6700
	Tualatin Soil & Water District	-	0.0825	-	0.0825
	Urban Renewal - Hillsboro	-	0.4223		0.4223
	Total Tax Rate	5.2020	8.8325	3.1373	17.1718

x Code	District	School	Government	Unlimited	Total
		1	0.0000	0.0674	2 07 07
07.01	Washington County	-	2.8093	0.0674	2.8767
	City of Hillsboro	-	5.2614	-	5.2614
	Clean Water Services	-	-	-	-
	Hillsboro School District	4.7805	-	2.2755	7.0560
	Metro	-	0.1893	0.3974	0.5867
	NW Regional ESD	0.1485	-	-	0.1485
	Port of Portland	-	0.0677	-	0.0677
	Portland Community College	0.2730	-	0.3970	0.6700
	Tri-Met	-	-	-	-
	Tualatin Soil & Water District	-	0.0825	-	0.0825
	Urban Renewal - Hillsboro	-	0.4223	-	0.4223
	Total Tax Rate	5.2020	8.8325	3.1373	17.1718
	Assessed Value	\$4,982,327,728			
07.02	Washington County	-	2.8884	0.0674	2.9558
007.02	Cornelius Rural Fire District	-	0.6164	-	0.6164
	Hillsboro School District	4.9749	-	2.2755	7.2504
	NW Regional ESD	0.1538	_	-	0.1538
	Port of Portland	-	0.0701	-	0.0701
	Portland Community College	0.2828	_	0.3970	0.6798
	Tualatin Soil & Water District	-	0.0854	-	0.0854
	Total Tax Rate	5.4115	3.6603	2.7399	11.8117
	Assessed Value	\$85,125,619	3.0003	2.7355	11.0117
07.03	Washington County	_	2.8884	0.0674	2.9558
07.03	Forest Grove Rural Fire District	-	1.2766	-	1.2766
	Hillsboro School District	4.9749	-	2.2755	7.2504
	NW Regional ESD	0.1538		-	0.1538
	Port of Portland	-	0.0701	-	0.1558
	Portland Community College	0.2828	-	0.3970	0.6798
	Tualatin Soil & Water District	-	0.0854	-	0.0798
			0.0834	-	0.0834
	T-t-IT-u D-t		1 2207	2 7200	
	Total Tax Rate	5.4115	4.3205	2.7399	12.4719

ax Code	District	School	Government	Unlimited	Total
007.04	Washington County	-	2.8884	0.0674	2.9558
	Forest Grove Rural Fire District	-	1.2766	-	1.2766
	Hillsboro School District	4.9749	-	2.2755	7.2504
	NW Regional ESD	0.1538	-	-	0.1538
	Port of Portland	-	0.0701	-	0.0701
	Portland Community College	0.2828	-	0.3970	0.6798
	Tri-Met	-	-	-	-
	Tualatin Soil & Water District	-	0.0854	-	0.0854
	Total Tax Rate	5.4115	4.3205	2.7399	12.4719
	Assessed Value	\$106,010			
07.05	Washington County	-	2.8884	0.0674	2.9558
	Gaston Rural Fire District	-	1.7621	-	1.7621
	Hillsboro School District	4.9749	_	2.2755	7.2504
	NW Regional ESD	0.1538	_	-	0.1538
	Port of Portland	-	0.0701	-	0.0701
	Portland Community College	0.2828	-	0.3970	0.6798
	Tualatin Soil & Water District	-	0.0854	-	0.0854
	Total Tax Rate	5.4115	4.8060	2.7399	12.9574
	Assessed Value	-			
007.10	Washington County	-	2.8884	0.0674	2.9558
	Hillsboro School District	4.9749	-	2.2755	7.2504
	Metro	-	0.1926	0.3974	0.5900
	NW Regional ESD	0.1538	-	-	0.1538
	Port of Portland	-	0.0701	-	0.0701
	Portland Community College	0.2828	-	0.3970	0.6798
	Tri-Met	-	-	-	-
	Tualatin Soil & Water District	-	0.0854	-	0.0854
	Total Tax Rate	5.4115	3.2365	3.1373	11.7853

x Code	District	School	Government	Unlimited	Total
07.11	Washington County	-	2.8884	0.0674	2.9558
	Clean Water Services	-	-	-	-
	Cornelius Rural Fire District	-	0.6164	-	0.6164
	Enhanced Sheriff Patrol	-	1.3165	-	1.3165
	Hillsboro School District	4.9749	-	2.2755	7.2504
	Metro	-	0.1926	0.3974	0.5900
	NW Regional ESD	0.1538	-	-	0.1538
	Port of Portland	-	0.0701	-	0.0701
	Portland Community College	0.2828	-	0.3970	0.6798
	Tri-Met	-	-	-	-
	Tualatin Soil & Water District	-	0.0854	-	0.0854
	Urban Road Maintenance	-	0.2456	-	0.2456
	Total Tax Rate	5.4115	5.4150	3.1373	13.9638
	Assessed Value	\$343,880			
07.12	Washington County	-	2.8884	0.0674	2.9558
07.12	Hillsboro School District	4.9749	-	2.2755	7.2504
	NW Regional ESD	0.1538		-	0.1538
	Port of Portland	-	0.0701		0.1558
	Portland Community College	0.2828	-	0.3970	0.6798
	Tri-Met	-	-	0.3970	-
	Tualatin Soil & Water District	-	0.0854	-	0.0854
	Tualatin Valley Fire & Rescue	-	1.9752	0.1415	2.1167
			1.3732	0.1415	2.1107
	Total Tax Rate	5.4115	5.0191	2.8814	13.3120
	Assessed Value	\$600,540		I	
07.13	Washington County	-	2.8884	0.0674	2.9558
	Banks Rural Fire District	-	2.0531	0.4538	2.5069
	Hillsboro School District	4.9749	-	2.2755	7.2504
	NW Regional ESD	0.1538	-	-	0.1538
	Port of Portland	-	0.0701	-	0.0701
	Portland Community College	0.2828	-	0.3970	0.6798
	Tualatin Soil & Water District	-	0.0854	-	0.0854
	Total Tax Rate	5.4115	5.0970	3.1937	13.7022

ax Code	District	School	Government	Unlimited	Total		
007.16	Washington County	-	2.8884	0.0674	2.9558		
	Clean Water Services	_	_	-	_		
	Enhanced Sheriff Patrol	-	1.3165	-	1.3165		
	Hillsboro School District	4.9749	-	2.2755	7.2504		
	Metro	-	0.1926	0.3974	0.5900		
	NW Regional ESD	0.1538	_	-	0.1538		
	Port of Portland	-	0.0701	-	0.0701		
	Portland Community College	0.2828	_	0.3970	0.6798		
	Tri-Met	_	_	-	_		
	Tualatin Soil & Water District	_	0.0854	-	0.0854		
	Tualatin Valley Fire & Rescue	-	1.9752	0.1415	2.1167		
	Urban Road Maintenance	_	0.2456	-	0.2456		
	Total Tax Rate	5.4115	6.7738	3.2788	15.4641		
l	Assessed Value	\$4,085,882					
07.17	Washington County	-	2.8884	0.0674	2.9558		
	Enhanced Sheriff Patrol	-	1.3165	-	1.3165		
	Hillsboro School District	4.9749	-	2.2755	7.2504		
	NW Regional ESD	0.1538	_	-	0.1538		
	Port of Portland	-	0.0701	-	0.0701		
	Portland Community College	0.2828	_	0.3970	0.6798		
	Tri-Met	-	-	-	-		
	Tualatin Soil & Water District	-	0.0854	-	0.0854		
	Tualatin Valley Fire & Rescue	-	1.9752	0.1415	2.1167		
	Urban Road Maintenance	-	0.2456	-	0.2456		
	Total Tax Rate	5.4115	6.5812	2.8814	14.8741		
	Assessed Value	alue \$12,470,873					
07.18	Washington County	-	2.8884	0.0674	2.9558		
	Clean Water Services	-	-	-	-		
	Cornelius Rural Fire District	-	0.6164	-	0.6164		
	Hillsboro School District	4.9749	-	2.2755	7.2504		
	Metro	-	0.1926	0.3974	0.5900		
	NW Regional ESD	0.1538	-	-	0.1538		
	Port of Portland	-	0.0701	-	0.0701		
	Portland Community College	0.2828	-	0.3970	0.6798		
	Tri-Met	-	-	-	-		
	Tualatin Soil & Water District	-	0.0854	-	0.0854		
	Total Tax Rate	5.4115	3.8529	3.1373	12.4017		

City of Clear Hillst Metro NW R Port of Portla Tri-M Tuala Total Asses D07.20 Wash Hillst Metro NW R Port of Portla Tri-M Tuala	tegional ESD of Portland and Community College et tin Soil & Water District Tax Rate sed Value ington County poro School District o tegional ESD of Portland and Community College	 - - 4.9696 - 0.1530 - 0.2814 - 0.2814 - - 5.4040 \$200,202,248 	2.8766 4.4496 - - 0.1921 - 0.0698 - - 0.0850 - 0.0850 - - - 0.0850 - - - 0.0850 - - - - 0.0850 - - - - - - - - - - - - - - - - - - -	0.0674 - - 2.2755 0.3974 - - 0.3970 - - 3.1373 0.0674 2.2755 0.3974 - - 0.3970 - - 0.3970 - - - 0.3970	2.9440 4.4496 - 7.2451 0.5895 0.1530 0.0698 0.6784 - 0.0850 - 16.2144 16.2144 2.9558 7.2504 0.5900 0.1538 0.0701 0.6798
City of Clear Hillst Metro NW R Port of Portla Tri-M Tuala Total Asses D07.20 Wash Hillst Metro NW R Port of Portla Tri-M Tuala	of Cornelius of Water Services of Cornelius of Water Services of Portland of Portland of Community College et tin Soil & Water District of tington County of School District of tegional ESD of Portland of Portland of Community College et tin Soil & Water District	 - 4.9696 - 0.1530 - 0.2814 - 0.2814 - 5.4040 \$200,202,248 \$200,202,248 1 4.9749 - 0.1538 - 0.1538 - 0.2828 	4.4496 	- 2.2755 0.3974 - - 0.3970 - - 3.1373 0.0674 2.2755 0.3974 - - - 0.3970	4.4496 - 7.2451 0.5895 0.1530 0.0698 0.6784 - 0.0850 16.2144 2.9558 7.2504 0.5900 0.1538 0.0701 0.6798
Clear Hillst Metro NW P Port o Portla Tri-M Tuala Total Asses D07.20 Wash Hillst Metro NW P Port o Portla Tri-M Tuala	a Water Services poro School District p Regional ESD of Portland and Community College et tin Soil & Water District mington County poro School District p Regional ESD of Portland and Community College et tin Soil & Water District	- 0.1530 - 0.2814 - 0.2814		- 2.2755 0.3974 - - 0.3970 - - - 3.1373 3.1373 0.0674 2.2755 0.3974 - - - 0.3970	- 7.2451 0.5895 0.1530 0.0698 0.6784 - 0.0850 - - 0.0850 - - 2.9558 7.2504 0.5900 0.1538 0.0701 0.6798
DO7.20 Wash Hillst Metro Portla Tri-M Tuala Asses Wash Hillst Metro NW R Port o Portla Tri-M Tuala	boro School District	- 0.1530 - 0.2814 - 0.2814	- 0.1921 0.0698 - 0.0698 - 0.0850 0.0850 0.0850 0.0850 0.0850 0.0850 0.0850 0.0926 - 0.1926 - 0.0.701 0.0701 - 0.0701	0.3974 - - 0.3970 - - 3.1373 0.0674 2.2755 0.3974 - - - 0.3970	0.5895 0.1530 0.0698 0.6784 - 0.0850 - 16.2144 2.9558 7.2504 0.5900 0.1538 0.0701 0.6798
007.20 Wash Hillsb Metro Port o Portla Tri-M Tuala	Description Regional ESD of Portland and Community College et tin Soil & Water District Tax Rate sed Value nington County poro School District poro School District	- 0.1530 - 0.2814 - 0.2814	0.1921 - 0.0698 - 0.0850 0.0850 7.6731 7.6731 2.8884 - 0.1926 - 0.1926 - 0.0701 -	0.3974 - - 0.3970 - - 3.1373 0.0674 2.2755 0.3974 - - - 0.3970	0.5895 0.1530 0.0698 0.6784 - 0.0850 - 16.2144 2.9558 7.2504 0.5900 0.1538 0.0701 0.6798
007.20 Wash Hillst Metro NW R Port of Tri-M Asses Wash Hillst Metro NW R Port of Portla Tri-M Tuala	tegional ESD of Portland and Community College et tin Soil & Water District Tax Rate sed Value inington County boro School District o tegional ESD of Portland and Community College et tin Soil & Water District	0.1530 - 0.2814 - - - - - - - - - - - - -		- 0.3970 - - - 3.1373 0.0674 2.2755 0.3974 - - 0.3970	0.1530 0.0698 0.6784 - 0.0850 16.2144 2.9558 7.2504 0.5900 0.1538 0.0701 0.6798
Port of Portla Tri-M Tuala Total Asses 007.20 Wash Hillst Metro NW R Port of Portla Tri-M Tuala	of Portland and Community College et tin Soil & Water District Tax Rate sed Value nington County poro School District o tegional ESD of Portland and Community College et tin Soil & Water District	□ - 0.2814 □	0.0698 	0.3970 - - 3.1373 0.0674 2.2755 0.3974 - - 0.3970	0.0698 0.6784 - 0.0850 16.2144 2.9558 7.2504 0.5900 0.1538 0.0701 0.6798
007.20 Wash Hillst NW R Porta 7007.20 Wash Hillst Metro NW R Port o Porta Tri-M Tuala	and Community College et tin Soil & Water District Tax Rate sed Value nington County poro School District o tegional ESD of Portland and Community College et tin Soil & Water District	0.2814 - - - - - - - - - - 4.9749 - - 0.1538 - 0.2828	- 0.0850 7.6731 7.6731 2.8884 - 0.1926 - 0.0701 - 0.0701 -	0.3970 - - 3.1373 0.0674 2.2755 0.3974 - - 0.3970	0.6784 - 0.0850 16.2144 2.9558 7.2504 0.5900 0.1538 0.0701 0.6798
007.20 Wash Hillsb Metro NW R Port o Portla Tri-M Tuala	et tin Soil & Water District Tax Rate sed Value hington County boro School District boro School District boro School District boro School District boro School District boro School District boro School District		- 0.0850 7.6731 7.6731 2.8884 - 0.1926 - 0.0701 - 0.0701	- - 3.1373 0.0674 2.2755 0.3974 - - 0.3970	- 0.0850 16.2144 2.9558 7.2504 0.5900 0.1538 0.0701 0.6798
007.20 Wash Hillst Metro NW R Port o Portla Tri-M Tuala	tin Soil & Water District Tax Rate sed Value ington County poro School District poro School District poro School District poro School District portland and Community College et tin Soil & Water District	5.4040 \$200,202,248 ↓	0.0850 7.6731 2.8884 - 0.1926 - 0.0701 -	3.1373 0.0674 2.2755 0.3974 - - 0.3970	0.0850 16.2144 2.9558 7.2504 0.5900 0.1538 0.0701 0.6798
007.20 Wash Hillst Metro NW R Port o Portla Tri-M Tuala	Tax Rate sed Value sington County poro School District	5.4040 \$200,202,248 ↓	7.6731 7.6731 2 .8884 - 0.1926 - 0.0701 - 0.0701 - 1	3.1373 0.0674 2.2755 0.3974 - - 0.3970	16.2144 2.9558 7.2504 0.5900 0.1538 0.0701 0.6798
Asses 007.20 Wash Hillst Metro NW R Port o Portla Tri-M Tuala	sed Value hington County poro School District b legional ESD of Portland and Community College et tin Soil & Water District	\$200,202,248 - 4.9749 - 0.1538 - 0.2828	2.8884 - 0.1926 - 0.0701 -	0.0674 2.2755 0.3974 - - 0.3970	2.9558 7.2504 0.5900 0.1538 0.0701 0.6798
Asses 007.20 Wash Hillst Metro NW R Port o Portla Tri-M Tuala	sed Value hington County poro School District b legional ESD of Portland and Community College et tin Soil & Water District	\$200,202,248 - 4.9749 - 0.1538 - 0.2828	2.8884 - 0.1926 - 0.0701 -	0.0674 2.2755 0.3974 - - 0.3970	2.9558 7.2504 0.5900 0.1538 0.0701 0.6798
007.20 Wash Hillst Metro NW R Port o Portla Tri-M Tuala	nington County poro School District degional ESD of Portland and Community College et tin Soil & Water District	- 4.9749 - 0.1538 - 0.2828	- 0.1926 - 0.0701 -	2.2755 0.3974 - - 0.3970	7.2504 0.5900 0.1538 0.0701 0.6798
Hillst Metro NW R Port o Portla Tri-M Tuala	boro School District Degional ESD of Portland and Community College et tin Soil & Water District	4.9749 - 0.1538 - 0.2828	- 0.1926 - 0.0701 -	2.2755 0.3974 - - 0.3970	7.2504 0.5900 0.1538 0.0701 0.6798
Hillst Metro NW R Port o Portla Tri-M Tuala	boro School District Degional ESD of Portland and Community College et tin Soil & Water District	- 0.1538 - 0.2828	0.1926 - 0.0701 -	0.3974 - - 0.3970	0.5900 0.1538 0.0701 0.6798
NW R Port o Portla Tri-M Tuala	tegional ESD of Portland and Community College et tin Soil & Water District	0.1538 - 0.2828	- 0.0701 -	- - 0.3970	0.1538 0.0701 0.6798
Port o Portla Tri-M Tuala	of Portland and Community College et tin Soil & Water District	- 0.2828	0.0701	- 0.3970	0.0701 0.6798
Port o Portla Tri-M Tuala	of Portland and Community College et tin Soil & Water District	0.2828	-	0.3970	0.6798
Tri-M Tuala	et tin Soil & Water District				
Tri-M Tuala	et tin Soil & Water District	-	-	-	
		-			-
Tuala	tin Valley Fire & Rescue		0.0854	-	0.0854
		-	1.9752	0.1415	2.1167
Total	Tax Rate	5.4115	5.2117	3.2788	13.9020
Asses	sed Value	\$23,100,639			
007.21 Wash	ington County	-	2.8884	0.0674	2.9558
	nington County NWater Services	-	-	-	-
	ooro School District	4.9749	-	2.2755	7.2504
Metro		-	0.1926	0.3974	0.5900
	Segional ESD	0.1538	-	-	0.1538
	of Portland	-	0.0701	-	0.0701
	and Community College	0.2828	-	0.3970	0.6798
Tri-M		-	-	-	-
	tin Soil & Water District		0.0854	-	0.0854
	tin Valley Fire & Rescue		1.9752	0.1415	2.1167
	מה שמוכץ דווכ ע הכזכעכ		1.3732	0.1415	2.1107
Total	Tax Rate	5.4115	5.2117	3.2788	13.9020

Hillsboro School District 4.9749 - 2.2755 7.2504 NW Regional ESD 0.1538 - - 0.0701 - 0.0701 Portinal Community College 0.2828 - 0.3370 0.6788 Tualatin Soil & Water District - 0.0854 - 0.0854 Tualatin Valley Fire & Rescue - 1.9752 0.1415 2.1167 Total Tax Rate 5.4115 5.0191 2.8814 13.3120 Assessed Value \$107,613,489 - 0.0674 2.9559 7.2504 - 0.6164 - 0.6164 - Concelius Kural Fire District 4.9749 - 2.2755 7.2504 Mutro - 0.6164 - 0.6158 Port of Portland - 0.0701 - 0.0701 Washington County - 2.8884 0.0674 2.9558 Out of Portland - 0.01538 - - - Port of Portland - 0.0701	ax Code	District	School	Government	Unlimited	Total
Hillsboro School District 4.9749 - 2.2755 7.254 NW Regional ISD 0.1538 - - 0.0701 Port of Portland - 0.0701 - 0.0701 Port of Portland - 0.0854 - 0.0854 Tualatin Soil & Water District - 0.0854 - 0.0854 Tualatin Valley Fire & Rescue - 1.9752 0.1415 2.1167 Tualatin Valley Fire & Rescue - 1.9752 0.1415 2.1167 Tualatin Valley Fire & Rescue - 1.9752 0.1415 2.1167 Tualatin Valley Fire & Rescue - 1.9752 0.1415 2.1167 Tualatin Soil & Water District 5107613,489 - - 0.6164 - 0.6164 Hillsboro School District 4.9749 - 2.2755 7.504 - More if SD 0.1538 - - 0.1338 - - - Port of Portland - 0.0701 - 0.0701	007.22	Washington County	-	2.8884	0.0674	2.9558
NW Regional ESD 0.1538 - - 0.1538 Port of Portland - 0.0701 - 0.0701 Port and Community College 0.2828 - 0.3970 0.6798 Tualatin Soli & Water District - 0.0854 - 0.0854 Tualatin Valley Fire & Rescue - 1.9752 0.1415 2.1167 - 1.9752 0.1415 2.1167 - - 1.9752 0.1415 2.1167 - - - 1.9752 0.1415 2.1167 - - - 1.9752 0.1415 2.1167 - - - - - - - -			4.9749	_	2.2755	7.2504
Port of Portland - 0.0701 - 0.0701 Portland Community College 0.2828 - 0.3970 0.6798 Tualatin Soil & Water District - 0.0554 - 0.0854 Tualatin Valley Fire & Rescue - 1.9752 0.1415 2.1167 - - 1.9752 0.1415 2.1167 - - - - - - - - - - - - - - - - - - - - - - - - - - - 0.6164 - 0.6164 - 0.01926 0.3974 0.5300 - 0.3970 0.6798 Port of Portland - 0.0201 - 0.0371 - - Port of Portland - 0.0371 - - - - Comelius Rual Fize 0.1538 - 0.3970 <td></td> <td></td> <td></td> <td>_</td> <td></td> <td></td>				_		
Portland Community College 0.2828 . 0.3970 0.6798 Tualatin Soll & Water District . 0.0854 . 0.0854 Tualatin Soll & Water District . 1.9752 0.1415 2.1167 Tualatin Valley Fire & Rescue . 1.9752 0.1415 2.1167 Total Tax Rate 5.4115 5.0191 2.8814 13.3120 Assessed Value S107.613.489 . . . O07.23 Washington County . 2.8884 0.0674 2.9558 Cornelius Rural Fire District 4.9749 . 2.2755 7.2504 Metro . 0.1326 0.3974 0.5900 NW Regional ESD 0.1538 Port of Portland . 0.0701 . 0.0370 0.6798 Tualatin Soil & Water District . 0.0854 . . . Total Tax Rate 5.4115 3.8529 3.1373 12.4017 Assessed Value				0.0701	_	
Tualatin Soll & Water District - 0.0854 - 0.0854 Tualatin Valley Fire & Rescue - 1.9752 0.1415 2.1167 Image: Comparison of the second o			0.2828		0.3970	
Tualatin Valley Fire & Rescue - 1.9752 0.1415 2.1167 Image: Second Seco				0.0854		
OT.23 Washington County 2.8884 0.0674 2.958 Comellus Rural Fire District - 0.0123 0.0674 2.9558 OT.23 Washington County - 0.8884 0.0674 2.9558 Comellus Rural Fire District - 0.0126 0.9743 0.6164 - Washington County - 0.28884 0.0674 2.9558 Comellus Rural Fire District - 0.0126 0.3974 0.5090 WK Regional ESD 0.1538 - 1.01538 - 1.01538 Port of Portland - 0.0701 - 0.0701 Tualatin Soil & Water District - 0.0854 - 0.0854 Total Tax Kate 5.4115 3.8529 3.1373 12.4017 Assessed Value \$11,366,450 - 0.6164 - OT.25 Washington County - 2.8884 0.0674 2.9558 Comellus Rural Fire District - 0.6164 - 0.6164 Hilbstors			_		0.1415	
Assessed Value \$107,613,489 007.23 Washington County - 2.8884 0.0674 2.9558 Cornelius Rural Fire District - 0.6164 - 0.6164 Hillsboro School District 4.9749 - 2.2755 7.2504 Metro - 0.1926 0.3974 0.5900 NW Regional ESD 0.1538 - - 0.0701 Port of Portland - 0.0701 - 0.0701 Port of Portland - 0.0701 - 0.0701 Tri-Met - - - - - Tualatin Soil & Water District - 0.0854 - - Tualatin Soil & Water District - 0.0854 - - Massesed Value \$11,366,450 - 0.6164 - 0.6164 Washington County - 2.8884 0.0674 2.9558 - Cornelius Rural Fire District - 0.6164 - 0.6164 Hi						
Assessed Value \$107,613,489 007.23 Washington County - 2.8884 0.0674 2.9558 Cornelius Rural Fire District - 0.6164 - 0.6164 Hillsboro School District 4.9749 - 2.2755 7.2504 Metro - 0.1926 0.3974 0.5900 NW Regional ESD 0.1538 - - 0.0701 Port of Portland - 0.0701 - 0.0701 Port of Portland - 0.0701 - 0.0701 Tri-Met - - - - - Tualatin Soil & Water District - 0.0854 - - Total Tax Rate 5.4115 3.8529 3.1373 12.4017 Assessed Value \$11,366,450 - 0.6164 - 0.6164 Hillsboro School District 4.9749 - 2.2755 7.2504 WW Regional ESD 0.1538 - - 0.1538 Port of Portland						
Assessed Value S107,613,489 007.23 Washington County - 2.8884 0.0674 2.9558 Cornelius Rural Fire District 4.9749 - 2.2755 7.2504 Metro - 0.1926 0.3974 0.5900 NW Regional ESD 0.1538 - - 0.0701 Port of Portland - 0.0701 - 0.0701 Port of Portland - 0.0701 - 0.0701 Port of Portland - - - - - Tri-Met - - - - - - Tualatin Soil & Water District - 0.0854 - - - - Total Tax Rate 5.4115 3.8529 3.1373 12.4017 Assessed Value 511,366,450 - 0.6164 - 0.6164 Hillsboro School District 4.9749 - 2.2755 7.2504 Ww Regional ESD 0.1538 - - 0.0370		Total Tax Rate	5.4115	5.0191	2.8814	13.3120
007.23 Washington County - 2.8884 0.0674 2.9558 Cornelius Rural Fire District 4.9749 - 2.2755 7.2504 Metro - 0.1926 0.3974 0.5900 NW Regional ESD 0.1538 - - 0.1538 Port of Portland - 0.0701 - 0.0701 Port and Community College 0.2828 - 0.3970 0.6798 Tri-Met - - - - - Tualatin Soil & Water District - 0.0854 - 0.0854 - - - - - - Total Tax Rate 5.4115 3.8529 3.1373 12.4017 Assessed Value \$11,366,450 - 0.6164 - 0.6164 Cornelius Rural Fire District - 0.6164 - 0.6164 - Cornelius Rural Fire District 4.9749 - 2.2755 7.2504 NW Regional ESD 0.1538 -				0.0101		
Cornelius Rural Fire District - 0.6164 - 0.6164 Hillsboro School District 4.9749 - 2.2755 7.2504 Metro - 0.1926 0.3974 0.5900 NW Regional ESD 0.1538 - - 0.1538 Port of Portland - 0.0701 - 0.0701 Port of Portland - 0.0854 - 0.6164 Tri-Met - 0.0854 - 0.0854 Tualatin Soil & Water District - 0.0854 - 0.0854 Total Tax Rate 5.4115 3.8529 3.1373 12.4017 Assessed Value \$11,366,450 - 0.6164 - 007.25 Washington County - 2.8884 0.0674 2.9558 Cornelius Rural Fire District - 0.6164 - 0.6164 Hillsboro School District 4.9749 - 2.2755 7.2504 NW Regional ESD 0.1538 - - 0.1538 <						
Hillsboro School District 4.9749 - 2.2755 7.2504 Metro - 0.1926 0.3974 0.5900 NW Regional ESD 0.1538 - - 0.1538 Port of Portland - 0.0701 - 0.0701 Portand Community College 0.2828 - 0.3970 0.6798 Tri-Met - - - - - Tualatin Soil & Water District - 0.0854 - 0.0854 Image: State	007.23	Washington County	-	2.8884	0.0674	2.9558
Metro 0.1926 0.3974 0.5900 NW Regional ESD 0.1538 - - 0.1538 Port of Portland - 0.0701 - 0.0701 Port of Portland - 0.0701 - 0.0701 Port of Portland - - - - - Tri-Met -		Cornelius Rural Fire District	-	0.6164	-	0.6164
NW Regional ESD 0.1538 - - 0.1538 Port of Portland - 0.0701 - 0.0701 Port of Portland Community College 0.2828 - 0.3970 0.6798 Tri-Met - - - - - Tualatin Soil & Water District - 0.0854 - 0.0854 Image: Control of the struct - 0.0854 - 0.0854 Image: Control of the struct - 0.0854 - 0.0854 Image: Control of the struct - 0.0854 - 0.0854 Image: Control of the struct - 0.0854 - 0.0854 Image: Control of the struct 5.4115 3.8529 3.1373 12.4017 Assessed Value \$11,366,450 - 0.6164 - 0.6164 Hillsboro School District 4.9749 - 2.2755 7.2504 NW Regional ESD 0.1538 - 0.0701 - 0.0701 Port of Portland -		Hillsboro School District	4.9749	-	2.2755	7.2504
Port of Portland - 0.0701 - 0.0701 Port and Community College 0.2828 - 0.3970 0.6798 Tri-Met - - - - - Tualatin Soil & Water District - 0.0854 - 0.0854 Image: Community College 0.2828 - 0.0854 - - Tualatin Soil & Water District - 0.0854 - 0.0854 - <t< td=""><td></td><td>Metro</td><td>-</td><td>0.1926</td><td>0.3974</td><td>0.5900</td></t<>		Metro	-	0.1926	0.3974	0.5900
Portland Community College 0.2828 - 0.3970 0.6798 Tri-Met - - - - - Tualatin Soil & Water District - 0.0854 - 0.0854 Image: Community College - 0.0854 - 0.0854 Image: Community College - 0.0854 - 0.0854 Image: Community College 5.4115 3.8529 3.1373 12.4017 Assessed Value \$11,366,450 - - - 007.25 Washington County - 2.8884 0.0674 2.9558 Cornelius Rural Fire District - 0.6164 - 0.6164 Hillsboro School District 4.9749 - 2.2755 7.2504 NW Regional ESD 0.1538 - - 0.1538 Port of Portland - 0.0701 - 0.0701 Port of Portland - - - - Image: Community College 0.2828 - 0.3970 <td< td=""><td></td><td>NW Regional ESD</td><td>0.1538</td><td>-</td><td>-</td><td>0.1538</td></td<>		NW Regional ESD	0.1538	-	-	0.1538
Tri-Met - - - Tualatin Soil & Water District - 0.0854 - 0.0854 Image: Tri-Met - 0.0854 - 0.0854 Image: Tri-Met - 0.0854 - 0.0854 Image: Tri-Met - - - - Image: Tri-Met 5.4115 3.8529 3.1373 12.4017 Assessed Value \$11,366,450 - - - 007.25 Washington County - 2.8884 0.0674 2.9558 Cornelius Rural Fire District - 0.6164 - 0.6164 Hillsboro School District 4.9749 - 2.2755 7.2504 NW Regional ESD 0.1538 - 0.1538 - 0.03701 Port of Portland - 0.0701 - 0.0701 - Port of Portland - - - - - Tri-Met - 0.0854 - 0.0854 - 0.0854 <td></td> <td></td> <td>-</td> <td>0.0701</td> <td>-</td> <td>0.0701</td>			-	0.0701	-	0.0701
Tri-Met - - - Tualatin Soil & Water District - 0.0854 - 0.0854 Image: Tri-Met - 0.0854 - 0.0854 Image: Tri-Met - 0.0854 - 0.0854 Image: Tri-Met - - - - Image: Tri-Met 5.4115 3.8529 3.1373 12.4017 Assessed Value \$11,366,450 - - - 007.25 Washington County - 2.8884 0.0674 2.9558 Cornelius Rural Fire District - 0.6164 - 0.6164 Hillsboro School District 4.9749 - 2.2755 7.2504 NW Regional ESD 0.1538 - 0.1538 - 0.03701 Port of Portland - 0.0701 - 0.0701 - Port of Portland - - - - - Tri-Met - 0.0854 - 0.0854 - 0.0854 <td></td> <td>Portland Community College</td> <td>0.2828</td> <td>-</td> <td>0.3970</td> <td>0.6798</td>		Portland Community College	0.2828	-	0.3970	0.6798
Image: Construct of the second seco		Tri-Met	-	-	-	-
Assessed Value \$11,366,450 007.25 Washington County - 2.8884 0.0674 2.9558 Cornelius Rural Fire District - 0.6164 - 0.6164 Hillsboro School District 4.9749 - 2.2755 7.2504 NW Regional ESD 0.1538 - - 0.1538 Port of Portland - 0.0701 - 0.0701 Port and Community College 0.2828 - 0.3970 0.6798 Tri-Met - - - - - Inalatin Soil & Water District - 0.0854 - 0.0854 Inalatin Soil & Water District - - - -		Tualatin Soil & Water District	-	0.0854	-	0.0854
Assessed Value \$11,366,450 007.25 Washington County - 2.8884 0.0674 2.9558 Cornelius Rural Fire District - 0.6164 - 0.6164 Hillsboro School District 4.9749 - 2.2755 7.2504 NW Regional ESD 0.1538 - - 0.1538 Port of Portland - 0.0701 - 0.0701 Port and Community College 0.2828 - 0.3970 0.6798 Tri-Met - - - - - Inalatin Soil & Water District - 0.0854 - 0.0854 Inalatin Soil & Water District - - - -						
Assessed Value \$11,366,450 007.25 Washington County - 2.8884 0.0674 2.9558 Cornelius Rural Fire District - 0.6164 - 0.6164 Hillsboro School District 4.9749 - 2.2755 7.2504 NW Regional ESD 0.1538 - - 0.1538 Port of Portland - 0.0701 - 0.0701 Port and Community College 0.2828 - 0.3970 0.6798 Tri-Met - - - - - Inalatin Soil & Water District - 0.0854 - 0.0854 Inalatin Soil & Water District - - - -		Total Tax Rate	5.4115	3.8529	3.1373	12.4017
Cornelius Rural Fire District - 0.6164 - 0.6164 Hillsboro School District 4.9749 - 2.2755 7.2504 NW Regional ESD 0.1538 - - 0.1538 Port of Portland - 0.0701 - 0.0701 Portland Community College 0.2828 - 0.3970 0.6798 Tri-Met - - - - - Tualatin Soil & Water District - 0.0854 - 0.0854 Image: Second S						
Cornelius Rural Fire District - 0.6164 - 0.6164 Hillsboro School District 4.9749 - 2.2755 7.2504 NW Regional ESD 0.1538 - - 0.1538 Port of Portland - 0.0701 - 0.0701 Portand Community College 0.2828 - 0.3970 0.6798 Tri-Met - - - - - Tualatin Soil & Water District - 0.0854 - 0.0854 Image: Second Se						
Hillsboro School District4.9749-2.27557.2504NW Regional ESD0.15380.1538Port of Portland-0.0701-0.0701Portland Community College0.2828-0.39700.6798Tri-MetTualatin Soil & Water District-0.0854-0.0854Image: Note that the second secon	007.25		-		0.0674	
NW Regional ESD 0.1538 - - 0.1538 Port of Portland - 0.0701 - 0.0701 Port of Portland 0.2828 - 0.3970 0.6798 Tri-Met - - - - Tualatin Soil & Water District - 0.0854 - 0.0854 Image: Note that the second			-	0.6164	-	
Port of Portland-0.0701-0.0701Portland Community College0.2828-0.39700.6798Tri-MetTualatin Soil & Water District-0.0854-0.0854Image: Solid & Water District-Image: Solid & Water DistrictImage: Solid & Water DistrictImage: Solid & Water DistrictImage: Solid & Water District-Image: Solid & Water DistrictImage: Solid & Water District & Image: Solid & Water DistrictImage: Solid & Water DistrictImage: Solid & Water DistrictImage: Solid & Water District & Image: Solid & Water Distric				-	2.2755	
Portland Community College0.2828-0.39700.6798Tri-MetTualatin Soil & Water District-0.0854-0.0854Image: ConstructImage: Construct			0.1538		-	
Tri-MetTualatin Soil & Water District-0.0854-0.0854Image: Solution of the second				0.0701		
Tualatin Soil & Water District - 0.0854 - 0.0854 Image: Ima						
Image: sector of the sector			-		-	
		Tualatin Soil & Water District	-	0.0854	-	0.0854
		Total Tax Rate	5.4115	3.6603	2.7399	11.8117

x Code	District	School	Government	Unlimited	Total
07.26	Washington County	-	2.8766	0.0674	2.9440
	City of Cornelius	-	4.4496	-	4.4496
	Hillsboro School District	4.9696	-	2.2755	7.2451
	NW Regional ESD	0.1530	-	-	0.1530
	Port of Portland	-	0.0698	-	0.0698
	Portland Community College	0.2814	-	0.3970	0.6784
	Tri-Met	-	-	-	-
	Tualatin Soil & Water District	-	0.0850	-	0.0850
	Total Tax Rate	5.4040	7.4810	2.7399	15.6249
	Assessed Value	\$30,898			
07.27	Washington County	-	2.8884	0.0674	2.9558
	Hillsboro School District	4.9749	-	2.2755	7.2504
	NW Regional ESD	0.1538	-	-	0.1538
	Port of Portland	-	0.0701	-	0.0701
	Portland Community College	0.2828	-	0.3970	0.6798
	Tri-Met	-	-	-	-
	Tualatin Soil & Water District	-	0.0854	-	0.0854
	Tualatin Valley Fire & Rescue	-	1.9752	0.1415	2.1167
	Total Tax Rate	5.4115	5.0191	2.8814	13.3120
	Assessed Value	\$70,304,342	3.0151	2.0014	13.5120
07.28	Washington County	-	2.8766	0.0674	2.9440
	City of Cornelius	-	4.4496	-	4.4496
	Hillsboro School District	4.9696	-	2.2755	7.2451
	NW Regional ESD	0.1530	-	-	0.1530
	Port of Portland	-	0.0698	-	0.0698
	Portland Community College	0.2814	-	0.3970	0.6784
	Tri-Met	-	-	-	-
	Tualatin Soil & Water District	-	0.0850	-	0.0850
	Total Tax Rate	5.4040	7.4810	2.7399	15.6249

x Code	District	School	Government	Unlimited	Total	
07.29	Washington County	-	2.8766	0.0674	2.9440	
	City of Cornelius	-	4.4496	-	4.4496	
	Clean Water Services	-	-	-	-	
	Hillsboro School District	4.9696	-	2.2755	7.2451	
	Metro	-	0.1921	0.3974	0.5895	
	NW Regional ESD	0.1530	-	-	0.1530	
	Port of Portland	-	0.0698	-	0.0698	
	Portland Community College	0.2814	-	0.3970	0.6784	
	Tri-Met	-	-	-	-	
	Tualatin Soil & Water District	-	0.0850	-	0.0850	
	Total Tax Rate	5.4040	7.6731	3.1373	16.2144	
	Assessed Value	\$14,803,506				
07.30	Washington County	-	2.8093	0.0674	2.8767	
	City of Hillsboro	-	5.2614	-	5.2614	
	Hillsboro School District	4.7805	-	2.2755	7.0560	
	Metro	-	0.1893	0.3974	0.5867	
	NW Regional ESD	0.1485	-	-	0.1485	
	Port of Portland	-	0.0677	-	0.0677	
	Portland Community College	0.2730	-	0.3970	0.6700	
	Tri-Met	-	-	-	-	
	Tualatin Soil & Water District	-	0.0825	-	0.0825	
	Urban Renewal - Hillsboro		0.4223		0.4223	
	Total Tax Rate	5.2020	8.8325	3.1373	17.1718	
	Assessed Value \$68,021,860					
07.31	Washington County	-	2.8093	0.0674	2.8767	
J. JI	City of Hillsboro		5.2614	-	5.2614	
	Clean Water Services	-	-	_	-	
	Hillsboro School District	4.7805		2.2755	7.0560	
	NW Regional ESD	0.1485	_	-	0.1485	
	Port of Portland	-	0.0677	_	0.1485	
	Portland Community College	0.2730	-	0.3970	0.6700	
	Tri-Met	-		-	-	
	Tualatin Soil & Water District		0.0825	_	0.0825	
	Urban Renewal - Hillsboro	-	0.4190	-	0.0823	
			0.4150		0.4190-	
	Total Tax Rate	5.2020	8.6399	2.7399	16.5818	

x Code	District	School	Government	Unlimited	Total
007.32	Washington County	-	2.8884	0.0674	2.9558
	Enhanced Sheriff Patrol	-	1.3165	-	1.3165
	Hillsboro School District	4.9749	-	2.2755	7.2504
	Metro	_	0.1926	0.3974	0.5900
	NW Regional ESD	0.1538	_	-	0.1538
	Port of Portland	_	0.0701	-	0.0701
	Portland Community College	0.2828	-	0.3970	0.6798
	Tri-Met	_	_	-	-
	Tualatin Soil & Water District	_	0.0854	-	0.0854
	Tualatin Valley Fire & Rescue	_	1.9752	0.1415	2.1167
	Urban Road Maintenance	_	0.2456	-	0.2456
	Total Tax Rate	5.4115	6.7738	3.2788	15.4641
	Assessed Value	\$47,000	_II	I	
007.33	Washington County	-	2.8884	0.0674	2.9558
	Clean Water Services	-	-	-	-
	Enhanced Sheriff Patrol	-	1.3165	-	1.3165
	Hillsboro School District	4.9749	-	2.2755	7.2504
	NW Regional ESD	0.1538	-	-	0.1538
	Port of Portland	-	0.0701	-	0.0701
	Portland Community College	0.2828	-	0.3970	0.6798
	Tri-Met	-	-	-	-
	Tualatin Soil & Water District	-	0.0854	-	0.0854
	Tualatin Valley Fire & Rescue	-	1.9752	0.1415	2.1167
	Urban Road Maintenance	-	0.2456	-	0.2456
	Total Tax Rate	5.4115	6.5812	2.8814	14.8741
	Assessed Value	\$140,530			
007.34	Washington County	-	2.8093	0.0674	2.8767
	City of Hillsboro	-	5.2614	-	5.2614
	Hillsboro School District	4.7805	-	2.2755	7.0560
	NW Regional ESD	0.1485	-	-	0.1485
	Port of Portland	-	0.0677	-	0.0677
	Portland Community College	0.2730	-	0.3970	0.6700
	Tri-Met	-	-	-	-
	Tualatin Soil & Water District	-	0.0825	-	0.0825
	Urban Renewal - Hillsboro	-	0.4190	-	0.4190
	Total Tax Rate	5.2020	8.6399	2.7399	16.5818

x Code	District	School	Government	Unlimited	Total
07 40	Westington County		2 0002	0.0674	2.8767
07.42	Washington County	-	2.8093	0.0674	
	City of Hillsboro	-	5.2614	-	5.2614
	Clean Water Services	-	-	-	-
	Hillsboro School District	4.7805	-	2.2755	7.0560
	Metro		0.1893	0.3974	0.5867
	NW Regional ESD Port of Portland	0.1485	-	-	0.1485
		-	0.0677		0.0677
	Portland Community College	0.2730		0.3970	0.6700
	Tri-Met		-	-	-
	Tualatin Soil & Water District		0.0825	-	0.0825
	Urban Renewal - Hillsboro	-	0.4223	-	0.4223
	Tatal Tay Data	F 2020	0 0005	2 1 2 2	17 1710
	Total Tax Rate Assessed Value	5.2020 \$585,518,036	8.8325	3.1373	17.1718
		\$383,318,030			
07.44	Washington County	-	2.8884	0.0674	2.9558
•••••	Hillsboro School District	4.9749	-	2.2755	7.2504
	Metro	-	0.1926	0.3974	0.5900
	NW Regional ESD	0.1538	-	-	0.1538
	Port of Portland	-	0.0701	-	0.0701
	Portland Community College	0.2828	_	0.3970	0.6798
	Tri-Met	-	_	_	_
	Tualatin Soil & Water District	-	0.0854	-	0.0854
	Tualatin Valley Fire & Rescue	-	1.9752	0.1415	2.1167
	Total Tax Rate	5.4115	5.2117	3.2788	13.9020
	Assessed Value	\$1,439,980			
07.45	Washington County	-	2.8093	0.0674	2.8767
	City of Hillsboro	-	5.2614	-	5.2614
	Clean Water Services	-	-	-	-
	Hillsboro School District	4.7805	-	2.2755	7.0560
	Metro	-	0.1893	0.3974	0.5867
	NW Regional ESD	0.1485	-	-	0.1485
	Port of Portland	-	0.0677	-	0.0677
	Portland Community College	0.2730	-	0.3970	0.6700
	Tri-Met	-	-	-	-
	Tualatin Soil & Water District	-	0.0825	-	0.0825
	Urban Renewal - Hillsboro		0.4223		0.4223
	Total Tax Rate	5.2020	8.8325	3.1373	17.1718

ax Code	District	School	Government	Unlimited	Total
07 46	Washington County	-	2.0004	0.0674	2.9558
07.46	Washington County Hillsboro School District		2.8884	2.2755	7.2504
		4.9749			
	Metro	-	0.1926	0.3974	0.5900
	NW Regional ESD	0.1538	-	-	0.1538
	Port of Portland		0.0701	-	0.0701
	Portland Community College	0.2828	-	0.3970	0.6798
	Tualatin Soil & Water District	-	0.0854	-	0.0854
	Tualatin Valley Fire & Rescue		1.9752	0.1415	2.1167
	Total Tax Rate	5.4115	5.2117	3.2788	13.9020
	Assessed Value	\$295,730			
007.47	Washington County	-	2.8884	0.0674	2.9558
	Hillsboro School District	4.9749	-	2.2755	7.2504
	NW Regional ESD	0.1538	-	-	0.1538
	Port of Portland	-	0.0701	-	0.0701
	Portland Community College	0.2828	-	0.3970	0.6798
	Tri-Met	-	-	-	-
	Tualatin Soil & Water District	-	0.0854	-	0.0854
	Tualatin Valley Fire & Rescue	-	1.9752	0.1415	2.1167
	Total Tax Rate	5.4115	5.0191	2.8814	13.3120
	Assessed Value	\$20,502,170			
07.48	Washington County	-	2.8884	0.0674	2.9558
	Hillsboro School District	4.9749	-	2.2755	7.2504
	NW Regional ESD	0.1538	-	-	0.1538
	Port of Portland	-	0.0701	-	0.0701
	Portland Community College	0.2828	-	0.3970	0.6798
	Tualatin Soil & Water District	-	0.0854	-	0.0854
	Tualatin Valley Fire & Rescue	-	1.9752	0.1415	2.1167
	Total Tax Rate	5.4115	5.0191	2.8814	13.3120

ax Code	District	School	Government	Unlimited	Total
007.49	Washington County	-	2.8093	0.0674	2.8767
	City of Hillsboro	-	5.2614	-	5.2614
	Hillsboro School District	4.7805	-	2.2755	7.0560
	Metro	-	0.1893	0.3974	0.5867
	NW Regional ESD	0.1485	-	-	0.1485
	Port of Portland	-	0.0677	-	0.0677
	Portland Community College	0.2730	-	0.3970	0.6700
	Tri-Met	-	-	-	-
	Tualatin Soil & Water District	-	0.0825	-	0.0825
	Urban Renewal - Hillsboro	-	0.4223	-	0.4223
	Total Tax Rate	5.2020	8.8325	3 1373	17.1718
	Assessed Value	\$54,000	0.0325	5.1373	1/11/10
		<i>\$3 1,000</i>			
007.50	Washington County	-	2.8093	0.0674	2.8767
	City of Hillsboro	_	5.2614	-	5.2614
	Clean Water Services	_	_	-	-
	Hillsboro School District	4.7805	_	2.2755	7.0560
	NW Regional ESD	0.1485	_	-	0.1485
	Port of Portland	-	0.0677	-	0.0677
	Portland Community College	0.2730	_	0.3970	0.6700
	Tri-Met	-	-	-	_
	Tualatin Soil & Water District	_	0.0825	-	0.0825
	Urban Renewal - Hillsboro	-	0.4190		0.4190
	Total Tax Rate	5.2020	8.6399		16.5818
	Assessed Value	\$44,000			
		<i>t</i> · · <i>j</i> · · ·			
007.52	Washington County	-	2.8766	0.0674	2.9440
-	City of Cornelius	-	4.4496	-	4.4496
	Clean Water Services	_	-	-	-
	Hillsboro School District	4.9696	-	2.2755	7.2451
	Metro	-	0.1921		0.5895
	NW Regional ESD	0.1530	-		0.1530
	Port of Portland	-	0.0698		0.0698
	Portland Community College	0.2814	_		0.6784
	Tri-Met	-	_		-
	Tualatin Soil & Water District	-	0.0850		0.0850
	Tualatin Valley Fire & Rescue	_	1.9752		2.1167
	,				-
	Total Tax Rate	5.4040	9.6483	3.2788	18.3311

x Code	District	School	Government	Unlimited	Total
07.53	Washington County	-	2.8093	0.0674	2.8767
	City of Hillsboro		5.2614	-	5.2614
	Hillsboro School District	4.7805	-	2.2755	7.0560
	NW Regional ESD	0.1485	-	-	0.1485
	Port of Portland	-	0.0677	_	0.0677
	Portland Community College	0.2730	-	0.3970	0.6700
	Tualatin Soil & Water District	-	0.0825	-	0.0825
	Urban Renewal - Hillsboro	_	0.4190	-	0.4190
	Total Tax Rate	5.2020	8.6399	2.7399	16.5818
	Assessed Value	\$161,920			
07.55	Washington County	-	2.8884	0.0674	2.9558
007.55	Clean Water Services	-	-	-	-
	Cornelius Rural Fire District	-	0.6164	-	0.6164
	Enhanced Sheriff Patrol	-	1.3165	-	1.3165
	Forest Grove School District	-	-	-	-
	Metro	-	0.1926	0.3974	0.5900
	NW Regional ESD	0.1538	-	-	0.1538
	Port of Portland	-	0.0701	-	0.0701
	Portland Community College	0.2828	-	0.3970	0.6798
	Tri-Met	-	-	-	-
	Tualatin Soil & Water District	-	0.0854	-	0.0854
	Urban Road Maintenance	-	0.2456	-	0.2456
	Total Tax Rate	0.4366	5.4150	0.8618	6.7134
	Assessed Value	-			
07.56	Washington County	-	2.8766	0.0674	2.9440
	City of Forest Grove	-	-	-	-
	Clean Water Services	-	-	-	-
	Hillsboro School District	4.9696	-	2.2755	7.2451
	Metro	-	0.1921	0.3974	0.5895
	NW Regional ESD	0.1530	-	-	0.1530
	Port of Portland	-	0.0698	-	0.0698
	Portland Community College	0.2814	-	0.3970	0.6784
	Tualatin Soil & Water District	-	0.0850	-	0.0850
	Total Tax Rate	5.4040	3.2235	3.1373	11.7648

x Code	District	School	Government	Unlimited	Total
07 57	Westington County		2.0766	0.0674	2.0440
07.57	Washington County	-	2.8766		2.9440
x Code 107.57	City of Forest Grove	-	-	-	-
	Clean Water Services	-	-	-	-
	Hillsboro School District	4.9696	-		7.2451
	Metro	-	0.1921		0.5895
	NW Regional ESD	0.1530	-		0.1530
	Port of Portland	-	0.0698		0.0698
	Portland Community College	0.2814	-	0.3970	0.6784
	Tualatin Soil & Water District		0.0850	-	0.0850
	Total Tax Rate	5.4040	3.2235	3.1373	11.7648
	Assessed Value	\$7,307,353	0.1100		
		<i>,,,,,,,,,,,,,,,,,,,,,,,,,,,,,,,,,,,,,</i>			
13.06	Washington County	-	2.8060	0.0674	2.8734
	Banks Rural Fire District	_	2.0134		2.4672
	Banks School District	4.8313	_	0.0674 2.2755 0.3974 0.3970 - 0.3970 - 1 3.1373	6.6860
	City of Banks	-	4.2473	-	4.2473
	Clean Water Services	_	_	-	-
	NW Regional ESD	0.1482	_	-	0.1482
	Port of Portland	_	0.0676	-	0.0676
	Portland Community College	0.2725	_	0.3970	0.6695
	Tualatin Soil & Water District		0.0823	-	0.0823
	Urban Renewal - Banks	-	0.4002	-	0.4002
	Total Tax Rate	5.2520	9.6168	2.7729	17.6417
	Assessed Value	\$328,510			
42.07	Westington County		2 0004	0.0074	2.0550
07.57	Washington County	-	2.8884		2.9558
	Banks Rural Fire District	-	2.0531		2.5069
	Banks School District	5.0152 0.1538	-	1.854/	6.8699 0.1538
	NW Regional ESD Port of Portland			-	0.1538
		- 0.2828	0.0701	-	0.6798
	Portland Community College Tualatin Soil & Water District				
			0.0854	-	0.0854
	Total Tax Rate	5.4518	5.0970	2.7729	13.3217

x Code	District	School	Government	Unlimited	Total
13.08	Washington County	-	2.8060	0.0674	2.8734
	Banks Rural Fire District	-	2.0134	0.4538	2.4672
	Banks School District	4.8313	-	1.8547	6.6860
	City of Banks	-	4.2473	-	4.2473
	NW Regional ESD	0.1482	-	-	0.1482
	Port of Portland	-	0.0676	-	0.0676
	Portland Community College	0.2725	-	0.3970	0.6695
	Tualatin Soil & Water District	-	0.0823	-	0.0823
	Urban Renewal - Banks	-	0.4002	-	0.4002
	Total Tax Rate	5.2520	9.6168	2.7729	17.6417
I	Assessed Value	\$3,953,650			
13.09	Washington County	-	2.8060	0.0674	2.8734
	Banks Rural Fire District	-	2.0134	0.4538	2.4672
13.09	Banks School District	4.8313	_	1.8547	6.6860
	City of Banks	_	4.2473	_	4.2473
	Clean Water Services	-	_	-	-
	NW Regional ESD	0.1482	_	-	0.1482
	Port of Portland	-	0.0676	-	0.0676
	Portland Community College	0.2725	_	0.3970	0.6695
	Tualatin Soil & Water District	-	0.0823	-	0.0823
	Urban Renewal - Banks	-	0.4002	-	0.4002
	Total Tax Rate	5.2520	9.6168	2.7729	17.6417
	Assessed Value	\$18,526,498			
13.10	Washington County	-	2.8884	0.0674	2.9558
	Banks School District	5.0152	-	1.8547	6.8699
	NW Regional ESD	0.1538	-	-	0.1538
	Port of Portland	-	0.0701	-	0.0701
	Portland Community College	0.2828	-	0.3970	0.6798
	Tualatin Soil & Water District	-	0.0854	-	0.0854
	Total Tay Pata	E /E10	2 0420	2 2101	10 01/0
	Total Tax Rate	5.4518 \$4,347,020	3.0439	2.3191	10.8148

ax Code	District	School	Government	Unlimited	Total
13.11	Washington County	-	2.8884	0.0674	2.9558
	Banks School District	5.0152	-	1.8547	6.8699
	NW Regional ESD	0.1538	-	-	0.1538
	Port of Portland	-	0.0701	-	0.0701
	Portland Community College	0.2828	-	0.3970	0.6798
	Tualatin Soil & Water District		0.0854	-	0.0854
	Total Tax Rate	5.4518	3.0439	2.3191	10.8148
	Assessed Value	\$41,533,950			
13.12	Washington County	_	2.8884	0.0674	2.9558
-3.12	Banks School District	5.0152	-	1.8547	6.8699
	Forest Grove Rural Fire District	-	1.2766	1.0547	1.2766
	NW Regional ESD	0.1538	-		0.1538
	Port of Portland	-	0.0701		0.1338
	Portland Community College	0.2828	-	0.3970	0.6798
	Tualatin Soil & Water District	-	0.0854	-	0.0854
	Total Tax Rate	5.4518	4.3205	2.3191	12.0914
	Assessed Value	\$72,067,000			
13.13	Washington County	-	2.8884	0.0674	2.9558
	Banks School District	5.0152	-	1.8547	6.8699
	NW Regional ESD	0.1538	-	-	0.1538
	Port of Portland	-	0.0701	-	0.0701
	Portland Community College	0.2828	-	0.3970	0.6798
	Tualatin Soil & Water District	-	0.0854	-	0.0854
	Tualatin Valley Fire & Rescue	-	1.9752	0.1415	2.1167
	Total Tax Rate	5.4518	5.0191	2.4606	12.9315

12.14		School	Government	Unlimited	Total
	Washington County	_	2.8884	0.0674	2.9558
x Code 13.14	Banks Rural Fire District		2.0531	0.4538	2.5069
	Banks School District	5.0152	-	1.8547	6.8699
	NW Regional ESD	0.1538		1.8547	0.1538
	Port of Portland	-	0.0701		0.1338
	Portland Community College	0.2828	-	0.3970	0.6798
	Tualatin Soil & Water District	0.2020	0.0854	0.3970	0.0798
					0.0034
	Total Tax Rate	5.4518	5.0970	2.7729	13.3217
	Assessed Value	\$172,713,685			
		, , ,,			
			0.0004	0.0074	2 0550
13.15	Washington County	-	2.8884	0.0674	2.9558
	Banks Rural Fire District	-	2.0531	0.4538	2.5069
	Banks School District	5.0152	-	1.8547	6.8699
	NW Regional ESD	0.1538	-	-	0.1538
	Port of Portland	-	0.0701	-	0.0701
	Portland Community College Tualatin Soil & Water District	0.2828	- 0.0854	0.3970	0.6798
	Total Tax Rate	E 4E19	5.0970	2.7729	13.3217
	Assessed Value	5.4518 \$245,064,182	5.0970	2.1129	15.5217
12 16	Washington County		2.8884	0.0674	2.9558
13.10	Washington County Banks School District	- 5.0152	-	1.8547	6.8699
	Forest Grove Rural Fire District	-	1.2766	-	1.2766
3.14	NW Regional ESD	0.1538	-		0.1538
	Port of Portland	-	0.0701	-	0.1338
	Portland Community College	0.2828	-	0.3970	0.6798
	Tualatin Soil & Water District	-	0.0854	-	0.0854
					0.0034
	Total Tax Rate	5.4518	4.3205	2.3191	12.0914

x Code	District	School	Government	Unlimited	Total
13.17	Washington County	-	2.8884	0.0674	2.9558
	Banks School District	5.0152	-	1.8547	6.8699
	Cornelius Rural Fire District	-	0.6164	-	0.6164
	NW Regional ESD	0.1538	-	-	0.1538
	Port of Portland	-	0.0701	-	0.0701
	Portland Community College	0.2828	-	0.3970	0.6798
	Tri-Met	-	-	-	-
	Tualatin Soil & Water District		0.0854	-	0.0854
	Total Tax Rate	5.4518	3.6603	2.3191	11.4312
	Assessed Value	\$27,600			
13.19	Washington County	-	2.8060	0.0674	2.8734
	Banks Rural Fire District	-	2.0134	0.4538	2.4672
	Banks School District	4.8313		1.8547	6.6860
	City of Banks	-	4.2473	-	4.2473
	NW Regional ESD	0.1482	-	-	0.1482
	Port of Portland	-	0.0676	-	0.0676
	Portland Community College	0.2725	-	0.3970	0.6695
	Tualatin Soil & Water District	_	0.0823	-	0.0823
	Urban Renewal - Banks	-	0.4002	-	0.4002
	Total Tax Rate	5.2520	9.6168	2.7729	17.6417
	Assessed Value	\$5,379,518	•	l. I.	
13.17 13.19 13.20	Washington County	-	2.8060	0.0674	2.8734
	Banks School District	4.8313	-	1.8547	6.6860
	City of Banks	-	4.2473	-	4.2473
	Clean Water Services	-	-	-	-
	NW Regional ESD	0.1482	-	-	0.1482
	Port of Portland	-	0.0676	-	0.0676
	Portland Community College	0.2725	-	0.3970	0.6695
	Tualatin Soil & Water District	-	0.0823	-	0.0823
	Urban Renewal - Banks	-	0.3605	-	0.3605
	Total Tax Rate	5.2520	7.5637	2.3191	15.1348

x Code	District	School	Government	Unlimited	Total
13.21	Washington County	-	2.8884		2.9558
	Banks School District	5.0152	-	1.8547	6.8699
	Forest Grove Rural Fire District	-	1.2766	-	1.2766
	NW Regional ESD	0.1538	-	-	0.1538
	Port of Portland	-	0.0701	-	0.0701
	Portland Community College	0.2828	-	0.3970	0.6798
	Tri-Met	-	-	-	-
	Tualatin Soil & Water District	-	0.0854	-	0.0854
	Total Tax Rate	5.4518	4.3205	2.3191	12.0914
	Assessed Value	\$4,606,850			
13.25	Washington County	-	2.8060	0.0674	2.8734
	Banks Rural Fire District	-	2.0134	0.4538	2.4672
	Banks School District	4.8313	_	0.0674 1.8547 - - 0.3970 - - 2.3191 0.0674	6.6860
	City of Banks	-	4.2473	-	4.2473
	Clean Water Services	-	-	-	-
	NW Regional ESD	0.1482	_	-	0.1482
	Port of Portland	-	0.0676	-	0.0676
	Portland Community College	0.2725	-	0.3970	0.6695
	Tualatin Soil & Water District	-	0.0823	-	0.0823
	Urban Renewal - Banks	-	0.4002	-	0.4002
	Total Tax Rate	5.2520	9.6168	2.7729	17.6417
	Assessed Value	\$119,587,782			
			2 202 4	0.0074	2.0550
15.01	Washington County	-	2.8884		2.9558
	Forest Grove School District	4.9142	-	2.6027	7.5169
	NW Regional ESD Port of Portland	0.1538	-	-	0.1538
		-	0.0701	-	
	Portland Community College Tualatin Soil & Water District	0.2828	- 0.0854		0.6798
			0.0854	-	0.0854
	Total Tax Rate	5.3508	3.0439	3.0671	11.4618

ax Code	District	School	Government	Unlimited	Total
15.02	Washington County	-	2.8884		2.9558
15.02	Forest Grove School District	4.9142	-	2.6027	7.5169
	NW Regional ESD	0.1538	-	-	0.1538
	Port of Portland	-	0.0701	-	0.0701
	Portland Community College	0.2828	-		0.6798
	Tualatin Soil & Water District	- -	0.0854	-	0.0854
	Total Tax Rate	5.3508	3.0439	3.0671	11.4618
	Assessed Value	\$18,917,050			
		, .,. ,			
15.03	Washington County	-	2.8884	0.0674	2.9558
	Forest Grove Rural Fire District	-	1.2766	-	1.2766
	Forest Grove School District	4.9142	-	0.3970	7.5169
	NW Regional ESD	0.1538	-	-	0.1538
	Port of Portland	-	0.0701	-	0.0701
	Portland Community College	0.2828	-	0.3970	0.6798
	Tualatin Soil & Water District	-	0.0854	-	0.0854
				0.0674 2.6027	
	Total Tax Rate	5.3508	4.3205	3.0671	12.7384
	Assessed Value	\$331,263,922	- i i		
15.04	Washington County	-	2.8884		2.9558
	Clean Water Services	-	-		-
	Cornelius Rural Fire District	-	0.6164		0.6164
	Forest Grove School District	4.9142	-		7.5169
	Metro NW Regional ESD	- 0.1538	0.1926	0.3974	0.5900
	Port of Portland	-	0.0701	-	0.1538
	Port of Portland Portland Community College	0.2828	-		0.6798
	Tri-Met	-	-		-
	Tualatin Soil & Water District	-	0.0854		0.0854
					0.0004
	Total Tax Rate	5.3508	3.8529	2.4645	12.6682

ax Code	District	School	Government	Unlimited	Total																														
015.05	Washington County	-	2.8884	0.0674	2.9558																														
15.05	Cornelius Rural Fire District	-	0.6164	-	0.6164																														
	Forest Grove School District	4.9142	-	2.6027	7.5169																														
	NW Regional ESD	0.1538	-	-	0.1538																														
	Port of Portland	-	0.0701	-	0.0701																														
	Portland Community College	0.2828	-	0.3970	0.6798																														
	Tualatin Soil & Water District	-	0.0854	-	0.0854																														
	Total Tax Rate	5.3508	3.6603	3.0671	12.0782																														
	Assessed Value	\$33,384,044																																	
15.06	Washington County	-	2.8884	0.0674	2.9558																														
	Forest Grove School District	4.9142	-	2.6027	7.5169																														
	Gaston Rural Fire District	-	1.7621	-	1.7621																														
	NW Regional ESD	0.1538	_	-	0.1538																														
	Port of Portland	-	0.0701	-	0.0701																														
	Portland Community College	0.2828	_	0.3970	0.6798																														
	Tualatin Soil & Water District	-	0.0854	-	0.0854																														
				0.0674 - 2.6027 - 0.3970 - 0.3970 - 3.0671 0 0.0674 2.6027 - - - 0.3970 - - - - - - - - - - - - -																															
	Total Tax Rate	5.3508	4.8060	3.0671	13.2239																														
	Assessed Value	\$44,569,650																																	
15.07	Washington County	-	2.8884	0.0674	2.9558																														
	Banks Rural Fire District	_	2.0531		2.5069																														
	Forest Grove School District	4.9142	-		7.5169																														
	NW Regional ESD	0.1538	-	- . 2.6027 . - . 0.3970 . . . <tr td=""> . .<td>0.1538</td></tr> <tr><td></td><td>Port of Portland</td><td>-</td><td>0.0701</td><td>-</td><td>0.0701</td></tr> <tr><td></td><td>Portland Community College</td><td>0.2828</td><td>-</td><td>0.3970</td><td>0.6798</td></tr> <tr><td></td><td>Tualatin Soil & Water District</td><td>-</td><td>0.0854</td><td>-</td><td>0.0854</td></tr> <tr><td></td><td></td><td></td><td></td><td></td><td></td></tr> <tr><td></td><td>Total Tax Rate</td><td>5.3508</td><td>5.0970</td><td>2 5300</td><td>13.9687</td></tr>	0.1538		Port of Portland	-	0.0701	-	0.0701		Portland Community College	0.2828	-	0.3970	0.6798		Tualatin Soil & Water District	-	0.0854	-	0.0854								Total Tax Rate	5.3508	5.0970	2 5300	13.9687
0.1538																																			
	Port of Portland	-	0.0701	-	0.0701																														
	Portland Community College	0.2828	-	0.3970	0.6798																														
	Tualatin Soil & Water District	-	0.0854	-	0.0854																														
	Total Tax Rate	5.3508	5.0970	2 5300	13.9687																														

x Code	District	School	Government	Unlimited	Total
15.08	Washington County	-	2.8766	0.0674	2.9440
	City of Cornelius	-	4.4496	-	4.4496
	Forest Grove School District	4.8782	-	2.5932	7.4714
	NW Regional ESD	0.1530	-	-	0.1530
	Port of Portland	-	0.0698	-	0.0698
	Portland Community College	0.2814	-	0.3970	0.6784
	Tri-Met	-	-	-	-
	Tualatin Soil & Water District		0.0850	-	0.0850
	Total Tax Rate	5.3126	7.4810	3.0576	15.8512
	Assessed Value	\$44,030,247			
15.09	Washington County	-	2.8884	0.0674	2.9558
	Enhanced Sheriff Patrol	-	1.3165	-	1.3165
	Forest Grove Rural Fire District	-	1.2766	-	1.2766
	Forest Grove School District	4.9142	-	2.6027	7.5169
	Metro	-	0.1926	0.3974	0.5900
	NW Regional ESD	0.1538	-	-	0.1538
	Port of Portland	-	0.0701	-	0.0701
	Portland Community College	0.2828	-	0.3970	0.6798
	Tri-Met	-	-	-	-
	Tualatin Soil & Water District	-	0.0854	-	0.0854
	Urban Road Maintenance	-	0.2456	-	0.2456
	Total Tax Rate	5.3508	6.0752	3.4645	14.8905
	Assessed Value	\$2,683,080	0.0732	3.4043	14.0505
		<i>\$2,003,000</i>			
15.10	Washington County	-	2.8884	0.0674	2.9558
	Clean Water Services	-	-	-	-
	Forest Grove Rural Fire District	-	1.2766	-	1.2766
	Forest Grove School District	4.9142	-	2.6027	7.5169
	Metro	-	0.1926	0.3974	0.5900
	NW Regional ESD	0.1538	-	-	0.1538
	Port of Portland	-	0.0701	-	0.0701
	Portland Community College	0.2828	-	0.3970	0.6798
	Tri-Met	-	-	-	-
	Tualatin Soil & Water District	-	0.0854	-	0.0854
	Total Tax Rate	5.3508	4.5131	3.4645	13.3284

x Code	District	School	Government	Unlimited	Total
)15.11	Washington County	-	2.8884	0.0674	2.9558
	Clean Water Services	_	_	-	_
	Cornelius Rural Fire District	_	0.6164	-	0.6164
	Enhanced Sheriff Patrol	_	1.3165	-	1.3165
	Forest Grove School District	4.9142	-	2.6027	7.5169
	Metro	_	0.1926	0.3974	0.5900
	NW Regional ESD	0.1538	-	-	0.1538
	Port of Portland	_	0.0701	-	0.0701
	Portland Community College	0.2828	_	0.3970	0.6798
	Tri-Met	-	-	-	-
	Tualatin Soil & Water District	-	0.0854	-	0.0854
	Urban Road Maintenance	_	0.2456	-	0.2456
	Total Tax Rate	5.3508	5.4150	3.4645	14.2303
I	Assessed Value	\$69,930	-ll	I	
15.12	Washington County	-	2.8766	0.0674	2.9440
	City of Cornelius	-	4.4496	-	4.4496
	Clean Water Services	-	-	-	-
	Forest Grove School District	4.8782	_	2.5932	7.4714
	Metro	-	0.1921	0.3974	0.5895
	NW Regional ESD	0.1530	-	-	0.1530
	Port of Portland	-	0.0698	-	0.0698
	Portland Community College	0.2814	-	0.3970	0.6784
	Tri-Met	-	-	-	-
	Tualatin Soil & Water District	-	0.0850	-	0.0850
	Total Tax Rate	5.3126	7.6731	3.4550	16.4407
	Assessed Value	\$337,236,337	110701	011000	2011107
15.13	Washington County	-	2.8400	0.0674	2.9074
	City of Forest Grove	-	5.4702	-	5.4702
	Clean Water Services	-	-	-	-
	Forest Grove School District	4.8084	-	2.5748	7.3832
	NW Regional ESD	0.1505	-	-	0.1505
	Port of Portland	-	0.0686	-	0.0686
	Portland Community College	0.2768	-	0.3970	0.6738
	Tri-Met	-	-	-	-
	Tualatin Soil & Water District	-	0.0836	-	0.0836
	Urban Renewal - Forest Grove	-	0.2799	-	0.2799
	Total Tay Data	E 2257	0 7400	2 0202	17 04 73
	Total Tax Rate	5.2357	8.7423	3.0392	17.0172

ax Code	District	School	Government	Unlimited	Total		
015.14	Washington County		2.8884	0.0674	2.9558		
JIJ.14	Washington County Enhanced Sheriff Patrol	-	1.3165	0.0674	1.3165		
	Forest Grove Rural Fire District	-	1.2766	-	1.2766		
	Forest Grove School District	4.9142	-	2.6027	7.5169		
	NW Regional ESD	0.1538		-	0.1538		
	Port of Portland	-	0.0701	-	0.1550		
	Portland Community College	0.2828	-	0.3970	0.6798		
	Tualatin Soil & Water District	-	0.0854	-	0.0854		
	Urban Road Maintenance	-	0.2456		0.2456		
	Total Tax Rate	5.3508	5.8826	3.0671	14.3005		
	Assessed Value	\$2,268,710					
015.15	Washington County	_	2.8884	0.0674	2.9558		
515.15	Forest Grove Rural Fire District	-	1.2766	-	1.2766		
	Forest Grove School District	4.9142	-	2.6027	7.5169		
	Metro	-	0.1926	0.3974	0.5900		
	NW Regional ESD	0.1538	-	-	0.1538		
	Port of Portland	-	0.0701	-	0.0701		
	Portland Community College	0.2828	-	0.3970	0.6798		
	Tualatin Soil & Water District	-	0.0854	-	0.0854		
	Total Tax Rate	5.3508	4.5131	3.4645	13.3284		
l	Assessed Value \$1,569,810						
015.16	Washington County	-	2.8884	0.0674	2.9558		
	Cornelius Rural Fire District	-	0.6164	-	0.6164		
	Enhanced Sheriff Patrol	-	1.3165	-	1.3165		
	Forest Grove School District	4.9142	-	2.6027	7.5169		
	NW Regional ESD	0.1538	-	-	0.1538		
	Port of Portland	-	0.0701	-	0.0701		
	Portland Community College	0.2828	-	0.3970	0.6798		
	Tri-Met	-	-	-	-		
	Tualatin Soil & Water District	-	0.0854	-	0.0854		
	Urban Road Maintenance	-	0.2456	-	0.2456		
		F 3500	F 2004	2.0074	42 (102		
	Total Tax Rate	5.3508	5.2224	3.0671	13.6403		

x Code	District	School	Government	Unlimited	Total		
015.17	Washington County	_	2.8884	0.0674	2.9558		
15.17	Washington County Forest Grove Rural Fire District	-	1.2766	-	1.2766		
	Forest Grove School District	4.9142	-	2.6027	7.5169		
	Metro	-	0.1926	0.3974	0.5900		
	NW Regional ESD	0.1538	0.1926	-	0.1538		
	Port of Portland	-	0.0701	-	0.1338		
	Portland Community College	0.2828	0.0701	0.3970	0.6798		
	Tri-Met	0.2828	-	0.3970	-		
	Tualatin Soil & Water District	-	0.0854	-	0.0854		
					0.0004		
	Total Tax Rate	5.3508	4.5131	3.4645	13.3284		
	Assessed Value	\$2,399,875					
15.18	Washington County	_	2.8400	0.0674	2.9074		
	City of Forest Grove	-	5.4702	-	5.4702		
	Clean Water Services		-	_	-		
	Forest Grove School District	4.8084	_	2.5748	7.3832		
	Metro	-	0.1906	0.3974	0.5880		
	NW Regional ESD	0.1505	-	-	0.1505		
	Port of Portland	-	0.0686	-	0.0686		
	Portland Community College	0.2768	-	0.3970	0.6738		
	Tri-Met	_	_	-	-		
	Tualatin Soil & Water District	_	0.0836	-	0.0836		
	Urban Renewal - Forest Grove	-	0.2819	-	0.2819		
	Total Tax Rate	5.2357	8.9349	3.4366	17.6072		
	Assessed Value \$165,912,104						
15.19	Washington County	-	2.8400	0.0674	2.9074		
-5.15	City of Forest Grove		5.4702	-	5.4702		
	Clean Water Services		-	_	-		
	Forest Grove School District	4.8084		2.5748	7.3832		
	Metro	-	0.1906	0.3974	0.5880		
	NW Regional ESD	0.1505	-	-	0.1505		
	Port of Portland	-	0.0686	-	0.0686		
	Portland Community College	0.2768	-	0.3970	0.6738		
	Tri-Met	-		-	-		
	Tualatin Soil & Water District	_	0.0836	_	0.0836		
	Urban Renewal - Forest Grove	-	0.2819		0.2819		
	Total Tax Rate	5.2357	8.9349	3.4366	17.6072		

ax Code	District	School	Government	Unlimited	Total		
015.20	Washington County	-	2.8884	0.0674	2.9558		
	Clean Water Services	_	_	-	_		
	Enhanced Sheriff Patrol	-	1.3165	-	1.3165		
	Forest Grove Rural Fire District	_	1.2766	-	1.2766		
	Forest Grove School District	4.9142	_	2.6027	7.5169		
	Metro		0.1926	0.3974	0.5900		
	NW Regional ESD	0.1538	-	-	0.1538		
	Port of Portland	_	0.0701	-	0.0701		
	Portland Community College	0.2828	_	0.3970	0.6798		
	Tri-Met	-	_	-	_		
	Tualatin Soil & Water District	_	0.0854	-	0.0854		
	Urban Road Maintenance	-	0.2456	-	0.2456		
	Total Tax Rate	5.3508	6.0752	3.4645	14.8905		
	Assessed Value	\$1,623,120					
015.21	Washington County	-	2.8884	0.0674	2.9558		
	Enhanced Sheriff Patrol	-	1.3165	-	1.3165		
	Forest Grove Rural Fire District	-	1.2766	-	1.2766		
	Forest Grove School District	4.9142	_	2.6027	7.5169		
	NW Regional ESD	0.1538	_	-	0.1538		
	Port of Portland	-	0.0701	-	0.0701		
	Portland Community College	0.2828	-	0.3970	0.6798		
	, C	-	_	-	_		
	Tualatin Soil & Water District	-	0.0854	-	0.0854		
	Urban Road Maintenance	-	0.2456	-	0.2456		
	Total Tax Rate	5.3508	5.8826	3.0671	14.3005		
	Assessed Value \$52,830						
015.22	Washington County	-	2.8400	0.0674	2.9074		
	City of Forest Grove	-	5.4702	-	5.4702		
	Forest Grove School District	4.8084	-	2.5748	7.3832		
	Metro	-	0.1906	0.3974	0.5880		
	NW Regional ESD	0.1505	-	-	0.1505		
	Port of Portland	-	0.0686	-	0.0686		
	Portland Community College	0.2768	-	0.3970	0.6738		
	Tri-Met	-	-	-	-		
	Tualatin Soil & Water District	-	0.0836	-	0.0836		
	Urban Renewal - Forest Grove	-	0.2819	-	0.2819		
	Total Tax Rate	5.2357	8.9349	3.4366	17.6072		

x Code	District	School	Government	Unlimited	Total
)15.23	Washington County	-	2.8884	0.0674	2.9558
	Cornelius Rural Fire District	-	0.6164	-	0.6164
	Forest Grove School District	4.9142	-	2.6027	7.5169
	NW Regional ESD	0.1538	-	-	0.1538
	Port of Portland	-	0.0701	-	0.0701
	Portland Community College	0.2828	-	0.3970	0.6798
	Tri-Met	-	-	-	-
	Tualatin Soil & Water District	-	0.0854	-	0.0854
	Total Tax Rate	5.3508	3.6603	3.0671	12.0782
	Assessed Value	\$13,143,396			
15.24	Washington County	-	2.8400	0.0674	2.9074
	City of Forest Grove	<u> </u>	5.4702	-	5.4702
	Forest Grove School District	4.8084	-	2.5748	7.3832
	NW Regional ESD	0.1505	-	-	0.1505
	Port of Portland	-	0.0686	-	0.0686
	Portland Community College	0.2768	-	0.3970	0.6738
	Tualatin Soil & Water District	-	0.0836	-	0.0836
	Urban Renewal - Forest Grove	-	0.2799	-	0.2799
					0.2700
	Total Tax Rate	5.2357	8.7423	3.0392	17.0172
	Assessed Value	\$2,623,160			
15.25	Washington County	-	2.8400	0.0674	2.9074
	City of Forest Grove	-	5.4702	-	5.4702
	Forest Grove School District	4.8084	-	2.5748	7.3832
	NW Regional ESD	0.1505	-	-	0.1505
	Port of Portland	-	0.0686	-	0.0686
	Portland Community College	0.2768	-	0.3970	0.6738
	Tri-Met	-	-	-	-
	Tualatin Soil & Water District	-	0.0836	-	0.0836
	Urban Renewal - Forest Grove	-	0.2799	-	0.2799
	Total Tax Rate	5.2357	8.7423	3.0392	17.0172

x Code	District	School	Government	Unlimited	Total
		_			
15.26	Washington County	-	2.8884	0.0674	2.9558
	Forest Grove School District	4.9142	-	2.6027	7.5169
	Gaston Rural Fire District	-	1.7621	-	1.7621
	NW Regional ESD	0.1538	-	-	0.1538
	Port of Portland	-	0.0701	-	0.0701
	Portland Community College	0.2828	-	0.3970	0.6798
	Tualatin Soil & Water District	-	0.0854	-	0.0854
	Total Tax Rate	5.3508	4.8060	3.0671	13.2239
, i	Assessed Value	\$19,570,268			
15.27	Washington County	-	2.8884	0.0674	2.9558
	Forest Grove Rural Fire District	-	1.2766	-	1.2766
	Forest Grove School District	4.9142	-	2.6027	7.5169
	NW Regional ESD	0.1538	-	-	0.1538
	Port of Portland	-	0.0701	-	0.0701
	Portland Community College	0.2828	-	0.3970	0.6798
	Tri-Met	-	-	-	-
	Tualatin Soil & Water District	-	0.0854	-	0.0854
	Total Tax Rate	5.3508	4.3205	3.0671	12.7384
	Assessed Value	\$16,938,114	4.3203	5.0071	12.7 504
		<i><i><i>↓</i>10,550,114</i></i>			
15.28	Washington County	-	2.8884	0.0674	2.9558
	Cornelius Rural Fire District	-	0.6164	-	0.6164
	Forest Grove School District	4.9142	- 0.1026	2.6027	7.5169
	Metro	- 0.1528	0.1926	0.3974	0.5900
	NW Regional ESD Port of Portland	0.1538	- 0.0701	-	0.1538
	Port of Portland Portland Community College			0.3970	0.0701
		0.2828	-	0.3970	- 0.6798
	Tri-Met Tualatin Soil & Water District	-	- 0.0854	-	- 0.0854
			0.0654	-	0.0654
	Total Tax Rate	5.3508	3.8529	3.4645	12.6682

City of Co Clean Wa Forest Gro NW Regio Port of Po Portland C Tri-Met Tualatin S Total Tax Assessed 1 D15.31 Washingt Forest Gro Port of Po Portland C Tualatin S Port of Po Portland C Tualatin S D15.33 Washingt City of For Clean Wa	ater Services rove School District onal ESD ortland Community College Soil & Water District x Rate Value ton County rove Rural Fire District rove School District onal ESD ortland	- - 4.8782 - 0.1530 - 0.2814 - 0.2814 - 5.3126 \$25,605,146	2.8766 4.4496 - - 0.1921 - 0.0698 - - 0.0850 - 0.0850 7.6731 7.6731	0.0674 - 2.5932 0.3974 - - 0.3970 - - 3.4550	2.9440 4.4496 - 7.4714 0.5895 0.1530 0.0698 0.6784 - 0.0850 16.4407
City of Co Clean Wa Forest Gro Metro NW Regio Port of Po Portland C Tri-Met Tualatin S Total Tax Assessed D15.31 Washingto Forest Gro Port of Po Portland C Tualatin S Total Tax Assessed 1 Total Tax Assessed 1 Total Tax Assessed 1	ornelius ater Services rove School District onal ESD ortland Community College Soil & Water District Soil & Water District Value ton County rove Rural Fire District rove School District onal ESD ortland	- 4.8782 - 0.1530 - 0.2814 - 0.2814 - 5.3126 \$25,605,146	4.4496 - - 0.1921 - 0.0698 - - 0.0850 7.6731 2.8884	- 2.5932 0.3974 - - 0.3970 - - 3.4550	4.4496 - 7.4714 0.5895 0.1530 0.0698 0.6784 - 0.0850
Clean Wa Forest Gro Metro NW Regio Port of Po Portland C Tri-Met Tualatin S Total Tax Assessed NW Regio Port of Po Portland C Forest Gro Forest Gro NW Regio Port of Po Portland C Tualatin S Total Tax Assessed Total Tax Assessed U Total Tax Assessed C Tualatin S	ater Services rove School District onal ESD ortland Community College Soil & Water District x Rate Value ton County rove Rural Fire District rove School District onal ESD ortland	- 4.8782 - 0.1530 - 0.2814 - 0.2814 - - 5.3126 \$25,605,146	- 0.1921 - 0.0698 - - 0.0850 7.6731 2.8884	- 2.5932 0.3974 - - 0.3970 - - 3.4550	- 7.4714 0.5895 0.1530 0.0698 0.6784 - 0.0850
Port of Po Portland C Tri-Met Tualatin S Total Tax Assessed Port of Po Portland C Tri-Met Tualatin S Total Tax Assessed Port of Po Port of Po Portland C Tualatin S Total Tax Assessed Tualatin S S Port of Po Port of Po Portland C Tualatin S S S S S S S S S S S S S S S S S S S	rove School District onal ESD ortland Community College Soil & Water District x Rate ton County rove Rural Fire District rove School District onal ESD ortland	 4.8782 - 0.1530 - 0.2814 - - - 5.3126 \$25,605,146 	- 0.1921 - 0.0698 - 0.0850 - 0.0850 - 7.6731 2.8884	2.5932 0.3974 - - 0.3970 - - 3.4550	7.4714 0.5895 0.1530 0.0698 0.6784 - 0.0850
Metro NW Regio Port of Po Portland C Tri-Met Tualatin S Total Tax Assessed 1 Port of Po Port of Po Port of Po Port of Po Port of Po Portland C Tualatin S Total Tax Assessed 1 Total Tax Assessed 1	onal ESD ortland Community College Soil & Water District x Rate Value ton County rove Rural Fire District rove School District onal ESD ortland	- 0.1530 - 0.2814 - 0.2814 5.3126 5.3126 \$25,605,146	0.1921 - 0.0698 - - 0.0850 7.6731 2.8884	0.3974 - - 0.3970 - - 3.4550	0.5895 0.1530 0.0698 0.6784 - 0.0850
NW Regio Port of Po Portland C Tri-Met Tualatin S Total Tax Assessed T NW Regio Port of Po Portand C Tualatin S Port of Po Portland C Tualatin S Total Tax Assessed T Total Tax Assessed T	ortland Community College Soil & Water District x Rate ton County rove Rural Fire District rove School District onal ESD ortland	0.1530 - 0.2814 - - - - - - - 5.3126 \$25,605,146 ↓ - - - - - - - - - - - - -	- 0.0698 0.0850 7.6731	- 0.3970 3.4550	0.1530 0.0698 0.6784 - 0.0850
Port of Po Portland C Tri-Met Tualatin S Total Tax Assessed NW Regio Port of Po Portland C Tualatin S Port of Po Portland C Tualatin S Total Tax Assessed NW Regio Port of Po Portland C Tualatin S S S S S S S S S S S S S S S S S S S	ortland Community College Soil & Water District x Rate ton County rove Rural Fire District rove School District onal ESD ortland	- 0.2814	0.0698 - - 0.0850 7.6731 2.8884	0.3970 - - 3.4550	0.0698 0.6784 - 0.0850
Portland C Tri-Met Tualatin S Total Tax Assessed Total Tax Assessed Port of Po Port of Po Portland C Tualatin S Total Tax Assessed Tualatin S S S S S S S S S S S S S S S S S S S	Community College Soil & Water District K Rate Value ton County rove Rural Fire District rove School District onal ESD ortland	0.2814 - - - - - - - - - - 4.9142	- - 0.0850 7.6731	0.3970 - - 3.4550	0.6784 - 0.0850
Tri-Met Tualatin S Total Tax Assessed 1 Total Tax Assessed 1 Total Tax Forest Gro Port of Po Portland C Tualatin S Total Tax Assessed 1 Tualatin S	Soil & Water District x Rate Value ton County rove Rural Fire District rove School District onal ESD ortland		- 0.0850 7.6731		- 0.0850
Tualatin S Tualatin S Total Tax Assessed 15.31 Washingtu Forest Gro Port of Po Portland C Tualatin S Total Tax Assessed 15.33 Washingtu City of For Clean Wa Forest Gro	x Rate Value ton County rove Rural Fire District rove School District onal ESD ortland		0.0850 7.6731 2.8884	- 3.4550	0.0850
Total Tax Assessed 1 P15.31 Washingth Forest Gro Port of Po Portland C Tualatin S Total Tax Assessed 1 P15.33 Washingth City of For Clean Wa Forest Gro	x Rate Value ton County rove Rural Fire District rove School District onal ESD ortland	5.3126 \$25,605,146 - - - 4.9142	2.8884	3.4550	
Assessed 1 15.31 Washingte Forest Gro Forest Gro Port of Po Portland C Tualatin S Total Tax Assessed 1 15.33 Washingte City of For Clean Wa Forest Gro	Value ton County rove Rural Fire District rove School District onal ESD ortland	\$25,605,146 - - 4.9142	2.8884		16.4407
Assessed 1 P15.31 Washingte Forest Gro Forest Gro Port of Po Portland C Tualatin S Total Tax Assessed 1 P15.33 Washingte City of For Clean Wa Forest Gro	Value ton County rove Rural Fire District rove School District onal ESD ortland	\$25,605,146 - - 4.9142	2.8884		
115.31 Washingt Forest Gro Forest Gro NW Regio Port of Po Portland C Tualatin S Total Tax Assessed 1 115.33 Washingt City of For Clean Wa Forest Gro	ton County rove Rural Fire District rove School District onal ESD ortland	- - 4.9142		0.0674	
Forest Gro Forest Gro NW Regio Port of Po Portland C Tualatin S Total Tax Assessed 1 15.33 Washingto City of Forest Gro	rove Rural Fire District rove School District onal ESD ortland	- 4.9142		0.0674	
Forest Gro NW Regio Port of Po Portland C Tualatin S Total Tax Assessed 1 15.33 Washingto City of For Clean Wa Forest Gro	rove School District onal ESD ortland	4.9142	1.2766	0.0074	2.9558
NW Regio Port of Po Portland C Tualatin S Total Tax Assessed City of For Clean Wa Forest Gro	onal ESD ortland			-	1.2766
Port of Po Portland C Tualatin S Total Tax Assessed S15.33 Washingto City of For Clean Wa Forest Gro	ortland	0.1538	-	2.6027	7.5169
Portland C Tualatin S Total Tax Assessed T City of For Clean Wa Forest Gro			-	-	0.1538
Tualatin S Tualatin S Total Tax Assessed City of For Clean Wa Forest Gro		-	0.0701	-	0.0701
Total Tax Assessed 15.33 Washingto City of For Clean Wa Forest Gro	Community College	0.2828	-	0.3970	0.6798
Assessed 1 15.33 Washingto City of For Clean Wa Forest Gro	Soil & Water District	-	0.0854	-	0.0854
Assessed 15.33 Washingto City of For Clean Wa Forest Gro					
Assessed 15.33 Washingto City of For Clean Wa Forest Gro	x Rate	5.3508	4.3205	3.0671	12.7384
15.33 Washingto City of For Clean Wa Forest Gro		\$62,167,883			
City of For Clean Wa Forest Gro					
City of For Clean Wa Forest Gro	ton County	-	2.8400	0.0674	2.9074
Clean Wa Forest Gro	prest Grove	-	5.4702	-	5.4702
Forest Gro	ater Services	-	-	-	-
Motro	rove School District	4.8084	-	2.5748	7.3832
IVIEUO		-	0.1906	0.3974	0.5880
NW Regio	onal ESD	0.1505	-	-	0.1505
Port of Po	ortland	-	0.0686	-	0.0686
Portland C	Community College	0.2768	-	0.3970	0.6738
	Soil & Water District	-	0.0836	-	0.0836
Urban Rer	enewal - Forest Grove	-	0.2819	-	0.2819
Total Tax		5.2357	8.9349	3.4366	17.6072

x Code	District	School	Government	Unlimited	Total
				,	
15.38	Washington County	-	2.8766	0.0674	2.9440
	City of Forest Grove	-	-	-	-
	Clean Water Services	-	-	-	-
	Forest Grove School District	4.8782	-	2.5932	7.4714
	Metro	-	0.1921	0.3974	0.5895
	NW Regional ESD	0.1530	-	-	0.1530
	Port of Portland	-	0.0698	-	0.0698
	Portland Community College	0.2814	-	0.3970	0.6784
	Tualatin Soil & Water District	-	0.0850	-	0.0850
	Total Tax Rate	5 2120	2 2225	2.4550	11 0011
	Assessed Value	5.3126 \$118,822,811	3.2235	3.4550	11.9911
17.01	Washington County	-	2.8884	0.0674	2.9558
	City of Rivergrove	-	-	-	-
	Clackamas ESD	0.3687	-	-	0.3687
	Clean Water Services	-	-	-	-
	Lake Oswego School District	6.1107	-	2.0277	8.1384
	Metro	-	0.1926	0.3974	0.5900
	Port of Portland	-	0.0701	-	0.0701
	Portland Community College	0.2828	-	0.3970	0.6798
	Tri-Met	-	-	-	-
	Tualatin Soil & Water District	-	0.0854	-	0.0854
	Tualatin Valley Fire & Rescue	-	1.9752	0.1415	2.1167
	Total Tax Rate	6.7622	5.2117	3.0310	15.0049
	Assessed Value	\$711,780			
17.02	Washington County	-	2.8884	0.0674	2.9558
	City of Tualatin	-	2.2665	0.5914	2.8579
	Clackamas ESD	0.3687	-	-	0.3687
	Clean Water Services	-	-	-	-
	Lake Oswego School District	6.1107	-	2.0277	8.1384
	Metro	-	0.1926	0.3974	0.5900
	Port of Portland	-	0.0701	-	0.0701
	Portland Community College	0.2828	-	0.3970	0.6798
	Tri-Met	-	-	-	-
	Tualatin Soil & Water District	-	0.0854	-	0.0854
	Tualatin Valley Fire & Rescue	-	1.9752	0.1415	2.1167

City of Tualatin - 2.2665 0.5914 2.8579 Clackamas ESD 0.3687 - - 0.3687 Clean Water Services - - - - Lake Oswego School District 6.1107 - 2.0277 8.1384 Metro - 0.1926 0.3974 0.5900 Port of Portland - 0.0701 - 0.0701 Port of Portland - - - - Tri-Met - - - - Tualatin Soil & Water District - 0.0854 - 0.0854 Tualatin Valley Fire & Rescue - 1.9752 0.1415 2.1167 Tatal Tax Rate 6.7622 7.4782 3.6224 17.8628 Assessed Value \$400,160 - - - 017.04 2.8884 0.0674 2.9558 City of Rivergrove - - - - Clackamas ESD 0.3687 - - <th>ax Code</th> <th>District</th> <th>School</th> <th>Government</th> <th>Unlimited</th> <th>Total</th>	ax Code	District	School	Government	Unlimited	Total
City of Tualatin - 2.2665 0.5914 2.2575 Clackamas ESD 0.3687 - - 0.3687 Cleak Oxwego School District 6.1107 - 2.0277 8.1384 Metro - 0.0701 - 0.0701 Port of Portland - 0.0701 - 0.0701 Port of Portland - 0.0701 - - - Tualatin Soll & Water District - <t< td=""><td>017.03</td><td>Washington County</td><td>-</td><td>2.8884</td><td>0.0674</td><td>2.9558</td></t<>	017.03	Washington County	-	2.8884	0.0674	2.9558
Clackamas ESD 0.3687 - - 0.3687 Clean Water Services - - - - - Lake Oswego School District 6.107 - 2.0277 8.1384 Metro - 0.1926 0.3974 0.5900 Port of Portland - 0.0701 - 0.0701 Port of Portland - 0.3970 0.6798 Rivergrove Water District - - - - Tualatin Soll & Water District - 0.0854 - 0.0854 Tualatin Soll & Water District - 1.9752 0.1415 2.1167 Tualatin Soll & Water District - 1.9752 0.1415 2.1167 Tualatin Soll & Water Starte 5400.160 - - - - 017.04 Washington County - 2.8884 0.06674 2.9558 Cliq of Rivergrove - - - - - Clackamas ESD 0.3687 - 0.3774 <			_	2.2665	0.5914	2.8579
Lake Oswego School District 6.1107 - 2.0277 8.1384 Metro - 0.1326 0.3374 0.5900 Port of Portland - 0.0701 - 0.0701 Portland Community College 0.2828 - 0.3370 0.6798 Rivergrow Water District - - - - Ti-Met - - 0.0354 - 0.0854 Tualatin Soll & Water District - 0.0854 - 0.0854 Tualatin Soll & Water District - 1.3752 0.1415 2.1167 Total Tax Rate 6.7622 7.4782 3.6224 17.8628 Assessed Value - - - - Oltor Marker Strokes - - - - Clay of Rivergrove - - - - Clay of Rivergrove School District 6.1107 - 2.0277 8.1384 Metro - 0.1926 0.3970 0.6798 Rivergrove W			0.3687	-	-	0.3687
Lake Oswego School District 6.1107 - 2.0277 8.1384 Metro - 0.1926 0.3974 0.5900 Port of Portiand - 0.0701 - 0.0701 Portiand Community College 0.2828 - 0.3970 0.6798 Rivergrow Water District - - - - Tri-Met - - 0.972 0.1415 2.1167 Tualatin Soll & Water District - 0.0854 - 0.0854 Tualatin Soll & Water District - 1.9752 0.1415 2.1167 Total Tax Rate 6.7622 7.4782 3.6224 17.8628 Assessed Value - - - - Olf OM - - - - Clay of Rivergrove - - - - Clay of Rivergrove - - - - Clay of Rivergrove - - - - Clackamas ESD 0.3687 <td< td=""><td></td><td></td><td></td><td>_</td><td>-</td><td></td></td<>				_	-	
Metro 0.1926 0.3974 0.5900 Port of Portiand - 0.0701 - 0.0701 Port of Portiand - 0.3700 - 0.0701 Rivergrove Water District - - - - Tri-Met - - - - - Tualatin Soil & Water District - 0.0854 - 0.0854 Tualatin Soil & Water District - 1.9752 0.1415 2.1167 Tualatin Valley Fire & Rescue - 1.9752 0.1415 2.1167 Total Tax Rate 6.7622 7.4782 3.6224 17.8628 Assessed Value \$400,160 - - - City of Rivergrove - - - - - Cita Water Services 0.3687 - - 0.3687 - - - - Metro - 0.3687 - 0.3697 0.3697 0.3070 0.6798 Metro -			6.1107	-	2.0277	8.1384
Port of Portland - 0.0701 - 0.0701 Portland Community College 0.2828 - 0.3770 0.6778 Rivergrove Water District - - - - Tri-Met - - - - Tualatin Soll & Water District - 0.0854 - 0.0854 Tualatin Soll & Water District - 1.9752 0.1415 2.1167 Total Tax Rate 6.7622 7.4782 3.6224 17.8628 Assessed Value 5400,160 - - - Olt204 Washington County - 2.8884 0.0674 2.9558 City of Rivergrove - - - 0.3687 - 0.3687 Clean Water Services - - 0.1026 0.3974 0.5900 Port of Portland - 0.0701 - 0.0701 - 0.0701 Portland Community College 0.2828 - 0.3970 0.6784 Rivergrove Water District <td></td> <td>-</td> <td>_</td> <td>0.1926</td> <td>0.3974</td> <td>0.5900</td>		-	_	0.1926	0.3974	0.5900
Rivergrove Water District - - - Tri-Net - 0.0854 - 0.0854 Tualatin Valley Fire & Rescue - 1.9752 0.1415 2.1167 Tualatin Valley Fire & Rescue - 1.9752 0.1415 2.1167 Total Tax Rate 6.7622 7.4782 3.6224 17.8628 Assessed Value 5400,160 - - - 017.04 Washington County - 2.8884 0.0674 2.9558 City of Rivergrove - - 0.3687 - - 0.3687 Clean Water Services - - - 0.3687 - 0.3687 Clean Water Services - - - 0.3687 - 0.3687 Clean Water Services - 0.0701 - 0.0701 - 0.0701 Port of Portland - 0.0701 - 0.6798 - - - Tualatin Soil & Water District - 0.0854			-			
Rivergrove Water District - - - Tri-Net - 0.0854 - 0.0854 Tualatin Valley Fire & Rescue - 1.9752 0.1415 2.1167 Tualatin Valley Fire & Rescue - 1.9752 0.1415 2.1167 Total Tax Rate 6.7622 7.4782 3.6224 17.8628 Assessed Value 5400,160 - - - 017.04 Washington County - 2.8884 0.0674 2.9558 City of Rivergrove - - 0.3687 - - 0.3687 Clean Water Services - - - 0.3687 - 0.3687 Clean Water Services - - - 0.3687 - 0.3687 Clean Water Services - 0.0701 - 0.0701 - 0.0701 Port of Portland - 0.0701 - 0.6798 - - - Tualatin Soil & Water District - 0.0854		Portland Community College	0.2828	-	0.3970	0.6798
Tri-Met - - - Tualatin Soil & Water District - 0.0854 - 0.0854 Tualatin Valley Fire & Rescue - 1.9752 0.1415 2.1167 Total Tax Rate 6.7622 7.4782 3.6224 17.8628 Assessed Value 5400,160 - - - 017.04 Washington County - 2.8884 0.0674 2.9558 City of Rivergrove - - - - - Clackamas ESD 0.3687 - - - - Lake Oswego School District 6.1107 - 2.0374 0.5900 Port of Portland - 0.0701 - 0.0701 Port of Portland - 0.701 - - Tri-Met - - - - Talatin Soil & Water District - 0.0854 - 0.0854 Tualatin Soil & Water District - 0.19752 0.1415 2.1167 Tal			_	-	-	_
Tualatin Valley Fire & Rescue - 1.9752 0.1415 2.1167 Total Tax Rate 6.7622 7.4782 3.6224 17.8628 Assessed Value 5400,160 - - - - 017.04 Washington County - 2.8884 0.0674 2.9558 City of Rivergrove - - - - - - Clean Water Services - - - - - - Leke Oswego School District 6.1107 - 0.0701 - 0.0701 Port of Portland - 0.0701 - 0.0701 - - - Rivergrove Water District - 0.0854 - 0.0854 Tualatin Soli & Water District - 0.0854 - 0.0854 Tualatin Valley Fire & Rescue - 1.9752 0.1415 2.1167 Metro - - - - - Assessed Volue \$5,969,980 - 0.08687			-	-	-	-
Total Tax Rate 6.7622 7.4782 3.6224 17.8628 Assessed Value \$400,160 5400,160 - <td></td> <td>Tualatin Soil & Water District</td> <td>-</td> <td>0.0854</td> <td>-</td> <td>0.0854</td>		Tualatin Soil & Water District	-	0.0854	-	0.0854
Total Tax Rate 6.7622 7.4782 3.6224 17.8628 Assessed Value \$400,160			-		0.1415	
Assessed Value \$400,160 017.04 Washington County - 2.8884 0.0674 2.9558 City of Rivergrove - - - - - Clackamas ESD 0.3687 - - - - Lake Oswego School District 6.1107 - 2.0277 8.1384 Metro - 0.1926 0.3974 0.5900 Port of Portland - 0.0701 - 0.0701 Portland Community College 0.2828 - 0.3970 0.6798 Rivergrove Water District - - - - Tualatin Soli & Water District - 0.0854 - 0.0854 Tualatin Valley Fire & Rescue - 1.9752 0.1415 2.1167 Massesed Value \$5,969,980 - - - - Otal Tax Rate 6.7622 5.2117 3.0310 15.0049 Assessed Value \$5,969,980 - - - -		,				
Assessed Value \$400,160 017.04 Washington County - 2.8884 0.0674 2.9558 City of Rivergrove - - - - - Clackamas ESD 0.3687 - - - - Lake Oswego School District 6.1107 - 2.0277 8.1384 Metro - 0.1926 0.3974 0.5900 Port of Portland - 0.0701 - 0.0701 Portland Community College 0.2828 - 0.3970 0.6798 Rivergrove Water District - - - - Tualatin Soli & Water District - 0.0854 - 0.0854 Tualatin Valley Fire & Rescue - 1.9752 0.1415 2.1167 Massesed Value \$5,969,980 - - - - Otal Tax Rate 6.7622 5.2117 3.0310 15.0049 Assessed Value \$5,969,980 - - - -		Total Tax Rate	6.7622	7.4782	3.6224	17.8628
017.04 Washington County - 2.8884 0.0674 2.9558 City of Rivergrove -		Assessed Value	\$400.160	1		
City of Rivergrove - - - . Clackamas ESD 0.3687 - 0.3687 0.3687 Clean Water Services - - 0.3687 0.3687 Lake Oswego School District 6.1107 - 2.0277 8.1384 Metro - 0.1926 0.3974 0.5900 Port of Portland - 0.0701 - 0.0701 Port of Portland - 0.0701 - 0.7701 Port of Portland - 0.0701 - 0.7701 Port of Vater District - - - - - Tualatin Soil & Water District - 0.0854 - 0.0854 Tualatin Valley Fire & Rescue 55.969,980 - 0.3687 - 0.3687 Clean Water Services - - - - - Otroof S5.969,980 - 0.3687 - - Clackamas ESD 0.3687 - - 0.3687 <td></td> <td></td> <td></td> <td></td> <td></td> <td></td>						
City of Rivergrove - - - . Clackamas ESD 0.3687 - 0.3687 0.3687 Clean Water Services - - 0.3687 0.3687 Lake Oswego School District 6.1107 - 2.0277 8.1384 Metro - 0.1926 0.3974 0.5900 Port of Portland - 0.0701 - 0.0701 Port of Portland - 0.0701 - 0.7701 Port of Portland - 0.0854 - 0.0854 Tualatin Soil & Water District - 0.0854 - 0.0854 Tualatin Valley Fire & Rescue - 1.9752 0.1415 2.1167 Total Tax Rate 6.7622 5.2117 3.0310 15.0049 Assessed Value \$5,969,980	017.04	Washington County	-	2.8884	0.0674	2.9558
Clackamas ESD 0.3687 - - 0.3687 Clean Water Services - 0.0701 Port of Portland - 0.0701 - 0.0701 Port of Portland - 0.0701 - 0.0701 Port of Portland - 0.0701 - 0.0701 - 0.0701 - 0.0701 - 0.0701 - 0.0701 - 0.0701 - 0.0701 - 0.0854 - 0.0854 - 0.0854 - 0.0854 - 0.0854 - 0.0854 - 0.3687 - - - - - - - - -			_			
Clean Water Services - - - - Lake Oswego School District 6.1107 - 2.0277 8.1384 Metro - 0.1926 0.3974 0.5900 Port of Portland - 0.0701 - 0.0701 Portand Community College 0.2828 - 0.3970 0.6798 Rivergrove Water District - - - - Tu-Met - 0.0854 - 0.0854 Tualatin Soil & Water District - 0.0854 - 0.0854 Tualatin Valley Fire & Rescue - 1.9752 0.1415 2.1167 - - - - - - Total Tax Rate 6.7622 5.2117 3.0310 15.0049 Assessed Value \$5,969,980 - - - 017.05 Washington County - 2.8884 0.0674 2.9558 Clean Water Services - - - - -			0.3687	-	-	0.3687
Lake Oswego School District 6.1107 - 2.0277 8.1384 Metro - 0.1926 0.3974 0.5900 Port of Portland - 0.0701 - 0.0701 Port of Portland - 0.0701 - 0.0701 Port of Portland - 0.0701 - 0.0701 Port of Portland Community College 0.2828 - 0.3970 0.6798 Rivergrove Water District - - - - - Talatin Soil & Water District - 0.0854 - 0.0854 Tualatin Valley Fire & Rescue - 1.9752 0.1415 2.1167 Metro - 1.9752 0.1415 2.1167 Metro - 1.9752 0.1415 2.1167 Jassessed Value S5,969,980 - 0.3687 Clackamas ESD 0.3687 - - - Clackamas ESD 0.3687 - 1.3165 - 1.3165 Lake Osweg				_	-	
Metro - 0.1926 0.3974 0.5900 Port of Portland - 0.0701 - 0.0701 Portland Community College 0.2828 - 0.3970 0.6798 Rivergrove Water District - - - - Tri-Met - - 0.0854 - 0.0854 Tualatin Soil & Water District - 0.0854 - 0.0854 Tualatin Valley Fire & Rescue - 1.9752 0.1415 2.1167 Tualatin Valley Fire & Rescue 55,969,980 - - - 017.05 Washington County - 2.8884 0.0674 2.9558 Clackamas ESD 0.3687 - - 0.3687 Clean Water Services - - - - Enhanced Sheriff Patrol - 1.3165 - 1.3165 Lake Oswego School District 6.1107 - 2.0277 8.1384 Metro - 0.1926 0.3970 0.6798 <td></td> <td></td> <td>6.1107</td> <td>_</td> <td>2.0277</td> <td>8.1384</td>			6.1107	_	2.0277	8.1384
Port of Portland - 0.0701 - 0.0701 Portland Community College 0.2828 - 0.3970 0.6798 Rivergrove Water District - - - - Tri-Met - 0.0854 - 0.0854 Tualatin Soil & Water District - 0.0854 - 0.0854 Tualatin Valley Fire & Rescue - 1.9752 0.1415 2.1167 Tualatin Valley Fire & Rescue - 1.9752 0.0674 2.9558 Otal Tax Rate 6.7622 5.2117 3.0310 15.0049 Assessed Value \$55,969,980 - 0.3687 - Otal Tax Rate 6.7622 5.2117 3.0310 15.0049 Assessed Value \$55,969,980 - 0.3687 - Clackamas ESD 0.3687 - - 0.3687 Clean Water Services - - - - Enhanced Sheriff Patrol - 1.3165 - 1.3165 La				0.1926		
Portland Community College 0.2828 - 0.3970 0.6798 Rivergrove Water District - - - - Tri-Met - 0.0854 - 0.0854 Tualatin Soil & Water District - 0.0854 - 0.0854 Tualatin Valley Fire & Rescue - 1.9752 0.1415 2.1167 Total Tax Rate 6.7622 5.2117 3.0310 15.0049 Assessed Value \$55,969,980 - 0.0674 2.9558 Olt.05 Quarter Services - - - Clackamas ESD 0.3687 - - 0.3687 Clean Water Services - - - - Enhanced Sheriff Patrol - 1.3165 - 1.3165 Lake Oswego School District 6.1107 - 2.0277 8.1384 Metro - 0.0701 - 0.0701 Port of Portland - 0.2828 - 0.3970 0.6798 T			_			
Rivergrove Water District - - - Tri-Met - 0.0854 - 0.0854 Tualatin Soil & Water District - 0.0854 - 0.0854 Tualatin Soil & Water District - 1.9752 0.1415 2.1167 Tualatin Valley Fire & Rescue - 1.9752 0.1415 2.1167 Total Tax Rate 6.7622 5.2117 3.0310 15.0049 Assessed Value \$5,969,980 - 0.3687 - - 0.3687 Clackamas ESD 0.3687 - - 0.3687 - - 0.3687 Clean Water Services - - - - - - Enhanced Sheriff Patrol - 1.3165 - 1.3165 - - - Lake Oswego School District 6.1107 - 2.0277 8.1384 Metro - 0.1926 0.3974 0.5900 Port of Portland - - - - <t< td=""><td></td><td>Portland Community College</td><td>0.2828</td><td>_</td><td>0.3970</td><td></td></t<>		Portland Community College	0.2828	_	0.3970	
Tri-Met - - - Tualatin Soil & Water District - 0.0854 - 0.0854 Tualatin Valley Fire & Rescue - 1.9752 0.1415 2.1167 Total Tax Rate 6.7622 5.2117 3.0310 15.0049 Assessed Value \$5,969,980 - - - 017.05 Washington County - 2.8884 0.0674 2.9558 Clackamas ESD 0.3687 - - 0.3687 Clackamas ESD 0.3687 - - 0.3687 Clackamas ESD 0.3687 - - - Enhanced Sheriff Patrol - 1.3165 - 1.3165 Lake Oswego School District 6.1107 - 2.0277 8.1384 Metro - 0.1926 0.3974 0.5900 Port of Portland - - - - Tri-Met - - - - Tualatin Soil & Water District - 0.0245				_		
Tualatin Valley Fire & Rescue - 1.9752 0.1415 2.1167 Total Tax Rate 6.7622 5.2117 3.0310 15.0049 Assessed Value \$5,969,980 5.917 3.0310 15.0049 O17.05 Washington County - 2.8884 0.0674 2.9558 Clackamas ESD 0.3687 - - 0.3687 Clean Water Services - - 0.3687 Clean Water Services - - - Enhanced Sheriff Patrol - 1.3165 - 1.3165 Lake Oswego School District 6.1107 - 2.0277 8.1384 Metro - 0.0701 - 0.0701 Port of Portland - 0.0701 - 0.0701 Portland Community College 0.2828 - 0.3970 0.6798 Tri-Met - - - - Tualatin Soil & Water District - 0.0854 - 0.0854 Tualatin Valley Fire & Rescue			_	-	-	_
Tualatin Valley Fire & Rescue - 1.9752 0.1415 2.1167 Total Tax Rate 6.7622 5.2117 3.0310 15.0049 Assessed Value \$5,969,980 5.917 3.0310 15.0049 O17.05 Washington County - 2.8884 0.0674 2.9558 Clackamas ESD 0.3687 - - 0.3687 Clean Water Services - - 0.3687 Clean Water Services - - - Enhanced Sheriff Patrol - 1.3165 - 1.3165 Lake Oswego School District 6.1107 - 2.0277 8.1384 Metro - 0.0701 - 0.0701 Port of Portland - 0.0701 - 0.0701 Portland Community College 0.2828 - 0.3970 0.6798 Tri-Met - - - - Tualatin Soil & Water District - 0.0854 - 0.0854 Tualatin Valley Fire & Rescue		Tualatin Soil & Water District	_	0.0854	-	0.0854
Internation Internation <thinternation< th=""> <thinternation< th=""></thinternation<></thinternation<>		Tualatin Valley Fire & Rescue	_	1.9752	0.1415	2.1167
Assessed Value \$5,969,980 017.05 Washington County - 2.8884 0.0674 2.9558 Clackamas ESD 0.3687 - - 0.3687 Clean Water Services - - - - Enhanced Sheriff Patrol - 1.3165 - 1.3165 Lake Oswego School District 6.1107 - 2.0277 8.1384 Metro - 0.1926 0.3974 0.5900 Port of Portland - 0.0701 - 0.0701 Portland Community College 0.2828 - 0.3970 0.6798 Tri-Met - - - - - Tualatin Soil & Water District - 0.0854 - 0.0854 Tualatin Valley Fire & Rescue - 1.9752 0.1415 2.1167 Urban Road Maintenance - 0.2456 - 0.2456		,				
Assessed Value \$5,969,980 017.05 Washington County - 2.8884 0.0674 2.9558 Clackamas ESD 0.3687 - - 0.3687 Clean Water Services - - - - Enhanced Sheriff Patrol - 1.3165 - 1.3165 Lake Oswego School District 6.1107 - 2.0277 8.1384 Metro - 0.1926 0.3974 0.5900 Port of Portland - 0.0701 - 0.0701 Portland Community College 0.2828 - 0.3970 0.6798 Tri-Met - - - - - Tualatin Soil & Water District - 0.0854 - 0.0854 Tualatin Valley Fire & Rescue - 1.9752 0.1415 2.1167 Urban Road Maintenance - 0.2456 - 0.2456		Total Tax Rate	6.7622	5.2117	3.0310	15.0049
017.05 Washington County - 2.8884 0.0674 2.9558 Clackamas ESD 0.3687 - - 0.3687 Clean Water Services - - - - Enhanced Sheriff Patrol - 1.3165 - 1.3165 Lake Oswego School District 6.1107 - 2.0277 8.1384 Metro - 0.1926 0.3974 0.5900 Port of Portland - 0.0701 - 0.0701 Portland Community College 0.2828 - 0.3970 0.6798 Tri-Met - - - - - Tualatin Soil & Water District - 0.0854 - 0.0854 Tualatin Valley Fire & Rescue - 1.9752 0.1415 2.1167 Urban Road Maintenance - 0.2456 - 0.2456						
Clackamas ESD 0.3687 - - 0.3687 Clean Water Services - 0.0701 - 0.0701 - 0.0701 - 0.0701 - <td></td> <td></td> <td><i>\$3,303,300</i></td> <td></td> <td></td> <td></td>			<i>\$3,303,300</i>			
Clackamas ESD 0.3687 - - 0.3687 Clean Water Services - 0.0701 - 0.0701 - 0.0701 - 0.0701 - <td></td> <td></td> <td></td> <td></td> <td></td> <td></td>						
Clean Water Services - - - - Enhanced Sheriff Patrol - 1.3165 - 1.3165 Lake Oswego School District 6.1107 - 2.0277 8.1384 Metro - 0.1926 0.3974 0.5900 Port of Portland - 0.0701 - 0.0701 Portland Community College 0.2828 - 0.3970 0.6798 Tri-Met - - - - - Tualatin Soil & Water District - 0.0854 - 0.0854 Tualatin Valley Fire & Rescue - 1.9752 0.1415 2.1167 Urban Road Maintenance - 0.2456 - 0.2456	017.05	Washington County	-	2.8884	0.0674	2.9558
Enhanced Sheriff Patrol - 1.3165 - 1.3165 Lake Oswego School District 6.1107 - 2.0277 8.1384 Metro - 0.1926 0.3974 0.5900 Port of Portland - 0.0701 - 0.0701 Portland Community College 0.2828 - 0.3970 0.6798 Tri-Met - - - - - Tualatin Soil & Water District - 0.0854 - 0.0854 Tualatin Valley Fire & Rescue - 1.9752 0.1415 2.1167 Urban Road Maintenance - 0.2456 - 0.2456		Clackamas ESD	0.3687	-	-	0.3687
Lake Oswego School District 6.1107 - 2.0277 8.1384 Metro - 0.1926 0.3974 0.5900 Port of Portland - 0.0701 - 0.0701 Portland Community College 0.2828 - 0.3970 0.6798 Tri-Met - - - - - Tualatin Soil & Water District - 0.0854 - 0.0854 Tualatin Valley Fire & Rescue - 1.9752 0.1415 2.1167 Urban Road Maintenance - 0.2456 - 0.2456		Clean Water Services	-	-	-	-
Metro - 0.1926 0.3974 0.5900 Port of Portland - 0.0701 - 0.0701 Portland Community College 0.2828 - 0.3970 0.6798 Tri-Met - - - - Tualatin Soil & Water District - 0.0854 - 0.0854 Tualatin Valley Fire & Rescue - 1.9752 0.1415 2.1167 Urban Road Maintenance - 0.2456 - 0.2456		Enhanced Sheriff Patrol	-	1.3165	-	1.3165
Port of Portland - 0.0701 - 0.0701 Port of Portland Community College 0.2828 - 0.3970 0.6798 Tri-Met - - - - - Tualatin Soil & Water District - 0.0854 - 0.0854 Tualatin Valley Fire & Rescue - 1.9752 0.1415 2.1167 Urban Road Maintenance - 0.2456 - 0.2456		Lake Oswego School District	6.1107	-	2.0277	8.1384
Portland Community College 0.2828 - 0.3970 0.6798 Tri-Met - 0.0854 - 0.0854 - 0.0854 - 0.0854 - 0.0854 - 0.01415 2.1167 2.1167 Urban Road Maintenance - 0.2456 - 0.2456 - 0.2456 - 0.2456 - 0.2456 - 0.2456 - <td></td> <td>Metro</td> <td>-</td> <td>0.1926</td> <td>0.3974</td> <td>0.5900</td>		Metro	-	0.1926	0.3974	0.5900
Tri-MetTualatin Soil & Water District-0.0854-0.0854Tualatin Valley Fire & Rescue-1.97520.14152.1167Urban Road Maintenance-0.2456-0.2456		Port of Portland	-	0.0701	-	0.0701
Tualatin Soil & Water District - 0.0854 - 0.0854 Tualatin Valley Fire & Rescue - 1.9752 0.1415 2.1167 Urban Road Maintenance - 0.2456 - 0.2456		Portland Community College	0.2828	-	0.3970	0.6798
Tualatin Valley Fire & Rescue - 1.9752 0.1415 2.1167 Urban Road Maintenance - 0.2456 - 0.2456		Tri-Met	-	-	-	-
Urban Road Maintenance - 0.2456 - 0.2456 October - 0.2456		Tualatin Soil & Water District	-	0.0854	-	0.0854
		Tualatin Valley Fire & Rescue	-	1.9752	0.1415	2.1167
Total Tax Rate 6.7622 6.7738 3.0310 16.5670		Urban Road Maintenance	-	0.2456	-	0.2456
		Total Tax Rate	6.7622	6.7738	3.0310	16.5670

x Code	District	School	Government	Unlimited	Total
47.00	Westington County	-	2,000,4	0.0674	2.0550
17.06	Washington County		2.8884	0.0674	2.9558
	Clackamas ESD	0.3687	- -	-	0.3687
	Clean Water Services	-		-	-
	Enhanced Sheriff Patrol	-	1.3165	-	1.3165
	Lake Oswego School District	6.1107	-	2.0277	8.1384
	Metro Port of Portland	-	0.1926	0.3974	0.5900
		-	0.0701	-	0.0701
	Portland Community College	0.2828	-	0.3970	0.6798
	Rivergrove Water District	-	-	-	-
	Tri-Met Tualatin Soil & Water District	-		-	
		-	0.0854	-	0.0854
	Tualatin Valley Fire & Rescue	-		0.1415	2.1167
	Urban Road Maintenance Total Tax Rate	6.7622	0.2456 6.7738	3.0310	0.2456 16.5670
	Assessed Value		0.7738	3.0310	10.5070
	Assessed value	\$538,410			
17.07	Washington County		2 8984	0.0674	2.0559
17.07	Washington County	-	2.8884		2.9558
	City of Lake Oswego Clackamas ESD	-	4.6637	0.2292	4.8929
		0.3460	-	-	0.3460
	Lake Oswego School District	5.8349	-	1.9220	7.7569
	Metro	-	0.1870	0.3807	0.5677
	Port of Portland	-	0.0661	-	0.0661
	Portland Community College	0.2781	-	0.3970	0.6751
	Tri-Met Tualatin Soil & Water District	-	-	-	-
		-	0.0854	-	0.0854
	Urban Renewal - Lake Oswego	-	0.7518	-	0.7518
	Total Tax Rate	6.4590	8.6424	2.9963	18.0977
	Assessed Value	\$12,652,741			
23.02	Washington County	-	2.8517	0.0674	2.9191
	City of Tigard	-	2.7620	0.3306	3.0926
	NW Regional ESD	0.1514	-	-	0.1514
	Port of Portland	-	0.0690	-	0.0690
	Portland Community College	0.2783	-	0.3970	0.6753
	Tigard/Tualatin Aquatic District	-	0.0883	-	0.0883
	Tigard/Tualatin School District	5.8908	-	1.8008	7.6916
	Tualatin Soil & Water District	-	0.0841	-	0.0841
	Tualatin Valley Fire & Rescue	-	1.9503	0.1415	2.0918
	Urban Renewal - Tigard	-	0.2121	-	0.2121
	Total Tax Rate	6.3205	8.0175	2.7373	17.0753

NW Regional ESD 0.1538 - - 0.1538 Port of Portland - 0.0701 - 0.0701 Port of Portland - 0.0900 - 0.0900 Tigard/Tualatin Aquatic District 5.9892 - 1.8008 7.7900 Tualatin Soil & Vare District - 0.0854 - 0.0854 Tualatin Soil & Vare District - 1.9752 0.1415 2.1167 Total Tax Rate 6.4258 5.1091 2.4067 13.9416 Assessed Value \$7.836,060 - - - Vashington County - 2.8884 0.0674 2.9558 AlLROAD - - - - - Washington County - 2.8884 0.0674 2.9558 AlLROAD City of Tualatin - 0.1538 - - - Mverio - 0.1538 - - 0.0701 - 0.0700 Tigard/Tualatin Aquatic District 5.9892	ax Code	District	School	Government	Unlimited	Total
NW Regional ESD 0.1538 - - 0.1538 Port of Portiand - 0.0701 - 0.0701 Port of Portiand Community College 0.2828 - 0.3970 0.6798 Tigard/Tualatin Aquite District 5.9892 - 1.8008 7.7900 Tualatin Soll & Water District - 0.0554 - 0.0854 Tualatin Valley Fire & Rescue - 1.9752 0.1415 2.1167 Total Tax Rate 6.4258 5.1091 2.4067 13.9416 Assessed Value \$7,836,960 - - - Value \$7,836,960 - - - - Value \$7,836,960 - - - - - Value \$7,836,960 - - 0.1226 0.3974 2.5578 SALROAD City of Tualatin - 0.1226 0.3974 0.5500 NW Regional ESD 0.1538 - - - - Port of Portland <td></td> <td></td> <td></td> <td></td> <td></td> <td></td>						
Port of Portland - 0.0701 - 0.0701 Portland Community Quelic District - 0.0900 - 0.0900 Tigard/Tualian Audit District 5.9892 - 1.8008 7.7900 Tualatin Soliol District 5.9892 - 1.8008 7.7900 Tualatin Solid & Water District - 0.0854 - 0.0854 Tualatin Solid & Water District - 0.0854 - 0.0455 Tualatin Solid & Water District - 0.0455 - 0.1415 2.1167 Total Tax Rate 6.4258 5.1091 2.4067 13.9416 Assessed Value \$7.836,960 - - - O23.05 Mashington County - 2.8884 0.0674 2.9558 RAILROAD City of Tualatin - 2.2665 0.5914 2.8579 Otrand Community College 0.2828 - 0.1926 0.3970 0.6798 Port of Portland - 0.0900 - 0.0900 -	023.04	Washington County	-	2.8884	0.0674	2.9558
Portland Community College 0.2828 - 0.3970 0.6798 Tigard/Tualatin Aquatic District - 0.0900 - 0.0908 Tugard/Tualatin Actool District 5.9892 - 1.8008 7.7900 Tualatin Soll & Water District - 0.0854 - 0.0854 Tualatin Valley Fire & Rescue - 1.9752 0.1415 2.1167 Tualatin Valley Fire & Rescue - 1.9752 0.1415 2.1167 Total Tax Rate 6.4258 5.1091 2.4067 13.9416 Assessed Value 57,836,960 - - - 023.05 Washington County - 2.8884 0.0674 2.9558 RALROAD City of Tualatin - 2.765 0.5914 0.5900 NW Regional ED 0.1538 - - 0.1538 - - Port of Portland - 0.0701 - 0.0790 - - Tri-Met - - - - -		NW Regional ESD	0.1538	-	-	0.1538
Tigard/Tualatin Aquatic District - 0.0900 - 0.0900 Tigard/Tualatin Sold & Water District 5.9892 - 1.8008 7.7900 Tualatin Sold & Water District - 0.0854 - 0.0854 Tualatin Valley Fire & Rescue - 1.9752 0.1415 2.1167 Tualatin Valley Fire & Rescue - 1.9752 0.1415 2.1167 Tualatin Valley Fire & Rescue - 1.9752 0.1415 2.1167 Total Tax Rate 6.4258 5.1091 2.4067 13.9416 Assessed Value \$7,836,560 - - - 023.05 Washington County - 2.8884 0.0674 2.9558 City of Tualatin - 2.2665 0.5914 2.8579 Cita Water Services - - - - Metro - 0.1926 0.3970 0.5981 Port of Portland - 0.0701 - 0.0701 Port of Portland - 0.0854 -		Port of Portland	-	0.0701	-	0.0701
Tigard/Tualatin School District 5.8892 - 1.8008 7.7900 Tualatin Soli & Water District - 0.0854 - 0.0854 Tualatin Soli & Water District - 1.9752 0.1415 2.1167 Tualatin Valley Fire & Rescue - 1.9752 0.1415 2.1167 Total Tax Rate 6.4258 5.1091 2.4067 13.9416 Assessed Value \$7,836,960 - - - 023.05 Washington County - 2.8884 0.0674 2.9558 NALIROAD Clay of Tualatin - 2.2665 0.5914 2.8579 Clay of Tualatin - 0.1926 0.3974 0.5900 NulkROAD Clay of Tualatin Aquetic District - 0.1926 0.3970 0.6738 Porti of Fortland - 0.0900 - 0.0900 1808 7.7900 Tigard/Tualatin Aquetic District - 0.0900 - 0.0901 1808 7.7900 Tri-Met - -		Portland Community College	0.2828	-	0.3970	0.6798
Tualatin Soil & Water District - 0.0854 - 0.0854 Tualatin Valley Fire & Rescue - 1.9752 0.1415 2.1167 Tualatin Valley Fire & Rescue - 1.9752 0.1415 2.1167 Total Tax Rate 6.4258 5.1091 2.4067 13.9416 Assessed Volue \$7,836,960 - - - 023.05 Washington County - 2.8854 0.0674 2.9558 City of Tualatin - 2.2665 0.5914 2.8579 Cith of Tualatin - 0.1528 - - 0.1538 Port of Portland - 0.0701 - 0.0701 Port of Portland - 0.0701 - 0.0701 Tualatin Solid & Water District 5.9892 - 1.8008 7.7900 Tri-Met - - - - - Tigard/Tualatin Solid & Water District 5.9890 3.2540 15.2728 Assessed Volue \$588,000 -		Tigard/Tualatin Aquatic District	-	0.0900	-	0.0900
Ualatin Valley Fire & Rescue - 1.9752 0.1415 2.1167 Image: Construct Struct St		Tigard/Tualatin School District	5.9892	-	1.8008	7.7900
O23.05 AulROAD Washington County - 2.8884 0.0674 2.9558 Value 57,836,960 -		Tualatin Soil & Water District	-	0.0854	-	0.0854
Assessed Value \$7,836,960 023.05 Washington County - 2.8884 0.0674 2.9558 City of Tualatin - 2.2665 0.5914 2.8579 Clean Water Services - - - - Metro - 0.1926 0.3974 0.5900 NW Regional ESD 0.1538 - - 0.0701 Port of Portland - 0.0701 - 0.0700 Tigard/Tualatin Aquatic District - 0.0900 - 0.0900 Tigard/Tualatin School District 5.9892 - 1.8008 7.7900 Tri-Met - - - - - Tualatin Soli & Water District - 0.0854 - 0.0854 Total Tax Rate 6.4258 5.5930 3.2540 15.2728 Assessed Value \$588,000 - 0.0370 0.674 2.9558 NW Regional ESD 0.1538 - - 0.1538 - - 0.1578 <td></td> <td>Tualatin Valley Fire & Rescue</td> <td>-</td> <td>1.9752</td> <td>0.1415</td> <td>2.1167</td>		Tualatin Valley Fire & Rescue	-	1.9752	0.1415	2.1167
Assessed Value \$7,836,960 023.05 VALROAD Washington County - 2.8884 0.0674 2.9558 City of Tualatin - 2.2665 0.5914 2.8579 Clean Water Services - - - - Metro - 0.1926 0.3974 0.5900 NV Regional ESD 0.1538 - - 0.0701 Port of Portland - 0.0701 - 0.0700 Tigard/Tualatin Aquatic District - 0.0900 - 0.0900 Tigard/Tualatin School District 5.9892 - 1.8008 7.7900 Tri-Met - - - - - Total Tax Rate 6.4258 5.5930 3.2540 15.2728 Assessed Value \$588,000 - 0.0370 0.674 2.9558 Ovaliand Community College 0.2828 - 0.3370 0.6798 Port of Portland - 0.00701 - 0.05701 Port of Portland<						
Assessed Value \$7,836,960 023.05 VAILROAD Washington County - 2.8884 0.0674 2.9558 City of Tualatin - 2.2665 0.5914 2.8579 Clean Water Services - - - - Metro - 0.1926 0.3974 0.5900 NW Regional ESD 0.1538 - - 0.0701 Port of Portland - 0.0900 - 0.0900 Tigard/Tualatin Aquatic District - 0.0900 - - Tri-Met - - - - - Total Tax Rate 6.4258 5.5930 3.2540 15.2728 Assessed Value \$588,000 - 0.0701 - 0.0578 Port of Portland - - - - - - 023.06 Washington County - 2.8884 0.0674 2.9558 NW Regional ESD 0.1538 - - 0.1538 Port						
Assessed Value \$7,836,960 023.05 RAILROAD Washington County - 2.8884 0.0674 2.9558 City of Tualatin - 2.2665 0.5914 2.8579 Clean Water Services - - - - Metro - 0.1926 0.3974 0.5900 NW Regional ESD 0.1538 - - 0.0701 Port of Portland - 0.0701 - 0.0700 Tigard/Tualatin Aquatic District - 0.0900 - 0.0900 Tigard/Tualatin Aquatic District - 0.0854 - - Tualatin Soli & Water District - 0.0854 - 0.0854 Total Tax Rate 6.4258 5.5930 3.2540 15.2728 Assessed Value \$588,000 - 0.0370 0.674 2.9558 NW Regional ESD 0.1538 - - 0.1538 - - 0.1578 Port of Portland - 0.0701 - 0.0370 <td></td> <td></td> <td></td> <td></td> <td></td> <td></td>						
023.05 Washington County - 2.8884 0.0674 2.9558 SAILROAD City of Tualatin - 2.2665 0.5914 2.8579 Clean Water Services - - - - - Metro - 0.1926 0.3974 0.5900 NW Regional ESD 0.1538 - - 0.0701 Port of Portland - 0.0701 - 0.0701 Port of Portland - 0.0900 - 0.0900 Tigard/Tualatin Aquatic District 5.9892 - 1.8008 7.7900 Tri-Met - - - - - Tualatin Soil & Water District - 0.0854 - 0.0854 Assessed Value \$588,000 - 1.52728 - 1.538 O23.06 Washington County - 2.8884 0.0674 2.9558 NW Regional ESD 0.1538 - - 0.1538 Port of Portland - 0.0701 </td <td></td> <td>Total Tax Rate</td> <td>6.4258</td> <td>5.1091</td> <td>2.4067</td> <td>13.9416</td>		Total Tax Rate	6.4258	5.1091	2.4067	13.9416
City of Tualatin - 2.2665 0.5914 2.8579 Clean Water Services - 0.0701 - 0.0700 - 0.0700 - 0.0700 - 0.0700 - 0.0700 - 0.0700 - 0.0700 - 0.0700 - 0.0700 - 0.0700 - 0.0700 - 0.0854 - 0.0854 - 0.0854 - 0.0701 - 1.52728 Assessed Value \$\$588,000 - - 0.0701 - 0.0701 - 0.0701 - 0.0701 - 0.07	I	Assessed Value	\$7,836,960			
XALLROAD City of Tualatin - 2.2665 0.5914 2.8579 Clean Water Services - 0.0701 - 0.0700 - 0.0700 - 0.0700 - 0.0700 - 0.0700 - 0.0700 - 0.0700 - 0.0700 - 0.0700 - 0.0700 - 0.0854 - 0.0854 - 0.0854 - 0.0854 - 0.0701 - 0.2726 NW Regional ESD 0.1538 - - 0.1538 - - 0.1538 - - 0.1538 - - <td></td> <td></td> <td></td> <td></td> <td></td> <td></td>						
City of Tualatin - 2.2665 0.5914 2.8579 Clean Water Services - 0.0701 - 0.0700 - 0.0700 - 0.0700 - 0.0700 - 0.0700 - 0.0700 - 0.0700 - 0.0700 - 0.0700 - 0.0700 - 0.0700 - 0.0854 - 0.0854 - 0.0854 - 0.0701 - 1.52728 Assessed Value \$\$588,000 - - 0.0701 - 0.0701 - 0.0701 - 0.0701 - 0.07	023.05	Washington County	-	2.8884	0.0674	2.9558
Clean Water Services - - - - Metro - 0.1926 0.3974 0.5900 NWR Regional ESD 0.1538 - - 0.1538 Port of Portland - 0.0701 - 0.0701 Portland Community College 0.2828 - 0.3970 0.6798 Tigard/Tualatin Aquatic District - 0.0900 - 0.0900 Tigard/Tualatin School District 5.9892 - 1.8008 7.7900 Tri-Met - 0.0854 - 0.0854 Tualatin School District 5.9892 - 0.0854 - Tualatin School District - 0.0854 - 0.0854 Tualatin School District - 0.0854 - 0.0854 Metro - - - - - Total Tax Rate 6.4258 5.5930 3.2540 15.2728 Assessed Value \$588,000 - 0.0701 - 0.0701			_			2.8579
Metro - 0.1926 0.3974 0.5900 NW Regional ESD 0.1538 - - 0.1538 Port of Portland - 0.0701 - 0.0701 Port of Portland - 0.0701 - 0.0701 Port of Portland Community College 0.2828 - 0.3970 0.6798 Tigard/Tualatin Aquatic District 5.9892 - 1.8008 7.7900 Tri-Met - - 0.0854 - 0.0854 Tualatin Soil & Water District - 0.0854 - 0.0854 Total Tax Rate 6.4258 5.5930 3.2540 15.2728 Assessed Value \$588,000 - 0.1538 - - 023.06 Washington County - 2.8884 0.0674 2.9558 NW Regional ESD 0.1538 - - 0.1538 Port of Portland - 0.0701 - 0.0701 Portand Community College 0.2828 0.03970 0.6798						
NW Regional ESD 0.1538 - - 0.1538 Port of Portland - 0.0701 - 0.0701 Portland Community College 0.2828 - 0.3970 0.6798 Tigard/Tualatin Aquatic District - 0.0900 - 0.0900 Tigard/Tualatin School District 5.9892 - 1.8008 7.7900 Tri-Met - <td< td=""><td></td><td></td><td></td><td></td><td></td><td></td></td<>						
Port of Portland - 0.0701 - 0.0701 Portland Community College 0.2828 - 0.3970 0.6798 Tigard/Tualatin Aquatic District - 0.0900 - 0.0900 Tigard/Tualatin School District 5.9892 - 1.8008 7.7900 Tri-Met - <td></td> <td></td> <td></td> <td>-</td> <td>-</td> <td></td>				-	-	
Portland Community College 0.2828 - 0.3970 0.6798 Tigard/Tualatin Aquatic District 5.9892 - 1.8008 7.7900 Tigard/Tualatin School District 5.9892 - 1.8008 7.7900 Tri-Met - - - - - Tualatin Soil & Water District - 0.0854 - 0.0854 Total Tax Rate 6.4258 5.5930 3.2540 15.2728 Assessed Value \$5588,000 - 0.0674 2.9558 NW Regional ESD 0.1538 - - 0.1538 Port of Portland - 0.00701 - 0.0701 Portland Community College 0.2828 - 0.3970 0.6798 Tigard/Tualatin Aquatic District 5.9892 - 1.8008 7.7900 Tri-Met - - - - - Tualatin Soil & Water District - 0.0854 - 0.0854 Tualatin Soil & Water District - 1.9752				0.0701		
Tigard/Tualatin Aquatic District - 0.0900 - 0.0900 Tigard/Tualatin School District 5.9892 - 1.8008 7.7900 Tri-Met - - - - - Tualatin Soil & Water District - 0.0854 - 0.0854 Total Tax Rate 6.4258 5.5930 3.2540 15.2728 Assessed Value \$588,000 - 0.0574 2.9558 NW Regional ESD 0.1538 - - 0.0701 Port of Portland - 0.0900 - 0.0900 Tigard/Tualatin Aquatic District - 0.0900 - 0.0900 Tigard/Tualatin Aquatic District - 0.0900 - 0.0900 Tigard/Tualatin School District 5.9892 - 1.8008 7.7900 Tualatin Soil & Water District - 0.0854 - 0.0854 Tualatin Soil & Water District - - - - Tualatin Soil & Water District - 1.9752					0 3970	
Tigard/Tualatin School District 5.9892 - 1.8008 7.7900 Tri-Met - 0.0854 - 0.0854 - - 0.0854 - - - 0.0574 2.9558 - 3.2540 15.2728 - 0.01538 - - - 0.1538 - - 0.1538 - - 0.0701 - 0.0701 - 0.0701 - 0.0701 - 0.0701 - 0.0701 - 0.0701 - 0.0701 - 0.0701 - 0.0701					0.3970	
Tri-Met - - - - Tualatin Soil & Water District - 0.0854 - 0.0854 Total Tax Rate 6.4258 5.5930 3.2540 15.2728 Assessed Value \$588,000 \$588,000 \$588,000 \$588,000 \$588,000 023.06 Washington County - 2.8884 0.0674 2.9558 NW Regional ESD 0.1538 - - 0.1538 Port of Portland - 0.0701 - 0.0701 Port of Portland - 0.0900 - 0.0900 Tigard/Tualatin Aquatic District 5.9892 - 1.8008 7.7900 Tri-Met - - - - - Tualatin Soil & Water District 5.9892 - 1.8008 7.7900 Tri-Met - - - - - Ualatin Soil & Water District - 1.9752 0.1415 2.1167 Intalatin Valley Fire & Rescue - - <					- 1 2002	
Tualatin Soil & Water District - 0.0854 - 0.0854 Image: Total Tax Rate 6.4258 5.5930 3.2540 15.2728 Assessed Value \$588,000 3.2540 15.2728 023.06 Washington County - 2.8884 0.0674 2.9558 NW Regional ESD 0.1538 - - 0.1538 Port of Portland - 0.0701 - 0.0701 Port and Community College 0.2828 - 0.3970 0.6798 Tigard/Tualatin Aquatic District 5.9892 - 1.8008 7.7900 Tri-Met - - - - - Tualatin Soil & Water District 5.9892 - 1.8008 7.7900 Tri-Met - - - - - - Tualatin Soil & Water District - 1.9752 0.1415 2.1167 Image:						
Image: Description of the section o			-		-	
Assessed Value \$588,000 023.06 Washington County - 2.8884 0.0674 2.9558 NW Regional ESD 0.1538 - - 0.1538 Port of Portland - 0.0701 - 0.0701 Portland Community College 0.2828 - 0.3970 0.6798 Tigard/Tualatin Aquatic District - 0.0900 - 0.0900 Tigard/Tualatin School District 5.9892 - 1.8008 7.7900 Tri-Met - - - - - Tualatin Soil & Water District - 0.0854 - 0.0854 Ualatin Valley Fire & Rescue - 1.9752 0.1415 2.1167 Image: Second Sec			-	0.0654	-	0.0854
Assessed Value \$588,000 023.06 Washington County - 2.8884 0.0674 2.9558 NW Regional ESD 0.1538 - - 0.1538 Port of Portland - 0.0701 - 0.0701 Portland Community College 0.2828 - 0.3970 0.6798 Tigard/Tualatin Aquatic District - 0.0900 - 0.0900 Tigard/Tualatin School District 5.9892 - 1.8008 7.7900 Tri-Met - - - - - Tualatin Soil & Water District - 0.0854 - 0.0854 Tualatin Valley Fire & Rescue - 1.9752 0.1415 2.1167 Image: Comparison of the secue - - - - Image: Comparison of the secue - - - -		Total Tax Rate	6 4258	5 5930	3 2540	15 2728
O23.06 Washington County - 2.8884 0.0674 2.9558 NW Regional ESD 0.1538 - - 0.1538 Port of Portland - 0.0701 - 0.0701 Portland Community College 0.2828 - 0.3970 0.6798 Tigard/Tualatin Aquatic District - 0.0900 - 0.0900 Tigard/Tualatin School District 5.9892 - 1.8008 7.7900 Tri-Met - - - - - Tualatin Soil & Water District - 0.0854 - 0.0854 Tualatin Valley Fire & Rescue - 1.9752 0.1415 2.1167				3.3330	5.2540	13.2720
NW Regional ESD 0.1538 - - 0.1538 Port of Portland - 0.0701 - 0.0701 Portland Community College 0.2828 - 0.3970 0.6798 Tigard/Tualatin Aquatic District - 0.0900 - 0.0900 Tigard/Tualatin School District 5.9892 - 1.8008 7.7900 Tri-Met - - - - - Tualatin Soil & Water District - 0.0854 - 0.0854 Tualatin Valley Fire & Rescue - 1.9752 0.1415 2.1167 Image: Second Sec			<i>\$300,000</i>			
NW Regional ESD 0.1538 - - 0.1538 Port of Portland - 0.0701 - 0.0701 Portland Community College 0.2828 - 0.3970 0.6798 Tigard/Tualatin Aquatic District - 0.0900 - 0.0900 Tigard/Tualatin School District 5.9892 - 1.8008 7.7900 Tri-Met - - - - - Tualatin Soil & Water District - 0.0854 - 0.0854 Tualatin Valley Fire & Rescue - 1.9752 0.1415 2.1167 Image: Second Sec						
Port of Portland - 0.0701 - 0.0701 Port of Portland Community College 0.2828 - 0.3970 0.6798 Tigard/Tualatin Aquatic District - 0.0900 - 0.0900 Tigard/Tualatin School District 5.9892 - 1.8008 7.7900 Tri-Met - - - - - Tualatin Soil & Water District - 0.0854 - 0.0854 Tualatin Valley Fire & Rescue - 1.9752 0.1415 2.1167	023.06			2.8884	0.0674	2.9558
Portland Community College 0.2828 - 0.3970 0.6798 Tigard/Tualatin Aquatic District - 0.0900 - 0.0900 Tigard/Tualatin School District 5.9892 - 1.8008 7.7900 Tri-Met - - - - - Tualatin Soil & Water District 0.0854 - 0.0854 - 0.0854 Tualatin Valley Fire & Rescue - 1.9752 0.1415 2.1167 Image: Solid Community College - - - - Image: Solid Community College - - - -			0.1538	-	-	0.1538
Tigard/Tualatin Aquatic District-0.0900-0.0900Tigard/Tualatin School District5.9892-1.80087.7900Tri-MetTualatin Soil & Water District-0.0854-0.0854Tualatin Valley Fire & Rescue-1.97520.14152.1167Image: School DistrictSchool DistrictSchool District0.0854-0.0854School District1.97520.14152.1167Image: School DistrictSchool DistrictSchool DistrictSchool District DistrictSchool District DistrictSchool District Dist			-	0.0701	-	0.0701
Tigard/Tualatin School District 5.9892 - 1.8008 7.7900 Tri-Met -			0.2828	-	0.3970	0.6798
Tri-Met - - - Tualatin Soil & Water District - 0.0854 - 0.0854 Tualatin Valley Fire & Rescue - 1.9752 0.1415 2.1167 Image: Stress of the s				0.0900		0.0900
Tualatin Soil & Water District-0.0854-0.0854Tualatin Valley Fire & Rescue-1.97520.14152.1167Image: Comparison of the transmission of transmission		Tigard/Tualatin School District	5.9892	-	1.8008	7.7900
Tualatin Valley Fire & Rescue - 1.9752 0.1415 2.1167 Image: Strain Valley Fire & Rescue Image: Strain Vall		Tri-Met	-	-	-	-
Image: second		Tualatin Soil & Water District	-	0.0854	-	0.0854
Total Tay Pata 6 4350 5 4001 3 4007 43 0440		Tualatin Valley Fire & Rescue	-	1.9752	0.1415	2.1167
Total Tax Pate 6 4359 5 4001 3 4007 43 0440						
12 U/16 5 U/16 7 U/16 7 U/16		Total Tax Rate	6.4258	5.1091	2.4067	13.9416

ax Code	District	School	Government	Unlimited	Total
023.08	Washington County	-	2.8517	0.0674	2.9191
	City of Tigard	-	2.7620	0.3306	3.0926
	NW Regional ESD	0.1514	-	-	0.1514
	Port of Portland	-	0.0690	-	0.0690
	Portland Community College	0.2783	-	0.3970	0.6753
	Tigard/Tualatin Aquatic District	-	0.0883	-	0.0883
	Tigard/Tualatin School District	5.8908	-	1.8008	7.6916
	Tri-Met	-	-	-	-
	Tualatin Soil & Water District	-	0.0841	-	0.0841
	Tualatin Valley Fire & Rescue	-	1.9503	0.1415	2.0918
	Urban Renewal - Tigard	-	0.2121	-	0.2121
	Total Tax Rate Assessed Value	6.3205 \$12,024,860	8.0175	2.7373	17.0753
000 44	Westington County		2 000 4	0.0674	2.0550
023.11	Washington County	-	2.8884	0.0674	2.9558
	Clean Water Services	-	-	-	-
	Enhanced Sheriff Patrol	-	1.3165	-	1.3165
	Metro	-	0.1926	0.3974	0.5900
	NW Regional ESD	0.1538	-	-	0.1538
	Port of Portland	-	0.0701	-	0.0701
	Portland Community College	0.2828	-	0.3970	0.6798
	Tigard/Tualatin Aquatic District	-	0.0900	-	0.0900
	Tigard/Tualatin School District	5.9892	-	1.8008	7.7900
	Tri-Met	-	-	-	-
	Tualatin Hills Park & Recreation	-	1.3073	0.2863	1.5936
	Tualatin Soil & Water District	-	0.0854	-	0.0854
	Tualatin Valley Fire & Rescue	-	1.9752	0.1415	2.1167
	Tualatin Valley Water District	-	-	-	-
	Urban Road Maintenance	-	0.2456	-	0.2456
	Total Tax Rate	6.4258	8.1711	3.0904	17.6873
	Assessed Value	\$3,986,247			
023.12	Washington County	-	2.8517	0.0674	2.9191
	City of Tigard	-	2.7620	0.3306	3.0926
	Metro	-	0.1911	0.3974	0.5885
	NW Regional ESD	0.1514	-	-	0.1514
	Port of Portland	-	0.0690	-	0.0690
	Portland Community College	0.2783	-	0.3970	0.6753
	Tigard/Tualatin Aquatic District	-	0.0883	-	0.0883
	Tigard/Tualatin School District	5.8908	-	1.8008	7.6916
	Tualatin Soil & Water District	-	0.0841	-	0.0841
	Tualatin Valley Fire & Rescue	-	1.9503	0.1415	2.0918
	Urban Renewal - Tigard		0.2136	-	0.2136
	Total Tax Rate	6.3205	8.2101	3.1347	17.6653

x Code	District	School	Government	Unlimited	Total
023.13					
	Washington County	-	2.8517	0.0674	2.9191
	City of Tigard	-	2.7620	0.3306	3.0926
	Clean Water Services	-	-	-	-
	Metro	-	0.1911	0.3974	0.5885
	NW Regional ESD	0.1514	-	-	0.1514
	Port of Portland	-	0.0690	-	0.0690
	Portland Community College	0.2783	-	0.3970	0.6753
	Tigard/Tualatin Aquatic District	-	0.0883	-	0.0883
	Tigard/Tualatin School District	5.8908	-	1.8008	7.6916
	Tualatin Soil & Water District	-	0.0841	-	0.0841
	Tualatin Valley Fire & Rescue	-	1.9503	0.1415	2.0918
	Urban Renewal - Tigard	-	0.2136	-	0.2136
	Total Tax Rate	6.3205	8.2101	3.1347	17.6653
	Assessed Value	\$38,986,960			
23.14	Washington County	-	2.8884	0.0674	2.9558
	Metro	-	0.1926	0.3974	0.5900
	NW Regional ESD	0.1538	-	-	0.1538
	Port of Portland	-	0.0701	-	0.0701
	Portland Community College	0.2828	-	0.3970	0.6798
	Tigard/Tualatin Aquatic District	-	0.0900	-	0.0900
	Tigard/Tualatin School District	5.9892	-	1.8008	7.7900
	Tri-Met	5.5652	-	-	-
	Tualatin Soil & Water District		0.0854	-	0.0854
	Tualatin Valley Fire & Rescue		1.9752	0.1415	2.1167
			1.5752	0.1415	2.1107
	Total Tax Rate	6.4258	5.3017	2.8041	14.5316
	Assessed Value	\$42,221,660			
23.16	Washington County	-	2.8884	0.0674	2.9558
	Metro	-	0.1926	0.3974	0.5900
	NW Regional ESD	0.1538	-	-	0.1538
	Port of Portland	-	0.0701	-	0.0701
	Portland Community College	0.2828	-	0.3970	0.6798
	Tigard/Tualatin Aquatic District	-	0.0900	-	0.0900
	Tigard/Tualatin School District	5.9892	-	1.8008	7.7900
	Tri-Met	-	-	-	-
	Tualatin Soil & Water District	-	0.0854	-	0.0854
	Tualatin Valley Fire & Rescue	-	1.9752	0.1415	2.1167
	Tetel Teu Dec		- 204	2.0044	
	Total Tax Rate	6.4258	5.3017	2.8041	14.5316

Clean Water Services - - - - Metro 0.1926 0.3974 0.5900 NW Regional ESD 0.1538 - 0.0701 Port of Portland - 0.0701 - 0.0701 Port of Portland - 0.0701 - 0.0701 Port of Portland - 0.0701 - 0.0701 Port of Portland Community College 0.2828 - 0.3970 0.6798 Tigard/Tualatin School District 5.9892 - 1.8008 7.7900 Tri-Met - - - - - Tualatin School District - 0.0854 - 0.0854 Tualatin Valley Fire & Rescue - 1.9752 0.1415 2.1167 Tualatin Valley Fire & Rescue - 1.9752 0.1415 2.1167 Metro - 2.8517 0.0674 2.9191 1.45316 Assessed Value 515,526,070 - - - D23.18	ax Code	District	School	Government	Unlimited	Total
Clean Water Services - - - - - Metro - 0.1926 0.3974 0.5300 NW Regional ESD 0.1538 - - 0.0701 Port of Portland - 0.0701 - 0.0701 Port of Portland - 0.0900 - 0.0701 Port of Portland Community College 0.2828 - 0.3970 0.6798 Tigard/Tualatin Aquatic District - 0.0900 - 0.0900 - Tualatin Soil & Water District - 0.0854 - 0.0854 - 0.0854 Tualatin Soil & Water District - 1.9752 0.1415 2.1167 - Tualatin Soil & Water District - 1.9752 0.1415 2.1167 - Tualatin Soil & Water District - 0.0654 - - - - - - - - - - - - - - - - - - - </td <td>023.17</td> <td>Washington County</td> <td>-</td> <td>2.8884</td> <td>0.0674</td> <td>2.9558</td>	023.17	Washington County	-	2.8884	0.0674	2.9558
Metro - 0.1926 0.3974 0.5900 NW Regional ESD 0.1538 - - 0.1538 Port of Portland - 0.0701 - 0.0701 Portland Community College 0.2828 - 0.3970 0.6798 Tigard/Tualatin Aquatic District - 0.0900 - 0.0900 Tri-Met - - - - - Tualatin Soll & Water District - 0.0854 - 0.0854 Tualatin Soll & Water District - 0.0854 - 0.0854 Tualatin Soll & Water District - 1.9752 0.1415 2.1167 Tualatin Soll & Water District - 1.9752 0.01415 2.3191 Zasta - - - - - Metro - 2.8517 0.0674 2.9191 Clean Water Services - - - - Metro - 0.5114 - - - <			-			
NW Regional ESD 0.1538 - - 0.1538 Port of Portland - 0.0701 - 0.0701 Port of Portland - 0.0701 - 0.0701 Port of Portland - 0.0900 - 0.0900 Tigard/Tualatin Aquatic District - - - - Tualatin Soli & Water District - 0.0854 - 0.0854 Tualatin Soli & Water District - 0.0854 - 0.0854 Tualatin Soli & Water District - 0.0415 2.1167 Tualatin Soli & Water District - 0.0415 2.1167 Tualatin Soli & Water District - 0.0415 2.1167 Tualatin Services - - - - Metro - - - - - W Regional ESD 0.1514 - - 0.0693 - 0.0693 Port of Portland - 0.0415 2.0970 0.6733 - - - <td></td> <td></td> <td>-</td> <td>0.1926</td> <td>0.3974</td> <td>0.5900</td>			-	0.1926	0.3974	0.5900
Pert of Portiand - 0.0701 - 0.0791 Portiand Community College 0.2828 - 0.3970 0.6798 Tigard/Tualita in quite District 5.9892 - 1.8008 7.7900 Tri-Met - - - - - Tualiatin Soil & Water District - 0.0854 - 0.0654 Tualiatin Soil & Water District - 0.0854 - 0.0654 Tualiatin Soil & Water District 5.4258 5.3017 2.8041 14.5316 Assessed Value \$15,526,070 - - - - 023.18 Washington County - 2.8517 0.0674 2.9191 Clean Water Services - - - - - Metro - 0.0590 - 0.0590 Port of Portland - 0.0883 - 0.0690 Port of Portland - 0.883 - 0.0691 Tigard/Tualatin Agaitit District 5.8908 1.			0.1538			
Portland Community College 0.2828 - 0.3970 0.6798 Tigard/Tualatin Aquatic District - 0.0900 - 0.0900 Tri-Met - - - 0.0854 - Tualatin Soli & Water District - 0.0854 - 0.0854 Tualatin Valley Fire & Rescue - 1.9752 0.1415 2.1167 Tualatin Valley Fire & Rescue - 1.9752 0.1415 2.167 Tualatin Valley Fire & Rescue - 1.9752 0.1415 2.1167 Total Tax Rate 6.4258 5.3017 2.8041 14.5336 Assessed Value \$115,526,070 - - - O23.18 Washington County - 2.8517 0.0674 2.9191 Clean Water Services - - - - - Metro - - - - - - NY Regional ESD 0.1514 - - - 0.0893 - 0.0893 <				0.0701	_	
Tigard/Tualatin Aquatic District - 0.0900 - 0.0900 Tigard/Tualatin School District 5.9892 - 1.8008 7.7300 Ti-Met - - - - - Tualatin Soll & Water District - 0.0854 - 0.0854 Tualatin Soll & Water District - 0.0854 - 0.0854 Tualatin Soll & Water District - 1.9752 0.1415 2.1167 Total Tax Rate 6.4258 5.3017 2.8041 14.5316 Assessed Value S15,526,070 - - - O23.18 Washington County - 2.8517 0.0674 2.9191 Clean Water Services - - - - - Port of Portland Community College 0.2783 - 0.3970 0.6753 Tigard/Tualatin Aquatic District - 0.0883 - 0.6069 Portland Community College 0.2783 - 0.0415 2.0918 Tigard/Tualatin Aquatic Distri			0.2828		0 3970	
Tigard/Tualatin School District 5.9892 - 1.8008 7.7900 Tri-Met - - - - - - - Tualatin Soil & Water District - 0.0854 - 0.0854 - 0.0854 Tualatin Soil & Water District - 1.9752 0.1415 2.1167 Total Tax Rate 6.4258 5.3017 2.8041 14.5316 Assessed Value \$15,526,070 - - - O23.18 Washington County - 2.8517 0.0674 2.9191 Clean Water Services - - - - - - Metro - 0.1514 - - 0.1514 - - 0.0690 Port of Portland - 0.0590 - 0.0690 - 0.0683 - 0.0883 - 0.0883 - 0.0841 - 0.0841 - - - - - - - - -		· · ·				
Tri-Met - - - - Tualatin Soli & Water District - 0.0854 - 0.0854 Tualatin Soli & Water District - 1.9752 0.1415 2.1167 Tualatin Soli & Water District 6.4258 5.3017 2.8041 14.5316 Assessed Value \$15,526,070 - - - 023.18 Washington County - 2.8517 0.0674 2.9191 Clean Water Services - - - - - - Metro - - - - - - - Metro (community College 0.2783 - 0.3970 0.6690 - 0.6690 Portand Community College 0.2783 - 0.3970 0.6753 - 0.0883 - 0.0683 Tigard/Tualatin Aquatic District 5.8908 - 1.8008 7.6916 - - - - - - - - - - -				-		
Tualatin Soil & Water District - 0.0854 - 0.0854 Tualatin Valley Fire & Rescue - 1.9752 0.1415 2.1167 Total Tax Rate 6.4258 5.3017 2.8041 14.5316 Assessed Value \$15,526,070 - - - O23.18 Washington County - 2.8517 0.0674 2.9191 Clean Water Services - - - - - - Metro - - 0.0574 2.9191 - 0.0690 - 1.608 Port of Portland - 0.1514 - - 0.0690 - 0.0690 - 0.0690 - 0.0693 - 0.0683 - 0.0883 - 0.0883 - 0.0883 - 0.0883 - 0.0883 - 0.0883 - - - - - - - - - - - - - - - - -<			-			
Tuelatin Valley Fire & Rescue - 1.9752 0.1415 2.1167 Total Tax Rate 6.4258 5.3017 2.8041 14.5316 Assessed Value \$15,526,070 2.8517 0.0674 2.9191 Clean Water Services - - - - Metro - - 0.0574 2.9191 Clean Water Services - - 0.0674 2.9191 Clean Water Services - - 0.0500 - NW Regional ESD 0.1514 - - 0.0590 Port of Portiand - 0.0690 - 0.0690 Port of Portiand - 0.0883 - 0.0883 Tigard/Tualatin Aquatic District 5.8908 - 1.8008 7.6916 Tualatin Soil & Water District - 0.0841 - - Tualatin Valley Fire & Rescue - 1.9503 0.1415 2.0918 Tri-Met - - - - - Tual					_	
Image: Control of the system of the					0 1415	
Assessed Value \$15,526,070 023.18 Washington County - 2.8517 0.0674 2.9191 Clean Water Services - - - - - Metro - - - - - - NW Regional ESD 0.1514 - - 0.0690 - 0.0590 Port of Portland - 0.0690 - 0.0590 0.6753 Tigard/Tualatin Aquatic District - 0.0883 - 0.0883 - 0.0883 - 0.0883 - 0.0881 - 0.0881 - 0.0881 - 0.0841 - 0.0841 - 0.0841 - 0.0841 - 0.0841 - 0.0841 - 0.0841 - 0.0841 - 0.0841 - 0.0841 - 0.0841 - 0.0841 - 0.0841 - 0.0841 - 0.0841 - 0.0841 - - - - - -				1.5752	0.1415	2.1107
Assessed Value \$15,526,070 023.18 Washington County - 2.8517 0.0674 2.9191 Clean Water Services - - - - - Netro - - - - - - NW Regional ESD 0.1514 - - 0.0690 - 0.0590 Port of Portland - 0.0690 - 0.0590 0.6753 Tigard/Tualatin Aquatic District - 0.0883 - 0.0883 - 0.0883 - 0.0883 - 0.0881 - 0.0881 - 0.0881 - 0.0841 - 0.0841 - 0.0841 - 0.0841 - 0.0841 - 0.0841 - 0.0841 - 0.0841 - 0.0841 - 0.0841 - 0.0841 - 0.0841 - 0.0841 - 0.0841 - 0.0841 - 0.0841 - 0.0841 - 0.0574 2.9558		Total Tax Rate	6 4258	5 3017	2 8041	14 5316
O23.18 Washington County - 2.8517 0.0674 2.9191 Clean Water Services - 0.0590 Port of Portland - 0.01514 - 0.0690 Port of Portland Rupatic District - 0.0883 - 0.0883 - 0.0683 -				5.3017	2.0041	14.3310
Clean Water Services - - - - Metro - - - - - NW Regional ESD 0.1514 - - 0.0690 Port of Portland - 0.0690 - 0.0690 Port of Portland - 0.0890 - 0.0690 Portland Community College 0.2783 - 0.3970 0.6753 Tigard/Tualatin Aquatic District - 0.0883 - 0.0883 Tigard/Tualatin School District 5.8908 - 1.8008 7.6916 Tri-Met - - - - - Tualatin Soli & Water District - 0.0841 - 0.0641 Tualatin Valley Fire & Rescue - 1.9503 0.1415 2.0918 Total Tax Rate 6.3205 5.0434 2.4067 13.7706 Assessed Value - - - - Ottal Tax Rate 6.3205 5.0434 2.4067 2.9558 <t< th=""><th></th><th></th><th></th><th>2.0547</th><th>0.0574</th><th>2.0101</th></t<>				2.0547	0.0574	2.0101
Metro - - - - NW Regional ESD 0.1514 - - 0.1514 Port of Portland - 0.0690 - 0.0690 Portland Community College 0.2783 - 0.3970 0.6753 Tigard/Tualatin Aquatic District - 0.0883 - 0.0883 Tigard/Tualatin School District 5.8908 - 1.8008 7.6916 Tri-Met - - - - - Tualatin Soli & Water District - 0.08841 - 0.0841 Tualatin Valley Fire & Rescue - 1.9503 0.1415 2.0918 Assessed Value - - - - - O23.19 Washington County - 2.8884 0.0674 2.9558 City of Tualatin - 2.2665 0.5914 2.8579 Metro - 0.1926 0.3974 0.5900 NW Regional ESD 0.1538 - - 0.0701	023.18		-			
NW Regional ESD 0.1514 - - 0.1514 Port of Portland - 0.0690 - 0.0690 Portland Community College 0.2783 - 0.3970 0.6753 Tigard/Tualatin Aquatic District - 0.0883 - 0.0883 Tigard/Tualatin School District 5.8908 - 1.8008 7.6916 Tri-Met - - - - - Tualatin Soil & Water District - 0.0841 - 0.0841 Tualatin Valley Fire & Rescue - 1.9503 0.1415 2.0918 Total Tax Rate 6.3205 5.0434 2.4067 13.7706 Assessed Value - - - - O23.19 Washington County - 2.8884 0.0674 2.9558 City of Tualatin - 0.1526 0.5914 2.8579 Metro - 0.0701 - 0.1538 Port of Portland - 0.07001 - 0.1538			-	-	-	-
Port of Portland - 0.0690 - 0.0690 Portland Community College 0.2783 - 0.3970 0.6753 Tigard/Tualatin Aquatic District - 0.0883 - 0.0883 Tigard/Tualatin School District 5.8908 - 1.8008 7.6916 Tri-Met - - - - - Tualatin Soil & Water District - 0.0841 - 0.0841 Tualatin Soil & Water District - 0.0841 - 0.0841 Tualatin Valley Fire & Rescue - 1.9503 0.1415 2.0918 Total Tax Rate 6.3205 5.0434 2.4067 13.7706 Assessed Value - - - - O23.19 Washington County - 2.8884 0.0674 2.9558 City of Tualatin - 0.1526 0.5914 2.8579 Metro - 0.0701 - 0.1538 Port of Portland - 0.0701 0.0701			-	-	-	-
Portland Community College 0.2783 - 0.3970 0.6753 Tigard/Tualatin Aquatic District - 0.0883 - 0.0883 Tigard/Tualatin School District 5.8908 - 1.8008 7.6916 Tri-Met - - - - - Tualatin Soil & Water District - 0.0841 - 0.0841 Tualatin Soil & Water District - 1.9503 0.1415 2.0918 Tualatin Valley Fire & Rescue - 1.9503 0.1415 2.0918 Total Tax Rate 6.3205 5.0434 2.4067 13.7706 Assessed Value - - - - 023.19 Washington County - 2.8884 0.0674 2.9558 City of Tualatin - 2.2665 0.5914 2.8579 Metro - 0.1926 0.3974 0.5900 NW Regional ESD 0.1538 - - 0.1538 Port of Portland - 0.0701 -					-	
Tigard/Tualatin Aquatic District - 0.0883 - 0.0883 Tigard/Tualatin School District 5.8908 - 1.8008 7.6916 Tri-Met - - - - - Tualatin Soil & Water District - 0.0841 - 0.0841 Tualatin Soil & Water District - 0.0841 - 0.0841 Tualatin Valley Fire & Rescue - 1.9503 0.1415 2.0918 Total Tax Rate 6.3205 5.0434 2.4067 13.7706 Assessed Value - - - - 023.19 Washington County - 2.8884 0.0674 2.9558 Otity of Tualatin - 2.2665 0.5914 2.8579 Metro - 0.1538 - - 0.1538 Port of Portland - 0.0701 - 0.0701 Port of Portland - 0.03970 0.6798 Tigard/Tualatin Sql & Water District - - -			-	0.0690	-	0.0690
Tigard/Tualatin School District 5.8908 - 1.8008 7.6916 Tri-Met - - - - - Tualatin Soll & Water District - 0.0841 - 0.0841 Tualatin Valley Fire & Rescue - 1.9503 0.1415 2.0918 Total Tax Rate 6.3205 5.0434 2.4067 13.7706 Assessed Value - - - - 023.19 Washington County - 2.8884 0.0674 2.9558 City of Tualatin - 2.2665 0.5914 2.8579 Metro - 0.1926 0.3974 0.5900 NW Regional ESD 0.1538 - - 0.1538 Port of Portland - 0.0701 - 0.0701 Port of Portland - 0.0900 - 0.0900 Tigard/Tualatin Aquatic District - 0.0900 - - Tigard/Tualatin Soll & Water District - - - -			0.2783	-	0.3970	0.6753
Tri-Met - - - Tualatin Soil & Water District - 0.0841 - 0.0841 Tualatin Valley Fire & Rescue - 1.9503 0.1415 2.0918 Total Tax Rate 6.3205 5.0434 2.4067 13.7706 Assessed Value - - - - 023.19 Washington County - 2.8884 0.0674 2.9558 City of Tualatin - 2.2665 0.5914 2.8579 Metro - 0.1926 0.3974 0.5900 NW Regional ESD 0.1538 - - 0.1538 Port of Portland - 0.00701 - 0.0701 Port of Portland - 0.00701 - 0.0700 Tigard/Tualatin Aquatic District 5.9892 - 1.8008 7.7900 Tri-Met - - - - - Tualatin Soil & Water District - 0.0854 - 0.0854 Tualatin Valley Fire			-	0.0883	-	0.0883
Under Tualatin Soil & Water District - 0.0841 - 0.0841 Tualatin Soil & Water District - 1.9503 0.1415 2.0918 Tualatin Valley Fire & Rescue - 1.9503 0.1415 2.0918 Total Tax Rate 6.3205 5.0434 2.4067 13.7706 Assessed Value - - - - 023.19 Washington County - 2.8884 0.0674 2.9558 City of Tualatin - 2.2665 0.5914 2.8579 Metro - 0.1926 0.3974 0.5900 NW Regional ESD 0.1538 - - 0.1538 Port of Portland - 0.0701 - 0.0701 Portland Community College 0.2828 - 0.3970 0.6798 Tigard/Tualatin Aquatic District 5.9892 - 1.8008 7.7900 Tri-Met - - - - - Tualatin Soil & Water District - 0.0854 -		Tigard/Tualatin School District	5.8908	-	1.8008	7.6916
Tualatin Valley Fire & Rescue - 1.9503 0.1415 2.0918 Image: Total Tax Rate 6.3205 5.0434 2.4067 13.7706 Assessed Value - - - - - 023.19 Washington County - 2.8884 0.0674 2.9558 City of Tualatin - 2.2665 0.5914 2.8579 Metro - 0.1926 0.3974 0.5900 NW Regional ESD 0.1538 - - 0.1538 Port of Portland - 0.0701 - 0.0701 Port of Portland - 0.0900 - 0.0900 Tigard/Tualatin Aquatic District 5.9892 - 1.8008 7.7900 Tri-Met - - - - - - Tualatin Soil & Water District - 0.0854 - 0.0854 - Tualatin Valley Fire & Rescue - 1.9752 0.1415 2.1167		Tri-Met	-	-	-	-
Total Tax Rate 6.3205 5.0434 2.4067 13.7706 Assessed Value - - - - 023.19 Washington County - 2.8884 0.0674 2.9558 City of Tualatin - 2.2665 0.5914 2.8579 Metro - 0.1926 0.3974 0.5900 NW Regional ESD 0.1538 - - 0.1538 Port of Portland - 0.0701 - 0.0701 Port and Community College 0.2828 - 0.3970 0.6798 Tigard/Tualatin Aquatic District 5.9892 - 1.8008 7.7900 Tri-Met - - - - Tualatin Soil & Water District - 0.0854 - 0.0854 Tualatin Valley Fire & Rescue - 1.9752 0.1415 2.1167		Tualatin Soil & Water District	-	0.0841	-	0.0841
Assessed Value - 023.19 Washington County - 2.8884 0.0674 2.9558 City of Tualatin - 2.2665 0.5914 2.8579 Metro - 0.1926 0.3974 0.5900 NW Regional ESD 0.1538 - - 0.1538 Port of Portland - 0.0701 - 0.0701 Port of Portland - 0.0900 - 0.0900 Tigard/Tualatin Aquatic District - 0.0900 - 0.0900 Tigard/Tualatin School District 5.9892 - 1.8008 7.7900 Tri-Met - - - - - Tualatin Soil & Water District - 0.0854 - 0.0854 Tualatin Valley Fire & Rescue - 1.9752 0.1415 2.1167		Tualatin Valley Fire & Rescue	-	1.9503	0.1415	2.0918
Assessed Value - 023.19 Washington County - 2.8884 0.0674 2.9558 City of Tualatin - 2.2665 0.5914 2.8579 Metro - 0.1926 0.3974 0.5900 NW Regional ESD 0.1538 - - 0.1538 Port of Portland - 0.0701 - 0.0701 Port of Portland - 0.0900 - 0.0900 Tigard/Tualatin Aquatic District - 0.0900 - 0.0900 Tigard/Tualatin School District 5.9892 - 1.8008 7.7900 Tri-Met - - - - - Tualatin Soil & Water District - 0.0854 - 0.0854 Tualatin Valley Fire & Rescue - 1.9752 0.1415 2.1167						
O23.19 Washington County - 2.8884 0.0674 2.9558 City of Tualatin - 2.2665 0.5914 2.8579 Metro - 0.1926 0.3974 0.5900 NW Regional ESD 0.1538 - - 0.1538 Port of Portland - 0.0701 - 0.0701 Portland Community College 0.2828 - 0.3970 0.6798 Tigard/Tualatin Aquatic District - 0.0900 - 0.0900 Tigard/Tualatin School District 5.9892 - 1.8008 7.7900 Tri-Met - - - - - Tualatin Soil & Water District - 0.0854 - 0.0854 Tualatin Valley Fire & Rescue - 1.9752 0.1415 2.1167			6.3205	5.0434	2.4067	13.7706
City of Tualatin - 2.2665 0.5914 2.8579 Metro - 0.1926 0.3974 0.5900 NW Regional ESD 0.1538 - - 0.1538 Port of Portland - 0.0701 - 0.0701 Port of Portland Community College 0.2828 - 0.3970 0.6798 Tigard/Tualatin Aquatic District - 0.0900 - 0.0900 Tigard/Tualatin School District 5.9892 - 1.8008 7.7900 Tri-Met - 0.0854 - 0.0854 - Tualatin Soil & Water District - 1.9752 0.1415 2.1167	072 19			2 8884	0.0674	2 0558
Metro - 0.1926 0.3974 0.5900 NW Regional ESD 0.1538 - - 0.1538 Port of Portland - 0.0701 - 0.0701 Portland Community College 0.2828 - 0.3970 0.6798 Tigard/Tualatin Aquatic District - 0.0900 - 0.0900 Tigard/Tualatin School District 5.9892 - 1.8008 7.7900 Tri-Met - - - - - Tualatin Soil & Water District - 0.0854 - 0.0854 Tualatin Valley Fire & Rescue - 1.9752 0.1415 2.1167	525.15					
NW Regional ESD 0.1538 - - 0.1538 Port of Portland - 0.0701 - 0.0701 Port of Portland 0.2828 - 0.3970 0.6798 Tigard/Tualatin Aquatic District - 0.0900 - 0.0900 Tigard/Tualatin School District 5.9892 - 1.8008 7.7900 Tri-Met - - - - - Tualatin Soil & Water District - 0.0854 - 0.0854 Tualatin Valley Fire & Rescue - 1.9752 0.1415 2.1167						
Port of Portland - 0.0701 - 0.0701 Portland Community College 0.2828 - 0.3970 0.6798 Tigard/Tualatin Aquatic District - 0.0900 - 0.0900 Tigard/Tualatin School District 5.9892 - 1.8008 7.7900 Tri-Met - - - - - Tualatin Soil & Water District - 0.0854 - 0.0854 Tualatin Valley Fire & Rescue - 1.9752 0.1415 2.1167						
Portland Community College 0.2828 - 0.3970 0.6798 Tigard/Tualatin Aquatic District - 0.0900 - 0.0900 Tigard/Tualatin School District 5.9892 - 1.8008 7.7900 Tri-Met - - - - - Tualatin Soil & Water District - 0.0854 - 0.0854 Tualatin Valley Fire & Rescue - 1.9752 0.1415 2.1167						
Tigard/Tualatin Aquatic District - 0.0900 - 0.0900 Tigard/Tualatin School District 5.9892 - 1.8008 7.7900 Tri-Met - - - - Tualatin Soil & Water District - 0.0854 - 0.0854 Tualatin Valley Fire & Rescue - 1.9752 0.1415 2.1167						
Tigard/Tualatin School District 5.9892 - 1.8008 7.7900 Tri-Met -						
Tri-MetTualatin Soil & Water District-0.0854-0.0854Tualatin Valley Fire & Rescue-1.97520.14152.1167Image: Strict Constraint						
Tualatin Soil & Water District-0.0854-0.0854Tualatin Valley Fire & Rescue-1.97520.14152.1167Image: Comparison of the transmission of trans						
Tualatin Valley Fire & Rescue - 1.9752 0.1415 2.1167 Image: Constraint of the second			_			
			-			
Total Tax Rate 6.4258 7.5682 3.3955 17.3895			_	1.3/32	0.1410	2.1107
		Total Tax Rate	6 4258	7 5682	3 3955	17 2205

ax Code	District	School	Government	Unlimited	Total
023.23	Washington County	-	2.8884	0.0674	2.9558
	Clean Water Services	-	-	-	-
	Enhanced Sheriff Patrol	-	1.3165	-	1.3165
	Metro	_	0.1926	0.3974	0.5900
	NW Regional ESD	0.1538	_	-	0.1538
	Port of Portland	-	0.0701	-	0.0701
	Portland Community College	0.2828	_	0.3970	0.6798
	Tigard/Tualatin Aquatic District	_	0.0900	_	0.0900
	Tigard/Tualatin School District	5.9892	_	1.8008	7.7900
	Tri-Met	-	_	-	-
	Tualatin Soil & Water District	_	0.0854	-	0.0854
	Tualatin Valley Fire & Rescue	-	1.9752	0.1415	2.1167
	Urban Road Maintenance	_	0.2456	-	0.2456
	Total Tax Rate	6.4258	6.8638	2.8041	16.0937
	Assessed Value	\$927,040		I	
023.24	Washington County	-	2.8884	0.0674	2.9558
	Enhanced Sheriff Patrol	-	1.3165	-	1.3165
	Metro	-	0.1926	0.3974	0.5900
	NW Regional ESD	0.1538	-	-	0.1538
	Port of Portland	-	0.0701	-	0.0701
	Portland Community College	0.2828	_	0.3970	0.6798
	Tigard/Tualatin Aquatic District	-	0.0900	-	0.0900
	Tigard/Tualatin School District	5.9892	_	1.8008	7.7900
	Tri-Met	-	_	-	-
	Tualatin Soil & Water District	-	0.0854	-	0.0854
	Tualatin Valley Fire & Rescue	-	1.9752	0.1415	2.1167
	Urban Road Maintenance	-	0.2456	-	0.2456
	Total Tax Rate	6.4258	6.8638	2.8041	16.0937
	Assessed Value	\$439,340			
		<i>q</i> · · · · <i>q</i> · · · · ·			
		1	2 222 4	0.0074	0.0550
023.25	Washington County	-	2.8884	0.0674	2.9558
	City of Tualatin	-	2.2665	0.5914	2.8579
	Clean Water Services	-	-	-	-
	Metro	-	0.1926	0.3974	0.5900
	NW Regional ESD	0.1538	-	-	0.1538
	Port of Portland	-	0.0701	-	0.0701
	Portland Community College	0.2828	-	0.3970	0.6798
	Tigard/Tualatin Aquatic District	-	0.0900	-	0.0900
	Tigard/Tualatin School District	5.9892	-	1.8008	7.7900
	Tri-Met	-	-	-	-
	Tualatin Soil & Water District	-	0.0854	-	0.0854
	Tualatin Valley Fire & Rescue	-	1.9752	0.1415	2.1167
	Total Tay Data	C 4250	7 5 6 9 9	2 2055	17 3005
	Total Tax Rate	6.4258	7.5682	3.3955	17.3895

ax Code	District	School	Government	Unlimited	Total
023.60	Washington County	-	2.8884	0.0674	2.9558
	City of Portland	-	4.4749	2.8381	7.3130
	Metro	-	0.1824	0.3570	0.5394
	NW Regional ESD	0.1538	-	-	0.1538
	Port of Portland	-	0.0627	-	0.0627
	Portland Community College	0.2489	-	0.3527	0.6016
	Tigard/Tualatin Aquatic District	-	0.0900	-	0.0900
	Tigard/Tualatin School District	5.9892	-	1.8008	7.7900
	Tri-Met	-	-	-	-
	Tualatin Soil & Water District	-	0.0854	-	0.0854
	Urban Renewal - Portland	-	0.9878	0.2018	1.1896
	Total Tax Rate	6.3919	8.7716	5.6178	20.7813
	Assessed Value	\$11,724,421			
023.61	Washington County	-	2.8202	0.0674	2.8876
	City of Beaverton	-	4.0977	0.1816	4.2793
	Clean Water Services	-	-	-	-
	Metro	-	0.1897	0.3974	0.5871
	NW Regional ESD	0.1491	-	-	0.1491
	Port of Portland	-	0.0680	-	0.0680
	Portland Community College	0.2743	-	0.3970	0.6713
	Tigard/Tualatin Aquatic District	-	0.0900	-	0.0900
	Tigard/Tualatin School District	5.9892	-	1.8008	7.7900
	Tri-Met	-	-	-	-
	Tualatin Soil & Water District	-	0.0829	-	0.0829
	Tualatin Valley Fire & Rescue	-	1.9289	0.1415	2.0704
	Tualatin Valley Water District	-	-	-	-
	Urban Renewal - Beaverton	-	0.2635	-	0.2635
	Total Tax Rate	6.4126	9.5409	2.9857	18.9392
	Assessed Value	\$117,600			
023.64	Washington County	-	2.8884	0.0674	2.9558
	Clean Water Services	-	-	-	-
	Enhanced Sheriff Patrol	-	1.3165	-	1.3165
	Metro	-	0.1926	0.3974	0.5900
	NW Regional ESD	0.1538	-	-	0.1538
	Port of Portland	-	0.0701	-	0.0701
	Portland Community College	0.2828	-	0.3970	0.6798
	Tigard/Tualatin Aquatic District	-	0.0900	-	0.0900
	Tigard/Tualatin School District	5.9892	-	1.8008	7.7900
	Tri-Met	-	-	-	-
	Tualatin Soil & Water District	-	0.0854	-	0.0854
	Tualatin Valley Fire & Rescue	-	1.9752	0.1415	2.1167
	Tualatin Valley Water District	-	-	-	-
	Urban Road Maintenance	-	0.2456	-	0.2456
	Total Tax Rate	6.4258	6.8638	2.8041	16.0937

ax Code	District	School	Government	Unlimited	Total
023.66					
	Washington County	-	2.8517	0.0674	2.9191
	City of Tigard	-	2.7620	0.3306	3.0926
	Clean Water Services	-	-	-	-
	Metro	-	0.1911	0.3974	0.5885
	NW Regional ESD	0.1514	-	-	0.1514
	Port of Portland	-	0.0690	-	0.0690
	Portland Community College	0.2783	-	0.3970	0.6753
	Tigard/Tualatin Aquatic District	-	0.0883	-	0.0883
	Tigard/Tualatin School District	5.8908	-	1.8008	7.6916
	Tri-Met	-	-	-	-
	Tualatin Soil & Water District	-	0.0841	-	0.0841
	Tualatin Valley Fire & Rescue	-	1.9503	0.1415	2.0918
	Urban Renewal - Tigard	-	0.2136	-	0.2136
	Total Tax Rate	6.3205	8.2101	3.1347	17.6653
	Assessed Value	\$177,859,048			
23.71	Washington County	-	2.8884	0.0674	2.9558
	City of Tigard	-	-	-	-
	Clean Water Services	-	-	-	-
	Metro	_	0.1926	0.3974	0.5900
	NW Regional ESD	0.1538	_	-	0.1538
	Port of Portland	_	0.0701	-	0.0701
	Portland Community College	0.2828	_	0.3970	0.6798
	Tigard/Tualatin Aquatic District	_	0.0900	-	0.0900
	Tigard/Tualatin School District	5.9892	_	1.8008	7.7900
	Tri-Met	-	-	-	-
	Tualatin Soil & Water District	-	0.0854	-	0.0854
	Tualatin Valley Fire & Rescue	-	1.9752	0.1415	2.1167
	Total Tax Rate	6.4258	5.3017	2.8041	14.5316
	Assessed Value	\$503,280	· · · · ·		
23.73	Washington County	-	2.8517	0.0674	2.9191
	City of Tigard	-	2.7620	0.3306	3.0926
	Metro	-	0.1911	0.3974	0.5885
	NW Regional ESD	0.1514	-	-	0.1514
	Port of Portland	-	0.0690	-	0.0690
	Portland Community College	0.2783	-	0.3970	0.6753
	Tigard/Tualatin Aquatic District	-	0.0883	-	0.0883
	Tigard/Tualatin School District	5.8908	-	1.8008	7.6916
	Tri-Met	-	_	-	-
	Tualatin Soil & Water District	-	0.0841	-	0.0841
	Tualatin Valley Fire & Rescue	-	1.9503	0.1415	2.0918
	Urban Renewal - Tigard	-	0.2136	-	0.2136

	District	School	Government	Unlimited	Total
023.74	Washington County	-	2.8517	0.0674	2.9191
	City of Tigard	-	2.7620	0.3306	3.0926
	Clean Water Services	-	-	-	-
	Metro	-	0.1911	0.3974	0.5885
	NW Regional ESD	0.1514	-	-	0.1514
	Port of Portland	-	0.0690	-	0.0690
	Portland Community College	0.2783	-	0.3970	0.6753
	Tigard/Tualatin Aquatic District	-	0.0883	-	0.0883
	Tigard/Tualatin School District	5.8908	-	1.8008	7.6916
	Tri-Met	-	-	-	-
	Tualatin Soil & Water District	-	0.0841	-	0.0841
	Tualatin Valley Fire & Rescue	-	1.9503	0.1415	2.0918
	Urban Renewal - Tigard		0.2136		0.2136
	Total Tax Rate	6.3205	8.2101	3.1347	17.6653
	Assessed Value	\$4,271,099,839			
023.75	Washington County	-	2.8517	0.0674	2.9191
	City of Tigard	-	2.7620	0.3306	3.0926
	Clean Water Services	-	_	-	-
	Metro	-	0.1911	0.3974	0.5885
	NW Regional ESD	0.1514	_	-	0.1514
	Port of Portland	-	0.0690	-	0.0690
	Portland Community College	0.2783	_	0.3970	0.6753
	Tigard/Tualatin Aquatic District	-	0.0883	-	0.0883
	Tigard/Tualatin School District	5.8908	-	1.8008	7.6916
	Tri-Met	_	_	-	-
	Tualatin Soil & Water District	-	0.0841	-	0.0841
	Tualatin Valley Fire & Rescue	-	1.9503	0.1415	2.0918
	Urban Renewal - Tigard	-	0.2136	-	0.2136
	Total Tax Rate	6.3205	8.2101	3.1347	17.6653
	Assessed Value	\$140,566,019	012101	012017	1/10000
		<i>\$110,300,013</i>			
023.76	Washington County	-	2.8884	0.0674	2.9558
	City of Tualatin	-	2.2665	0.5914	2.8579
	Clean Water Services	-	-	-	-
	Metro	-	0.1926	0.3974	0.5900
	NW Regional ESD	0.1538	-	-	0.1538
	Port of Portland	-	0.0701	-	0.0701
	Portland Community College	0.2828	-	0.3970	0.6798
	Tigard/Tualatin Aquatic District	-	0.0900	-	0.0900
	Tigard/Tualatin School District	5.9892	-	1.8008	7.7900
	Tri-Met	-	-	-	-
	Tualatin Soil & Water District	-	0.0854	-	0.0854
	Tualatin Valley Fire & Rescue	-	1.9752	0.1415	2.1167
	Total Tax Rate	6.4258	7.5682	3.3955	17.3895

ax Code	District	School	Government	Unlimited	Total
023.78	Washington County	-	2.8884	0.0674	2.9558
	Clean Water Services	_	_	-	_
	Enhanced Sheriff Patrol	_	1.3165	-	1.3165
	Metro	_	0.1926	0.3974	0.5900
	NW Regional ESD	0.1538	_	_	0.1538
	Port of Portland	-	0.0701	-	0.0701
	Portland Community College	0.2828	-	0.3970	0.6798
	Tigard/Tualatin Aquatic District	-	0.0900	-	0.0900
	Tigard/Tualatin School District	5.9892	-	1.8008	7.7900
	Tri-Met	-	<u> </u>	-	-
	Tualatin Soil & Water District	_	0.0854	-	0.0854
	Tualatin Valley Fire & Rescue	_	1.9752	0.1415	2.1167
	Urban Road Maintenance		0.2456	-	0.2456
	Total Tax Rate	6.4258	6.8638	2.8041	16.0937
	Assessed Value	\$1,107,736,635	0.8038	2.0041	10.0557
	Assessed value	\$1,107,750,055			
023.79	Washington County	_	2.8517	0.0674	2.9191
025.79	Washington County	-	2.7620	0.3306	3.0926
	City of Tigard	-			
	Clean Water Services	-	-	-	-
	Enhanced Sheriff Patrol	-	1.3165	-	1.3165
	Metro	-	0.1911	0.3974	0.5885
	NW Regional ESD	0.1514	-	-	0.1514
	Port of Portland	-	0.0690	-	0.0690
	Portland Community College	0.2783	-	0.3970	0.6753
	Tigard/Tualatin Aquatic District	-	0.0883	-	0.0883
	Tigard/Tualatin School District	5.8908	-	1.8008	7.6916
	Tri-Met	-	-	-	-
	Tualatin Soil & Water District	-	0.0841	-	0.0841
	Tualatin Valley Fire & Rescue	-	1.9503	0.1415	2.0918
	Urban Road Maintenance	-	0.2456	-	0.2456
	Urban Renewal - Tigard	-	0.2136	-	0.2136
	Total Tax Rate	6.3205	9.7722	3.1347	19.2274
	Assessed Value	\$59,000			
				1	
)23.80	Washington County	-	2.8517	0.0674	2.9191
	City of Tigard	-	2.7620	0.3306	3.0926
	Clean Water Services	-	-	-	-
	Metro	-	0.1911	0.3974	0.5885
	NW Regional ESD	0.1514	-	-	0.1514
	Port of Portland	-	0.0690	-	0.0690
	Portland Community College	0.2783	-	0.3970	0.6753
	Tigard/Tualatin Aquatic District	-	0.0883	-	0.0883
	Tigard/Tualatin School District	5.8908	-	1.8008	7.6916
	Tri-Met	-	-	-	-
	Tualatin Soil & Water District	-	0.0841	-	0.0841
	Tualatin Valley Fire & Rescue	-	1.9503	0.1415	2.0918
	Tualatin Valley Water District	-	-	-	-
	Urban Renewal - Tigard	-	0.2136	-	0.2136
	Total Tax Rate	6.3205	8.2101	3.1347	17.6653

x Code	District	School	Government	Unlimited	Total
023.81	Washington County	-	2.8517	0.0674	2.9191
	City of Tigard	-	2.7620	0.3306	3.0926
	Clean Water Services	-	-	-	-
	Metro	-	0.1911	0.3974	0.5885
	NW Regional ESD	0.1514	-	-	0.1514
	Port of Portland	-	0.0690	-	0.0690
	Portland Community College	0.2783	-	0.3970	0.6753
	Tigard/Tualatin Aquatic District	-	0.0883	-	0.0883
	Tigard/Tualatin School District	5.8908	-	1.8008	7.6916
	Tri-Met	-	-	-	-
	Tualatin Soil & Water District	-	0.0841	-	0.0841
	Tualatin Valley Fire & Rescue	-	1.9503	0.1415	2.0918
	Tualatin Valley Water District	-	-	-	-
	Urban Renewal - Tigard	-	0.2136	-	0.2136
	Total Tax Rate	6.3205	8.2101	3.1347	17.6653
	Assessed Value	\$905,886,883			
	Westington County		2.0547	0.0674	2.0101
23.82	Washington County	-	2.8517	0.0674	2.9191
	City of Tigard	-	2.7620	0.3306	3.0926
	Clean Water Services	-	-	-	-
	Metro	-	0.1911	0.3974	0.5885
	NW Regional ESD	0.1514	-	-	0.1514
	Port of Portland	-	0.0690	-	0.0690
	Portland Community College	0.2783	-	0.3970	0.6753
	Tigard/Tualatin Aquatic District	-	0.0883	-	0.0883
	Tigard/Tualatin School District	5.8908	-	1.8008	7.6916
	Tri-Met	-	-	-	-
	Tualatin Soil & Water District	-	0.0841	-	0.0841
	Tualatin Valley Fire & Rescue	-	1.9503	0.1415	2.0918
	Tualatin Valley Water District	-	-	-	-
	Urban Renewal - Tigard	-	0.2136	-	0.2136
	Total Tax Rate	6.3205	8.2101	3.1347	17.6653
	Assessed Value	\$33,379,332			
23.83	Washington County	-	2.8517	0.0674	2.9191
ILROAD	City of Tigard	_	2.7620	0.3306	3.0926
	Clean Water Services	-	-	-	-
	Metro	-	0.1911	0.3974	0.5885
	NW Regional ESD	0.1514	-	-	0.1514
	Port of Portland	-	0.0690	_	0.0690
	Portland Community College	0.2783	-	0.3970	0.6753
	Tigard/Tualatin Aquatic District	-	0.0883	-	0.0883
	Tigard/Tualatin School District	5.8908	-	1.8008	7.6916
	Tri-Met	-		-	-
	Tualatin Soil & Water District		0.0841	-	0.0841
	Urban Renewal - Tigard	-	0.1887	-	0.1887
	Total Tax Rate	6.3205	6.2349	2.9932	15.5486

ax Code	District	School	Government	Unlimited	Total
023.86	Washington County	-	2.8884	0.0674	2.9558
	City of King City	-	2.1561	-	2.1561
	Clean Water Services	-	-	-	-
	Metro	-	0.1926	0.3974	0.5900
	NW Regional ESD	0.1538	-	-	0.1538
	Port of Portland	-	0.0701	-	0.0701
	Portland Community College	0.2828	-	0.3970	0.6798
	Tigard/Tualatin Aquatic District	-	0.0900	-	0.0900
	Tigard/Tualatin School District	5.9892	-	1.8008	7.7900
	Tri-Met	-	-	-	-
	Tualatin Soil & Water District	-	0.0854	-	0.0854
	Tualatin Valley Fire & Rescue	-	1.9752	0.1415	2.1167
		6 4970			
	Total Tax Rate	6.4258	7.4578	2.8041	16.6877
	Assessed Value	\$496,957,929			
023.87	Washington County		2.8884	0.0674	2.9558
023.87	City of Durham		0.4927	0.0074	0.4927
	Clean Water Services		-	-	-
		-	0.1926	0.3974	0.5900
	Metro	0.1538	-	0.5974	0.1538
	NW Regional ESD Port of Portland			-	0.1338
			0.0701	- 0.3970	0.6798
	Portland Community College	0.2828		-	
	Tigard/Tualatin Aquatic District		0.0900		0.0900
	Tigard/Tualatin School District	5.9892	-	1.8008	7.7900
	Tri-Met	-	-	-	-
	Tualatin Soil & Water District	-	0.0854	-	0.0854
	Tualatin Valley Fire & Rescue	-	1.9752	0.1415	2.1167
	Total Tax Rate	6.4258	5.7944	2.8041	15.0243
	Assessed Value	\$226,273,338			
023.89	Washington County		2.8517	0.0674	2.9191
023.89	Washington County	_	2.7620	0.3306	3.0926
	City of Tigard Clean Water Services	_			
		-	-	-	-
	Metro	0.1514	0.1911	0.3974	0.5885
	NW Regional ESD		0.0690	-	
	Port of Portland Portland Community College	-	-	0.3970	0.0690
		0.2783		0.5970	
	Tigard/Tualatin Aquatic District	-	0.0883	-	0.0883
	Tigard/Tualatin School District	5.8908	-	1.8008	7.6916
	Tri-Met	-	-	-	-
	Tualatin Soil & Water District	-	0.0841	-	0.0841
	Tualatin Valley Fire & Rescue	-	1.9503	0.1415	2.0918
	Urban Road Maintenance	-	0.2456	-	0.2456
	Urban Renewal - Tigard	-	0.2136	-	0.2136
	Total Tax Rate	6.3205	8.4557	3.1347	17.9109

ax Code	District	School	Government	Unlimited	Total
023.90	Washington County	-	2.8884	0.0674	2.9558
AILROAD	Clean Water Services	-	-	-	-
	Enhanced Sheriff Patrol	-	1.3165	-	1.3165
	Metro	-	0.1926	0.3974	0.5900
	NW Regional ESD	0.1538	-	-	0.1538
	Port of Portland	-	0.0701	-	0.0701
	Portland Community College	0.2828	-	0.3970	0.6798
	Tigard/Tualatin Aquatic District	-	0.0900	-	0.0900
	Tigard/Tualatin School District	5.9892	-	1.8008	7.7900
	Tri-Met	-	-	-	-
	Tualatin Soil & Water District	-	0.0854	-	0.0854
	Urban Road Maintenance	-	0.2456	-	0.2456
	Total Tay Data	C 4359	4 9990	2.000	12.077
	Total Tax Rate	6.4258	4.8886	2.6626	13.977
	Assessed Value	\$259,000			
023.92	Washington County	_	2.8884	0.0674	2.9558
023.92	City of King City		2.1561	-	2.3558
	Clean Water Services	_	-	_	-
	Metro	_	0.1926	0.3974	0.5900
		0.1538	0.1920	0.5974	0.1538
	NW Regional ESD	-	-	-	
	Port of Portland		0.0701	-	0.0701
	Portland Community College	0.2828		0.3970	0.6798
	Tigard/Tualatin Aquatic District	-	0.0900	-	0.0900
	Tigard/Tualatin School District	5.9892	-	1.8008	7.7900
	Tri-Met	-	-	-	
	Tualatin Soil & Water District	-	0.0854	-	0.0854
	Tualatin Valley Fire & Rescue	-	1.9752	0.1415	2.1167
	Total Tax Rate	6.4258	7.4578	2.8041	16.6877
	Assessed Value	\$2,820,640			
023.93	Washington County		2.8517	0.0674	2.9191
023.73	Washington County	-		0.3306	3.0926
	City of Tigard Clean Water Services	-	2.7620	-	3.0926
		-			
	Metro NW Regional ESD	-	0.1911	0.3974	0.5885
	Port of Portland	0.1514	0.0690	-	0.1514
	Port of Portland Portland Community College	0.2783	-	0.3970	0.0690
	Tigard/Tualatin Aquatic District	-	0.0883	-	0.0883
	Tigard/Tualatin School District	5.8908	-	1.8008	7.6916
	Tri-Met	-	-	-	-
	Tualatin Soil & Water District	-	0.0841	-	0.0841
	Tualatin Valley Fire & Rescue	-	1.9503	0.1415	2.0918
	Tualatin Valley Water District	-	-	-	-
	Urban Renewal - Tigard	-	0.2136	-	0.2136
	Total Tax Rate Assessed Value	6.3205	8.2101	3.1347	17.6653

x Code	District	School	Government	Unlimited	Total
023.94	Washington County	-	2.8884	0.0674	2.9558
	City of King City - Phase In 2017	-	-	-	-
	Clean Water Services	-	-	-	-
	Metro	-	0.1926	0.3974	0.5900
	NW Regional ESD	0.1538	-	-	0.1538
	Port of Portland	-	0.0701	-	0.0701
	Portland Community College	0.2828	-	0.3970	0.6798
	Tigard/Tualatin Aquatic District	-	0.0900	-	0.0900
	Tigard/Tualatin School District	5.9892	-	1.8008	7.7900
	Tri-Met	-	-	-	-
	Tualatin Soil & Water District	-	0.0854	-	0.0854
	Tualatin Valley Fire & Rescue	-	1.9752	0.1415	2.1167
	Total Tax Rate Assessed Value	6.4258 \$74,869,840	5.3017	2.8041	14.5316
29.02	Washington County	-	2.8884	0.0674	2.9558
	Hillsboro School District	4.9749	-	2.2755	7.2504
	NW Regional ESD	0.1538	-	-	0.1538
	Port of Portland	-	0.0701	-	0.0701
	Portland Community College	0.2828	-	0.3970	0.6798
	Tri-Met	-	-	-	-
	Tualatin Soil & Water District	-	0.0854	-	0.0854
	Tualatin Valley Fire & Rescue	-	1.9752	0.1415	2.1167
	Total Tax Pata	E 411E	E 0101	2 0014	12 2120
	Total Tax Rate	5.4115 \$7,578,530	5.0191	2.8814	13.3120
	Assessed Value	\$7,376,330			
29.04	Washington County	-	2.8884	0.0674	2.9558
	Hillsboro School District	4.9749	-	2.2755	7.2504
	Metro	-	0.1926	0.3974	0.5900
	NW Regional ESD	0.1538	-	-	0.1538
	Port of Portland	-	0.0701	-	0.0701
	Portland Community College	0.2828	-	0.3970	0.6798
	Tri-Met	-	-	-	-
	Tualatin Soil & Water District	-	0.0854	-	0.0854
	Tualatin Valley Fire & Rescue	-	1.9752	0.1415	2.1167
	Total Tax Rate	5.4115	5.2117	3.2788	13.9020

ax Code	District	School	Government	Unlimited	Total
029.05	Washington County	-	2.8884	0.0674	2.9558
23.05	Hillsboro School District	4.9749	2.0004	2.2755	7.2504
	NW Regional ESD	0.1538		-	0.1538
	Port of Portland	-	0.0701	-	0.1338
	Portland Community College	0.2828	-	0.3970	0.6798
	Tri-Met	-		-	-
	Tualatin Soil & Water District	-	0.0854	-	- 0.0854
	Tualatin Valley Fire & Rescue	-	1.9752	0.1415	2.1167
				0.1413	2.1107
	Total Tax Rate	5.4115	5.0191	2.8814	13.3120
	Assessed Value	\$14,149,827			
29.06	Washington County	-	2.8884	0.0674	2.9558
	Clean Water Services	-	-	-	-
	Hillsboro School District	4.9749	-	2.2755	7.2504
	NW Regional ESD	0.1538	-	-	0.1538
	Port of Portland	-	0.0701	-	0.0701
	Portland Community College	0.2828	-	0.3970	0.6798
	Tri-Met	-	-	-	-
	Tualatin Soil & Water District	-	0.0854	-	0.0854
	Tualatin Valley Fire & Rescue	-	1.9752	0.1415	2.1167
	Total Tax Rate	5.4115	5.0191	2.8814	13.3120
	Assessed Value	\$517,050			
29.07	Washington County	-	2.8093	0.0674	2.8767
	City of Hillsboro	-	5.2614	-	5.2614
	Clean Water Services	-	-	-	-
	Enhanced Sheriff Patrol	-	1.3165	-	1.3165
	Hillsboro School District	4.7805	-	2.2755	7.0560
	Metro	-	0.1893	0.3974	0.5867
	NW Regional ESD	0.1485	-	-	0.1485
	Port of Portland	-	0.0677	-	0.0677
	Portland Community College	0.2730	-	0.3970	0.6700
	Tri-Met	-	-	-	-
	Tualatin Soil & Water District	-	0.0825	-	0.0825
	Tualatin Valley Water District	-	-	-	-
	Urban Road Maintenance	-	0.2456	-	0.2456
	Urban Renewal - Hillsboro	-	0.4223	-	0.4223
	Total Tax Rate	5.2020	10.3946	3.1373	18.7339

x Code	District	School	Government	Unlimited	Total
				,	
029.09	Washington County	-	2.8884	0.0674	2.9558
	Hillsboro School District	4.9749	-	2.2755	7.2504
	NW Regional ESD	0.1538	-	-	0.1538
	Port of Portland	-	0.0701	-	0.0701
	Portland Community College	0.2828	-	0.3970	0.6798
	Tualatin Soil & Water District	-	0.0854	-	0.0854
	Tualatin Valley Fire & Rescue	-	1.9752	0.1415	2.1167
	Total Tax Rate	5.4115	5.0191	2.8814	13.3120
	Assessed Value	\$2,240,190	-11	I	
29.10	Washington County	-	2.8093	0.0674	2.8767
	City of Hillsboro	-	5.2614	-	5.2614
	Hillsboro School District	4.7805	-	2.2755	7.0560
	Metro	-	0.1893	0.3974	0.5867
	NW Regional ESD	0.1485	-	-	0.1485
	Port of Portland	-	0.0677	-	0.0677
	Portland Community College	0.2730	-	0.3970	0.6700
	Tri-Met	-	-	-	-
	Tualatin Soil & Water District	-	0.0825	-	0.0825
	Urban Renewal - Hillsboro		0.4223		0.4223
	Total Tax Rate	5.2020	8.8325	3.1373	17.1718
	Assessed Value	\$2,574,540			
29.12	Washington County		2.8227	0.0691	2.8918
23.12	Washington County City of Hillsboro		2.8227	0.0691	2.8918
	Clean Water Services	_	2.8227	0.0691	2.8918
	Hillsboro School District	4.7805	2.8227	0.0691	7.6723
	NW Regional ESD	0.1485	2.8227	0.0691	3.0403
	Port of Portland	-	2.8227	0.0691	2.8918
	Portland Community College	0.2730	2.8227	0.0691	3.1648
	Tri-Met	-	2.8227	0.0691	2.8918
	Tualatin Soil & Water District	-	2.8227	0.0691	2.8918
	Urban Renewal - Hillsboro	-	2.8227	0.0691	2.8918
	Total Tax Rate	5.2020	28.2270	0.6910	34.1200

x Code	District	School	Government	Unlimited	Total
029.13	Washington County	-	2.8093	0.0674	2.8767
	City of Hillsboro	-	5.2614	-	5.2614
	Clean Water Services	-	-	-	-
	Hillsboro School District	4.7805	-	2.2755	7.0560
	Metro	-	0.1893	0.3974	0.5867
	NW Regional ESD	0.1485	-	-	0.1485
	Port of Portland	-	0.0677	-	0.0677
	Portland Community College	0.2730	-	0.3970	0.6700
	Tri-Met	-	-	-	-
	Tualatin Soil & Water District	-	0.0825	-	0.0825
	Urban Renewal - Hillsboro	-	0.4223	-	0.4223
	Total Tax Rate	5.2020	8.8325	3.1373	17.1718
	Assessed Value	\$1,631,025,581	0.0325	3.1375	17.1710
		+-,,,			
29.14	Washington County	-	2.8093	0.0674	2.8767
	City of Hillsboro	-	5.2614	-	5.2614
	Clean Water Services	-	-	-	-
	Hillsboro School District	4.7805	-	2.2755	7.0560
	Metro	-	0.1893	0.3974	0.5867
	NW Regional ESD	0.1485	-	-	0.1485
	Port of Portland	-	0.0677	-	0.0677
	Portland Community College	0.2730	-	0.3970	0.6700
	Tri-Met	-	-	-	-
	Tualatin Soil & Water District	-	0.0825	-	0.0825
	Tualatin Valley Water District	-	-	-	-
	Urban Renewal - Hillsboro	-	0.4223	-	0.4223
	Total Tax Rate	5.2020	8.8325	3.1373	17.1718
	Assessed Value	\$13,687,116			
			2 202 4	0.0074	2.0550
29.15	Washington County Clean Water Services	-	2.8884	0.0674	2.9558
		4.9749	- -	-	-
	Hillsboro School District Metro	4.9749	0.1926	2.2755 0.3974	7.2504
	NW Regional ESD	0.1538	-	0.5974	0.5900
	Port of Portland	-	0.0701	-	0.1538
	Portland Community College	0.2828	-	0.3970	0.6798
	Tri-Met	0.2020	-	0.5570	-
	Tualatin Soil & Water District		0.0854	-	- 0.0854
	Tualatin Valley Fire & Rescue	-	1.9752	0.1415	2.1167
			1.3732	0.1715	2.1107
	Total Tax Rate	5.4115	5.2117	3.2788	13.9020

ax Code	District	School	Government	Unlimited	Total
029.17	Washington County	-	2.8884	0.0674	2.9558
025127	Clean Water Services		-	-	-
	Enhanced Sheriff Patrol		1.3165	_	1.3165
	Hillsboro School District	4.9749	-	2.2755	7.2504
	Metro	4.5745	0.1926	0.3974	0.5900
		0.1538	-		0.1538
	NW Regional ESD Port of Portland	-	0.0701	-	0.1558
			-		
	Portland Community College	0.2828		0.3970	0.6798
	Tri-Met	-	-	-	-
	Tualatin Soil & Water District	-	0.0854	-	0.0854
	Tualatin Valley Fire & Rescue	-	1.9752	0.1415	2.1167
	Urban Road Maintenance	-	0.2456	-	0.2456
	Tetel Ten Det		6 7790	2.0700	
	Total Tax Rate Assessed Value	5.4115 \$1,726,558	6.7738	3.2788	15.4641
			2 200 4	0.0574	2.0550
029.20	Washington County	-	2.8884	0.0674	2.9558
	Clean Water Services	-	-	-	-
	Enhanced Sheriff Patrol	-	1.3165	-	1.3165
	Hillsboro School District	4.9749	-	2.2755	7.2504
	Metro	-	0.1926	0.3974	0.5900
	NW Regional ESD	0.1538	-	-	0.1538
	Port of Portland	-	0.0701	-	0.0701
	Portland Community College	0.2828	-	0.3970	0.6798
	Tri-Met	-	-	-	-
	Tualatin Soil & Water District	-	0.0854	-	0.0854
	Tualatin Valley Fire & Rescue	-	1.9752	0.1415	2.1167
	Urban Road Maintenance	-	0.2456	-	0.2456
	Total Tax Rate	5.4115	6.7738	3.2788	15.4641
	Assessed Value	\$744,000	2 000 4	0.0574	2.0550
029.21	Washington County	-	2.8884	0.0674	2.9558
	Hillsboro School District	4.9749		2.2755	7.2504
	Metro	- 0.1529	0.1926	0.3974	0.5900
	NW Regional ESD	0.1538	-	-	0.1538
	Port of Portland	-	0.0701	-	0.0701
	Portland Community College	0.2828	-	0.3970	0.6798
	Tri-Met	-	-	-	-
	Tualatin Soil & Water District	-	0.0854	-	0.0854
	Tualatin Valley Fire & Rescue	-	1.9752	0.1415	2.1167
	Tualatin Valley Water District		-	-	-
	Total Tax Rate	5.4115	5.2117	3.2788	13.9020
	IUIDI IDX ROLE	5.4115	5.211/	3.2/00	12.9020

ax Code	District	School	Government	Unlimited	Total
029.24	Washington County	-	2.8884	0.0674	2.9558
RAILROAD	Clean Water Services	-	-	-	-
	Hillsboro School District	4.9749	-	2.2755	7.2504
	Metro	-	0.1926	0.3974	0.5900
	NW Regional ESD	0.1538	-	-	0.1538
	Port of Portland	-	0.0701	-	0.0701
	Portland Community College	0.2828	-	0.3970	0.6798
	Tri-Met	-	-	-	-
	Tualatin Soil & Water District	-	0.0854	-	0.0854
	Total Tax Rate	5.4115	3.2365	3.1373	11.7853
	Assessed Value	\$41,000	0.2000		11.7333
		. ,			
029.26	Washington County	-	2.8884	0.0674	2.9558
	Clean Water Services	-	-	-	-
	Enhanced Sheriff Patrol	-	1.3165	-	1.3165
	Hillsboro School District	4.9749	_	2.2755	7.2504
	Metro	-	0.1926	0.3974	0.5900
	NW Regional ESD	0.1538	_	-	0.1538
	Port of Portland	-	0.0701	-	0.0701
	Portland Community College	0.2828	_	0.3970	0.6798
	Tri-Met	-	_	-	-
	Tualatin Soil & Water District	-	0.0854	-	0.0854
	Tualatin Valley Fire & Rescue	_	1.9752	0.1415	2.1167
	Tualatin Valley Water District	_	-	-	-
	Urban Road Maintenance		0.2456	_	0.2456
	Total Tax Rate	5.4115	6.7738	3.2788	15.4641
	Assessed Value	\$1,699,003,923	0.7750	5.2700	15.4041
	Assessed Value	\$1,099,003,923			
020.28	Washington County		2 8002	0.0674	2 9767
029.28	Washington County	-	2.8093 5.2614		2.8767 5.2614
	City of Hillsboro	-	-	-	- 5.2614
	Clean Water Services Hillsboro School District	4.7805	-	- 2.2755	- 7.0560
		4.7805		0.3974	
	Metro	0.1485	0.1893	0.5974	0.5867
	NW Regional ESD			-	
	Port of Portland	-	0.0677	-	0.0677
	Portland Community College	0.2730	-	0.3970	0.6700
	Tri-Met	-	-	-	-
	Tualatin Soil & Water District	-	0.0825	-	0.0825
	Tualatin Valley Fire & Rescue	-	1.0102	0.1415	1.1517
	Urban Renewal - Hillsboro	-	1.3873		1.3873
	Total Tay Data	E 2020	40.0077	3 3700	40.3005
	Total Tax Rate Assessed Value	5.2020 \$3,413,470	10.8077	3.2788	19.2885

x Code	District	School	Government	Unlimited	Total
029.29	Washington County	-	2.8884	0.0674	2.9558
	Clean Water Services	-	-	-	-
	Enhanced Sheriff Patrol	-	1.3165	-	1.3165
	Hillsboro School District	4.9749	_	2.2755	7.2504
	Metro	-	0.1926	0.3974	0.5900
	NW Regional ESD	0.1538	-	-	0.1538
	Port of Portland	-	0.0701	-	0.0701
	Portland Community College	0.2828	-	0.3970	0.6798
	Tri-Met	-	-	-	-
	Tualatin Hills Park & Recreation	-	1.3073	0.2863	1.5936
	Tualatin Soil & Water District	-	0.0854	-	0.0854
	Tualatin Valley Fire & Rescue	-	1.9752	0.1415	2.1167
	Tualatin Valley Water District	-	-	-	-
	Urban Road Maintenance	-	0.2456	-	0.2456
	Total Tax Rate	5.4115	8.0811	3.5651	17.0577
	Assessed Value	\$32,972,320			
29.32	Washington County	-	2.8093	0.0674	2.8767
	City of Hillsboro	_	5.2614	-	5.2614
	Clean Water Services	_	_	-	-
	Hillsboro School District	4.7805	_	2.2755	7.0560
	Metro	-	0.1893	0.3974	0.5867
	NW Regional ESD	0.1485	-	-	0.1485
	Port of Portland	-	0.0677	-	0.0677
	Portland Community College	0.2730	-	0.3970	0.6700
	Tri-Met	-	_	-	-
	Tualatin Soil & Water District	_	0.0825	-	0.0825
	Tualatin Valley Water District	_	-	-	-
	Urban Renewal - Hillsboro	-	0.4223	-	0.4223
	Total Tax Rate	5.2020	8.8325	3.1373	17.1718
	Assessed Value	\$10,819,850			
89.02	Washington County	-	2.8884	0.0674	2.9558
	Hillsboro School District	4.9749	-	2.2755	7.2504
	NW Regional ESD	0.1538	-	-	0.1538
	Port of Portland	-	0.0701	-	0.0701
	Portland Community College	0.2828	-	0.3970	0.6798
	Tualatin Soil & Water District	-	0.0854	-	0.0854
	Tualatin Valley Fire & Rescue	-	1.9752	0.1415	2.1167
	Total Tax Rate	5.4115	5.0191	2.8814	13.3120

x Code	District	School	Government	Unlimited	Total
				T	
039.03	Washington County	-	2.8884	0.0674	2.9558
	Hillsboro School District	4.9749	-	2.2755	7.2504
	NW Regional ESD	0.1538	-	-	0.1538
	Port of Portland	-	0.0701	-	0.0701
	Portland Community College	0.2828	-	0.3970	0.6798
	Tualatin Soil & Water District	-	0.0854	-	0.0854
	Tualatin Valley Fire & Rescue		1.9752	0.1415	2.1167
	Total Tax Rate	5.4115	5.0191	2.8814	13.3120
	Assessed Value	\$235,029,774		l	
39.04	Washington County	-	2.8884	0.0674	2.9558
	Hillsboro School District	4.9749	-	2.2755	7.2504
	Metro	-	0.1926	0.3974	0.5900
	NW Regional ESD	0.1538	-	-	0.1538
	Port of Portland	-	0.0701	-	0.0701
	Portland Community College	0.2828	-	0.3970	0.6798
	Tualatin Soil & Water District	-	0.0854	-	0.0854
	Tualatin Valley Fire & Rescue	-	1.9752	0.1415	2.1167
	Total Tax Rate	5.4115	5.2117	3.2788	13.9020
	Assessed Value	\$4,495,100			
39.05	Washington County	-	2.8202	0.0674	2.8876
	City of Beaverton	-	4.0977	0.1816	4.2793
39.04	Hillsboro School District	4.9749	-	2.2755	7.2504
	Metro	-	0.1897	0.3974	0.5871
	NW Regional ESD	0.1491	-	-	0.1491
	Port of Portland	-	0.0680	-	0.0680
	Portland Community College	0.2743	-	0.3970	0.6713
	Tualatin Soil & Water District	-	0.0829	-	0.0829
	Tualatin Valley Fire & Rescue	-	1.9289	0.1415	2.0704
	Urban Renewal - Beaverton	-	0.2635	-	0.2635
	Total Tax Rate	5.3983	9.4509	3.4604	18.3096

ax Code	District	School	Government	Unlimited	Total
039.06	Washington County	-	2.8884	0.0674	2.9558
	Hillsboro School District	4.9749	-	2.2755	7.2504
	NW Regional ESD	0.1538	-	-	0.1538
	Port of Portland	-	0.0701	-	0.0701
	Portland Community College	0.2828	-	0.3970	0.6798
	Tualatin Soil & Water District	-	0.0854	-	0.0854
	Tualatin Valley Fire & Rescue	-	1.9752	0.1415	2.1167
	Wolsborn Water District	-	-	-	-
	Total Tax Rate	5.4115	5.0191	2.8814	13.3120
	Assessed Value	\$12,953,540	1	I	
39.07	Washington County	-	2.8884	0.0674	2.9558
	Hillsboro School District	4.9749	_	2.2755	7.2504
	Metro		0.1926	0.3974	0.5900
	NW Regional ESD	0.1538	_	-	0.1538
	Port of Portland	-	0.0701	-	0.0701
	Portland Community College	0.2828	_	0.3970	0.6798
	Tri-Met	-	_	-	-
	Tualatin Soil & Water District	-	0.0854	-	0.0854
	Tualatin Valley Fire & Rescue	-	1.9752	0.1415	2.1167
	Total Tax Rate	5.4115	5.2117	3.2788	13.9020
	Assessed Value	\$13,353,670			
39.08	Washington County	-	2.8884	0.0674	2.9558
	Hillsboro School District	4.9749	-	2.2755	7.2504
	NW Regional ESD	0.1538	-	-	0.1538
	Port of Portland	-	0.0701	-	0.0701
	Portland Community College	0.2828	-	0.3970	0.6798
	Tri-Met	-	-	-	-
	Tualatin Soil & Water District	-	0.0854	-	0.0854
	Tualatin Valley Fire & Rescue	-	1.9752	0.1415	2.1167
	Total Tax Rate	5.4115	5.0191	2.8814	13.3120

x Code	District	School	Government	Unlimited	Total
039.09	Washington County	-	2.8884	0.0674	2.9558
	Hillsboro School District	4.9749	-	2.2755	7.2504
	NW Regional ESD	0.1538	-	-	0.1538
	Port of Portland	-	0.0701	-	0.0701
	Portland Community College	0.2828	-	0.3970	0.6798
	Tri-Met	-	-	-	-
	Tualatin Soil & Water District	-	0.0854	-	0.0854
	Tualatin Valley Fire & Rescue	-	1.9752	0.1415	2.1167
	Total Tax Rate	5.4115	5.0191	2.8814	13.3120
l	Assessed Value	\$1,540,540	1		
39.12	Washington County	-	2.8884	0.0674	2.9558
039.12	Hillsboro School District	4.9749	-	2.2755	7.2504
	Metro	-	0.1926	0.3974	0.5900
	NW Regional ESD	0.1538	_	-	0.1538
	Port of Portland	-	0.0701	-	0.0701
	Portland Community College	0.2828	_	0.3970	0.6798
	Tri-Met	-	-	-	-
	Tualatin Hills Park & Recreation	-	1.3073	0.2863	1.5936
	Tualatin Soil & Water District	-	0.0854	-	0.0854
	Tualatin Valley Fire & Rescue	-	1.9752	0.1415	2.1167
	Tualatin Valley Water District	-	-	-	-
			6 5400	2.5554	45 4050
	Total Tax Rate	5.4115	6.5190	3.5651	15.4956
	Assessed Value	\$5,721,200			
20.42	Weshington County		2 0004	0.0674	2.0550
33.13	Washington County Hillsboro School District	- 4.9749	2.8884	0.0674 2.2755	2.9558 7.2504
39.09	NW Regional ESD	0.1538	-	-	0.1538
	Port of Portland	-	0.0701	-	0.1538
	Portland Community College	0.2828	-	0.3970	0.6798
	Rainbow Lanes Road District	-	0.4888	-	0.6798
	Tualatin Soil & Water District		0.0854	_	0.4888
	Tualatin Valley Fire & Rescue		1.9752	0.1415	2.1167
	Total Tax Rate	5.4115	5.5079	2.8814	13.8008

x Code	District	School	Government	Unlimited	Total
039.14	Washington County	-	2.8884	0.0674	2.9558
	Hillsboro School District	4.9749	-	2.2755	7.2504
	Metro	-	0.1926	0.3974	0.5900
	NW Regional ESD	0.1538	-	-	0.1538
	Port of Portland	-	0.0701	-	0.0701
	Portland Community College	0.2828	-	0.3970	0.6798
	Tri-Met	-	-	-	-
	Tualatin Hills Park & Recreation	-	1.3073	0.2863	1.5936
	Tualatin Soil & Water District	-	0.0854	-	0.0854
	Tualatin Valley Fire & Rescue	-	1.9752	0.1415	2.1167
	Total Tax Rate	5.4115	6.5190	3.5651	15.4956
	Assessed Value	\$8,653,803			
39.15	Washington County	-	2.8884	0.0674	2.9558
	Hillsboro School District	4.9749	-	2.2755	7.2504
	NW Regional ESD	0.1538	-	-	0.1538
	Port of Portland	-	0.0701	-	0.0701
	Portland Community College	0.2828	-	0.3970	0.6798
	Tri-Met	-	-	-	-
	Tualatin Hills Park & Recreation	-	1.3073	0.2863	1.5936
	Tualatin Soil & Water District	-	0.0854	-	0.0854
	Tualatin Valley Fire & Rescue	-	1.9752	0.1415	2.1167
	Total Tax Rate	5.4115	6.3264	3.1677	14.9056
	Assessed Value	\$1,695,650			
46.01	Washington County	-	2.8884	0.0674	2.9558
46.01 ILROAD	Newberg School District	4.6616	-	0.0674	5.1332
ILNUAD	Port of Portland	4.0010	0.0701	-	0.0701
	Port of Portland Portland Community College	0.2828	-	0.3970	0.6798
	Tualatin Soil & Water District	-	0.0854	-	0.0798
	Willamette ESD	0.2967	-	-	0.0834
	Total Tax Rate	5.2411	3.0439	0.9360	9.2210

x Code	District	School	Government	Unlimited	Total
46.05	Washington County	-	2.8884	0.0674	2.9558
40.05	Newberg School District	4.6616	-	0.4716	5.1332
	Port of Portland	4.0010	0.0701	-	0.0701
					0.6798
	Portland Community College Tualatin Soil & Water District	0.2828	- 0.0854	0.3970	0.0854
		-	1.9752	0.1415	2.1167
	Tualatin Valley Fire & Rescue Willamette ESD	0.2967	1.9752	0.1415	0.2967
		0.2307		_	0.2507
	Total Tax Rate	5.2411	5.0191	1.0775	11.3377
	Assessed Value	\$118,985,698	5.0151	1.0775	11.5577
		<i>Ş</i> 110,503,050			
46.06	Washington County	-	2.8884	0.0674	2.9558
40.00	Newberg School District	4.6616	-	0.4716	5.1332
	Port of Portland	-	0.0701	-	0.0701
	Portland Community College	0.2828	-	0.3970	0.6798
	Tualatin Soil & Water District	-	0.0854	-	0.0854
	Tualatin Valley Fire & Rescue		1.9752	0.1415	2.1167
	Willamette ESD	0.2967	-	-	0.2967
	Total Tax Rate	5.2411	5.0191	1.0775	11.3377
	Assessed Value	\$39,613,360		1	
49.03	Washington County	_	2.8884	0.0674	2.9558
	NW Regional ESD	0.1538	-	-	0.1538
	Port of Portland	-	0.0701	-	0.0701
	Portland Community College	0.2828	-	0.3970	0.6798
	Tualatin Soil & Water District	-	0.0854	-	0.0854
	Vernonia School District	5.0121	-	1.5686	6.5807
	Total Tay Pate	5.4487	3.0439	2.0330	10.5256
	Total Tax Rate Assessed Value	\$3,613,800	5.0459	2.0550	10.5250

ax Code	District	School	Government	Unlimited	Total		
049.05	Washington County	-	2.8884	0.0674	2.9558		
	NW Regional ESD	0.1538	-	-	0.1538		
	Port of Portland	-	0.0701	-	0.0701		
	Portland Community College	0.2828	-	0.3970	0.6798		
	Tualatin Soil & Water District	-	0.0854	-	0.0854		
	Vernonia School District	5.0121	-	1.5686	6.5807		
	Total Tay Data	F 4497	2.0420	2 0220	10 5350		
	Total Tax Rate	5.4487	3.0439	2.0330	10.5256		
	Assessed Value	\$1,371,570					
49.06	Washington County	-	2.8884	0.0674	2.9558		
	Portland Community College	0.2828	-	0.3970	0.6798		
	NW Regional ESD	0.1538	-	-	0.1538		
	Banks Rural Fire District	-	2.0531	0.4538	2.5069		
	Port of Portland	-	0.0701	-	0.0701		
	Vernonia School District	5.0121	-	1.5686	6.5807		
	Tualatin Soil & Water District	-	0.0854	-	0.0854		
	Total Tax Rate	5.4487	5.0970	2.4868	13.0325		
	Assessed Value \$2,403,480						
50.93	Washington County	-	2.8884	0.0674	2.9558		
49.05	Beaverton School District	5.9430	-	2.0827	8.0257		
	Clean Water Services	-	-	_	-		
	Enhanced Sheriff Patrol	-	1.3165	-	1.3165		
	Metro	-	0.1926	0.3974	0.5900		
	NW Regional ESD	0.1538	-	-	0.1538		
	Port of Portland	-	0.0701	-	0.0701		
	Portland Community College	0.2828	-	0.3970	0.6798		
	Tri-Met	-	_	-	-		
	Tualatin Hills Park & Recreation	-	1.3073	0.2863	1.5936		
	Tualatin Soil & Water District	-	0.0854	-	0.0854		
	Tualatin Valley Fire & Rescue	-	1.9752	0.1415	2.1167		
	Urban Road Maintenance	_	0.2456	_	0.2456		
	West Slope Water District	_	-		-		
	Total Tax Rate	6.3796	8.0811	3.3723	17.8330		
	Assessed Value	\$991,159,822		0.0.10			

ax Code	District	School	Government	Unlimited	Total
050.94	Washington County	-	2.8517	0.0674	2.9191
	Beaverton School District	5.9430	-	2.0827	8.0257
	City of Tigard	-	2.7620	0.3306	3.0926
	Clean Water Services	-	-	-	-
	Metro	-	0.1911	0.3974	0.5885
	NW Regional ESD	0.1514	-	-	0.1514
	Port of Portland	-	0.0690	-	0.0690
	Portland Community College	0.2783	-	0.3970	0.6753
	Tri-Met	-	-	-	-
	Tualatin Soil & Water District	-	0.0841	-	0.0841
	Tualatin Valley Fire & Rescue	-	1.9503	0.1415	2.0918
	Tualatin Valley Water District	-	-	-	-
	Urban Renewal - Tigard		0.1135		0.1135
	Total Tax Rate	6.3727	8.0217	3.4166	17.8110
	Assessed Value	\$266,516,902			
051.01	Washington County	_	2.8884	0.0674	2.9558
	Enhanced Sheriff Patrol	-	1.3165	-	1.3165
	Metro	_	0.1926	0.3974	0.5900
	Multnomah ESD	_	_	-	_
	Port of Portland	_	0.0701	-	0.0701
	Portland Community College	0.2828	-	0.3970	0.6798
	Portland School District	7.2681	_	2.4017	9.6698
	Tri-Met	-	-	-	-
	Tualatin Valley Fire & Rescue	_	1.9752	0.1415	2.1167
	Urban Road Maintenance	_	0.2456	-	0.2456
	West Multnomah Soil & Water District	_	0.0750	-	0.0750
	Total Tax Rate	7.5509	6.7634	3.4050	17.7193
	Assessed Value	\$53,800	0.7034	5.4050	17.7195
	Assessed value	\$33,800			
051.02	Washington County	-	2.8884	0.0674	2.9558
950.94	Beaverton School District	5.9430	-	2.0827	8.0257
	Enhanced Sheriff Patrol	-	1.3165	-	1.3165
	Metro	-	0.1926	0.3974	0.5900
	NW Regional ESD	0.1538	-	-	0.1538
	Port of Portland	-	0.0701	-	0.0701
	Portland Community College	0.2828	-	0.3970	0.6798
	Tri-Met	-	-	-	-
	Tualatin Valley Fire & Rescue	-	1.9752	0.1415	2.1167
	Urban Road Maintenance	-	0.2456	-	0.2456
	West Multnomah Soil & Water District	-	0.0750	-	0.0750
	Total Tax Rate	6.3796	6.7634	3.0860	16.2290

x Code	District	School	Government	Unlimited	Total
051.04	Washington County	-	2.8884	0.0674	2.9558
	Beaverton School District	5.9430	-	2.0827	8.0257
	Enhanced Sheriff Patrol	-	1.3165	-	1.3165
	Metro	-	0.1926	0.3974	0.5900
	NW Regional ESD	0.1538	-	-	0.1538
	Port of Portland	-	0.0701	-	0.0701
	Portland Community College	0.2828	-	0.3970	0.6798
	Tri-Met	-	-	-	-
	Tualatin Valley Fire & Rescue	-	1.9752	0.1415	2.1167
	Tualatin Valley Water District	-	-	-	-
	Urban Road Maintenance	-	0.2456	-	0.2456
	West Multnomah Soil & Water District	-	0.0750	-	0.0750
	Total Tax Rate	6.3796	6.7634	3.0860	16.2290
	Assessed Value	\$1,658,550	· · · · · · · · · · · · · · · · · · ·		
51.05	Washington County	-	2.8884	0.0674	2.9558
F	Beaverton School District	5.9430	-	2.0827	8.0257
	Clean Water Services	-	-	-	-
	Enhanced Sheriff Patrol	_	1.3165	-	1.3165
	Metro	_	0.1926	0.3974	0.5900
	NW Regional ESD	0.1538	-	-	0.1538
	Port of Portland	-	0.0701	-	0.0701
	Portland Community College	0.2828	-	0.3970	0.6798
	Tri-Met	-	-	-	-
	Tualatin Valley Fire & Rescue	_	1.9752	0.1415	2.1167
	Tualatin Valley Water District	_	-	-	-
	Urban Road Maintenance		0.2456		0.2456
	West Multhomah Soil & Water District	_	0.0750	_	0.0750
	Total Tax Rate	6.3796	6.7634	3.0860	16.2290
			0.7054	5.0600	10.2290
	Assessed Value	\$2,704,170			
51.06	Washington County	_	2.8884	0.0674	2.9558
51.00	Beaverton School District				
		5.9430	-	2.0827	8.0257
	Clean Water Services	-		-	-
	Enhanced Sheriff Patrol	-	1.3165	-	1.3165
	Metro	-	0.1926	0.3974	0.5900
	NW Regional ESD	0.1538	-	-	0.1538
	Port of Portland	-	0.0701	-	0.0701
	Portland Community College	0.2828	-	0.3970	0.6798
	Tri-Met	-	-	-	-
	Tualatin Hills Park & Recreation	-	1.3073	0.2863	1.5936
	Tualatin Valley Fire & Rescue	-	1.9752	0.1415	2.1167
	Tualatin Valley Water District	-	-	-	-
	Urban Road Maintenance	-	0.2456	-	0.2456
	West Multnomah Soil & Water	-	-	-	
	Total Tax Rate	6.3796	7.9957	3.3723	17.7476

x Code	District	School	Government	Unlimited	Total
NF 1 00	Washington County	_	2 0004	0.0074	2.0559
051.08	Washington County		2.8884	0.0674	2.9558
	Beaverton School District	5.9430	-	2.0827	8.0257
	Clean Water Services	-	-	-	-
	Enhanced Sheriff Patrol	-	1.3165	-	1.3165
	Metro	-	0.1926	0.3974	0.5900
	NW Regional ESD	0.1538	-	-	0.1538
	Port of Portland	-	0.0701	-	0.0701
	Portland Community College	0.2828	-	0.3970	0.6798
	Tri-Met	-	-	-	-
	Tualatin Hills Park & Recreation	-	-	-	-
	Tualatin Valley Fire & Rescue	-	1.9752	0.1415	2.1167
	Tualatin Valley Water District	-	-	-	-
	Urban Road Maintenance	-	0.2456	-	0.2456
	West Multnomah Soil & Water	-	-	-	-
	Total Tax Rate	6.3796	6.6884	3.0860	16.1540
	Assessed Value	\$1,628,450			
51.34	WASHINGTON COUNTY	_	2.8517	0.0674	2.9191
51.54	BEAVERTON SCHOOL DISTRICT	5.9430	-	2.0827	8.0257
	CITY OF TIGARD	-	2.7620	0.3306	3.0926
	CLEAN WATER SERVICES		-	-	-
	METRO	-	0.1911	0.3974	0.5885
	NW REGIONAL ESD	0.1514	-	-	0.1514
	PORT OF PORTLAND	-	0.0690	-	0.0690
	PORTLAND COMMUNITY COLLEGE	0.2783	0.0050	0.3970	0.6753
	TRI-MET	-	<u> </u>	-	-
	TUALATIN SOIL & WATER DISTRICT		0.0841	_	0.0841
	TUALATIN VALLEY FIRE & RESCUE		1.9503	0.1415	2.0918
	Urban Renewal - Tigard	-	0.1135	-	0.1135
	orban Kenewar - Tigaru	-	0.1155	-	0.1155
	Total Tax Rate	6.3727	8.0217	3.4166	17.8110
	Assessed Value	\$97,188,740	0.0217	3.4100	17.0110
		<i>\$37,100,710</i>			
51.36	WASHINGTON COUNTY	-	2.8517	0.0674	2.9191
	BEAVERTON SCHOOL DISTRICT	5.9430	-	2.0827	8.0257
	CITY OF TIGARD	-	2.7620	0.3306	3.0926
	NW REGIONAL ESD	0.1514	-	-	0.1514
	PORT OF PORTLAND	-	0.0690	-	0.0690
	PORTLAND COMMUNITY COLLEGE	0.2783	-	0.3970	0.6753
	TRI-MET	-	_	-	-
	TUALATIN SOIL & WATER DISTRICT	-	0.0841	-	0.0841
	TUALATIN VALLEY FIRE & RESCUE	-	1.9503	0.1415	2.0918
	Urban Renewal - Tigard	-	0.1120	-	0.1120
	Total Tax Rate	6.3727	7.8291	3.0192	17.2210

x Code	District	School	Government	Unlimited	Total
F1 41	Washington County		2 0004	0.0074	2.0559
051.41	Washington County	-	2.8884	0.0674	2.9558
	Beaverton School District	5.9430	-	2.0827	8.0257
	Clean Water Services	-	-	-	-
	Metro	-	0.1926	0.3974	0.5900
	NW Regional ESD	0.1538	-	-	0.1538
	Port of Portland	-	0.0701	-	0.0701
	Portland Community College	0.2828	-	0.3970	0.6798
	Tri-Met	-	-	-	-
	Tualatin Hills Park & Recreation	-	1.3073	0.2863	1.5936
	Tualatin Soil & Water District	-	0.0854	-	0.0854
	Tualatin Valley Fire & Rescue	-	1.9752	0.1415	2.1167
	Total Tax Rate	6.3796	6.5190	3.3723	16.2709
	Assessed Value	\$3,972,000	0.0230	0.0720	1012703
51.42	Washington County	-	2.8884	0.0674	2.9558
	Beaverton School District	5.9430	-	2.0827	8.0257
	Clean Water Services	-	_	-	-
	Metro	-	0.1926	0.3974	0.5900
	NW Regional ESD	0.1538	_	-	0.1538
	Port of Portland	_	0.0701	-	0.0701
	Portland Community College	0.2828	_	0.3970	0.6798
	Tri-Met	_	_	-	-
	Tualatin Hills Park & Recreation	_	1.3073	0.2863	1.5936
	Tualatin Soil & Water District	_	0.0854	-	0.0854
	Tualatin Valley Fire & Rescue	_	1.9752	0.1415	2.1167
	Tualatin Valley Water District	-	-	-	-
	Total Tax Rate	6.3796	6.519	3.3723	16.2709
	Assessed Value	\$8,672,101			
			2.0547	0.0074	2 04 04
51.44	Washington County	-	2.8517	0.0674	2.9191
	Beaverton School District	5.9430	-	2.0827	8.0257
	City of Tigard Clean Water Services	-	2.7620	0.3306	3.0926
		-			
	Metro	- 0.1514	0.1911	0.3974	0.5885
	NW Regional ESD	0.1514			
	Port of Portland	-	0.0690	-	0.0690
	Portland Community College	0.2783	-	0.3970	0.6753
	Tualatin Soil & Water District	-	0.0841	-	0.0841
	Tualatin Valley Fire & Rescue	-	1.9503	0.1415	2.0918
	Urban Renewal - Tigard	-	0.1135	-	0.1135
	Total Tax Rate	6.3727	8.0217	3.4166	17.8110

ax Code	District	School	Government	Unlimited	Total
051.47	Washington County	-	2.8093	0.0674	2.8767
	Beaverton School District	5.9430	_	2.0827	8.0257
	City of Hillsboro	-	5.2614	-	5.2614
	Clean Water Services	-	-	-	-
	Metro	-	0.1893	0.3974	0.5867
	NW Regional ESD	0.1485	_	-	0.1485
	Port of Portland	-	0.0677	-	0.0677
	Portland Community College	0.2730	-	0.3970	0.6700
	Tri-Met	-	-	-	-
	Tualatin Hills Park & Recreation	-	1.3073	0.2863	1.5936
	Tualatin Soil & Water District	-	0.0825	-	0.0825
	Tualatin Valley Water District	-	-	-	-
	Urban Renewal - Hillsboro	-	0.2279	-	0.2279
	Total Tax Rate	6.3645	9.9454	3.2308	19.5407
	Assessed Value	\$116,000			
051 50	Washington County	_	2.8884	0.0674	2.9558
001.00	Beaverton School District	5.9430	-	2.0827	8.0257
	Clean Water Services	-	-	-	-
	Enhanced Sheriff Patrol	-	1.3165	-	1.3165
	Metro	-	0.1926	0.3974	0.5900
	NW Regional ESD	0.1538	-	-	0.1538
	Port of Portland	-	0.0701	-	0.0701
	Portland Community College	0.2828	_	0.3970	0.6798
	Tri-Met	-	-	-	-
	Tualatin Hills Park & Recreation	-	1.3073	0.2863	1.5936
	Tualatin Soil & Water District	-	0.0854	-	0.0854
	Tualatin Valley Fire & Rescue	-	1.9752	0.1415	2.1167
	Tualatin Valley Water District	-	-	-	-
	Urban Road Maintenance	-	0.2456	-	0.2456
	Total Tax Rate	6.3796	8.0811	3.3723	17.8330
l	Assessed Value	\$14,273,496,087			
151 51	Washington County	_	2.8202	0.0674	2.8876
51.51	Beaverton School District	5.7983	-	2.0785	7.8768
	City of Beaverton	-	4.0977	0.1816	4.2793
	Clean Water Services		-	-	-
	Metro	_	0.1897	0.3974	0.5871
	NW Regional ESD	0.1491	-	-	0.1491
	Port of Portland	-	0.0680		0.0680
	Portland Community College	0.2743	-	0.3970	0.6713
	Tri-Met	-		-	-
	Tualatin Hills Park & Recreation	-	1.2672	0.2863	1.5535
	Tualatin Soil & Water District	-	0.0829	-	0.0829
	Tualatin Valley Fire & Rescue	-	1.9289	0.1415	2.0704
	Tualatin Valley Water District	-	-	-	-
	Urban Renewal - Beaverton		0.4525		0.4525
	Total Tax Rate	6.2217	10.9071	3.5497	20.6785

x Code	District	School	Government	Unlimited	Total
051.52	Washington County	-	2.8884	0.0674	2.9558
	Beaverton School District	5.9430	-	2.0827	8.0257
	Metro	-	0.1926	0.3974	0.5900
	NW Regional ESD	0.1538	-	-	0.1538
	Port of Portland	-	0.0701	-	0.0701
	Portland Community College	0.2828	-	0.3970	0.6798
	Tri-Met	-	-	-	-
	Tualatin Hills Park & Recreation	-	1.3073	0.2863	1.5936
	Tualatin Soil & Water District	-	0.0854	-	0.0854
	Tualatin Valley Fire & Rescue	-	1.9752	0.1415	2.1167
	Tualatin Valley Water District	-	-	-	-
	Total Tax Rate	6.3796	6.5190	3.3723	16.2709
	Assessed Value	\$168,316,696	0.000		
		+,,			
51.54	Washington County	-	2.8884	0.0674	2.9558
	Beaverton School District	5.9430	-	2.0827	8.0257
	Metro	-	0.1926	0.3974	0.5900
	NW Regional ESD	0.1538	-	-	0.1538
	Port of Portland	-	0.0701	-	0.0701
	Portland Community College	0.2828	-	0.3970	0.6798
	Tri-Met	-	-	-	-
	Tualatin Soil & Water District	-	0.0854	-	0.0854
	Tualatin Valley Fire & Rescue	-	1.9752	0.1415	2.1167
	Total Tax Rate	6.3796	5.2117	3.0860	14.6773
	Assessed Value	\$7,134,030			
		1			
51.56	Washington County	-	2.8884	0.0674	2.9558
	Beaverton School District	5.9430	-	2.0827	8.0257
	Metro	-	0.1926	0.3974	0.5900
	NW Regional ESD	0.1538	-	-	0.1538
	Port of Portland	-	0.0701	-	0.0701
	Portland Community College	0.2828	-	0.3970	0.6798
	Tri-Met	-	-	-	-
	Tualatin Soil & Water District	-	0.0854	-	0.0854
	Tualatin Valley Fire & Rescue	-	1.9752	0.1415	2.1167
	Tualatin Valley Water District	-	-	-	-
	Total Tax Rate	6.3796	5.2117	3.0860	14.6773

x Code	District	School	Government	Unlimited	Total
		_			
051.57	Washington County	-	2.8884	0.0674	2.9558
	Beaverton School District	5.9430	-	2.0827	8.0257
	Metro	-	0.1926	0.3974	0.5900
	NW Regional ESD	0.1538	-	-	0.1538
	Port of Portland	-	0.0701	-	0.0701
	Portland Community College	0.2828	-	0.3970	0.6798
	Tri-Met	-	-	-	-
	Tualatin Hills Park & Recreation	-	1.3073	0.2863	1.5936
	Tualatin Soil & Water District	-	0.0854	-	0.0854
	Tualatin Valley Fire & Rescue	-	1.9752	0.1415	2.1167
	Total Tax Rate	6.3796	6.5190	3.3723	16.2709
	Assessed Value	\$21,045,549			
51.58	Washington County	-	2.8202	0.0674	2.8876
	Beaverton School District	5.7983	-	2.0785	7.8768
	City of Beaverton	-	4.0977	0.1816	4.2793
	Clean Water Services	-	-	-	-
	Metro	-	0.1897	0.3974	0.5871
	NW Regional ESD	0.1491	-	-	0.1491
	Port of Portland	-	0.0680	-	0.0680
	Portland Community College	0.2743	-	0.3970	0.6713
	Tri-Met	-	-	-	-
	Tualatin Hills Park & Recreation	-	1.2672	0.2863	1.5535
	Tualatin Soil & Water District	-	0.0829	-	0.0829
	Tualatin Valley Fire & Rescue	-	1.9289	0.1415	2.0704
	Urban Renewal - Beaverton		0.4525		0.4525
	Total Tax Rate	6.2217	10.9071	3.5497	20.6785
	Assessed Value	\$8,322,526,783			
51.59	Washington County	-	2.8202	0.0674	2.8876
	Beaverton School District	5.7983	-	2.0785	7.8768
	City of Beaverton	-	4.0977	0.1816	4.2793
	Clean Water Services	-	-	-	-
	NW Regional ESD	0.1491	-	-	0.1491
	Port of Portland	-	0.0680	-	0.0680
	Portland Community College	0.2743	-	0.3970	0.6713
	Tri-Met	-	_	-	-
	Tualatin Hills Park & Recreation	-	1.2672	0.2863	1.5535
	Tualatin Soil & Water District	-	0.0829	-	0.0829
	Tualatin Valley Fire & Rescue	-	1.9289	0.1415	2.0704
	Urban Renewal - Beaverton		0.4496	-	0.4496
	Total Tax Rate	6.2217	10.7145	3.1523	20.0885

ax Code	District	School	Government	Unlimited	Total
051.60	Washington County	-	2.8202	0.0674	2.8876
	Beaverton School District	5.7983	-	2.0785	7.8768
	City of Beaverton	-	4.0977	0.1816	4.2793
	Clean Water Services	-	-	-	-
	Metro	-	0.1897	0.3974	0.5871
	NW Regional ESD	0.1491	-	-	0.1491
	Port of Portland	-	0.0680	-	0.0680
	Portland Community College	0.2743	-	0.3970	0.6713
	Tri-Met	-	-	-	-
	Tualatin Soil & Water District	-	0.0829	-	0.0829
	Tualatin Valley Fire & Rescue	-	1.9289	0.1415	2.0704
	Tualatin Valley Water District	-	-	-	-
	Urban Renewal - Beaverton	-	0.4124	-	0.4124
	Total Tax Rate	6.2217	9.5998	3.2634	19.0849
	Assessed Value	\$9,467,500			
051.61	Washington County		2.8202	0.0674	2.8876
051.01	Beaverton School District	5.7983	-	2.0785	7.8768
	City of Beaverton	-	4.0977	0.1816	4.2793
	Clean Water Services		-	-	-
	Metro	-	0.1897	0.3974	0.5871
	NW Regional ESD	0.1491	-	0.3974	0.1491
	Port of Portland	-	0.0680	_	0.0680
	Portland Community College	0.2743	-	0.3970	0.6713
	Tri-Met	-		-	-
	Tualatin Soil & Water District	_	0.0829		0.0829
	Tualatin Valley Fire & Rescue	-	1.9289	0.1415	2.0704
	Urban Renewal - Beaverton	-	0.4124	-	0.4124
				3.2634	
	Total Tax Rate Assessed Value	6.2217	9.5998	5.2054	19.0849
	Assessed value	\$100,913,369			
051.62	Washington County	-	2.8202	0.0674	2.8876
	Beaverton School District	5.7983	-	2.0785	7.8768
	City of Beaverton	-	4.0977	0.1816	4.2793
	Clean Water Services	-	-	-	-
	Metro	-	0.1897	0.3974	0.5871
	NW Regional ESD	0.1491	-	-	0.1491
	Port of Portland	-	0.0680	-	0.0680
	Portland Community College	0.2743	-	0.3970	0.6713
	Tri-Met	-	-	-	-
	Tualatin Hills Park & Recreation	-	1.2672	0.2863	1.5535
	Tualatin Soil & Water District	-	0.0829	-	0.0829
	Tualatin Valley Fire & Rescue	-	1.9289	0.1415	2.0704
	West Slope Water District	-	-	-	-
	Urban Renewal - Beaverton	-	0.4525	-	0.4525
	Total Tax Rate	6.2217	10.9071	3.5497	20.6785

ax Code	District	School	Government	Unlimited	Total
			2 000 4	0.0674	2.0550
051.63	Washington County	-	2.8884	0.0674	2.9558
	Beaverton School District	5.9430	-	2.0827	8.0257
	Metro	-	0.1926	0.3974	0.5900
	NW Regional ESD	0.1538	-	-	0.1538
	Port of Portland	-	0.0701	-	0.0701
	Portland Community College	0.2828	-	0.3970	0.6798
	Tri-Met	-	-	-	-
	Tualatin Hills Park & Recreation	-	1.3073	0.2863	1.5936
	Tualatin Soil & Water District	-	0.0854	-	0.0854
	Tualatin Valley Fire & Rescue	-	1.9752	0.1415	2.1167
	Tualatin Valley Water District	-	-	-	-
	Total Tax Rate	6.3796	6.5190	3.3723	16.2709
	Assessed Value	\$2,792,840			
051.64	Washington County	-	2.8884	0.0674	2.9558
	Beaverton School District	5.9430	-	2.0827	8.0257
	Clean Water Services	-	_	-	-
	Enhanced Sheriff Patrol	-	1.3165	-	1.3165
	Metro		0.1926	0.3974	0.5900
	NW Regional ESD	0.1538	-	-	0.1538
	Port of Portland	-	0.0701	-	0.0701
	Portland Community College	0.2828	-	0.3970	0.6798
	Raleigh Water District	-	<u> </u>	-	-
	Tri-Met	_	-	-	_
	Tualatin Hills Park & Recreation	_	1.3073	0.2863	1.5936
	Tualatin Soil & Water District	_	0.0854	-	0.0854
	Tualatin Valley Fire & Rescue	-	1.9752	0.1415	2.1167
	Urban Road Maintenance	-	0.2456	-	0.2456
	Total Tax Rate	6.3796	8.0811	3.3723	17.8330
	Assessed Value	\$546,945,712			
		<i>4340,343,712</i>			
051.69	Washington County	-	2.8093	0.0674	2.8767
	Beaverton School District	5.9430	-	2.0827	8.0257
	City of Hillsboro	-	5.2614	-	5.2614
	Clean Water Services	-	-	-	-
	Metro	-	0.1893	0.3974	0.5867
	NW Regional ESD	0.1485	-	-	0.1485
	Port of Portland	-	0.0677	-	0.0677
	Portland Community College	0.2730	-	0.3970	0.6700
	Tri-Met	-	-	-	-
	Tualatin Soil & Water District	-	0.0825	-	0.0825
	Tualatin Valley Water District	-	-	-	-
	Urban Renewal - Hillsboro	-	0.2279	-	0.2279

ax Code	District	School	Government	Unlimited	Total
051.71	Washington County		2.8884	0.0674	2.9558
051.71	Beaverton School District	5.9430	2.0004	2.0827	8.0257
		5.9450	-	2.0627	
	Clean Water Services	-		-	-
	Enhanced Sheriff Patrol	-	1.3165	-	1.3165
	Metro	-	0.1926	0.3974	0.5900
	NW Regional ESD	0.1538	-	-	0.1538
	Port of Portland	-	0.0701	-	0.0701
	Portland Community College	0.2828	-	0.3970	0.6798
	Tri-Met	-	-	-	-
	Tualatin Hills Park & Recreation	-	1.3073	0.2863	1.5936
	Tualatin Soil & Water District	-	0.0854	-	0.0854
	Tualatin Valley Fire & Rescue	-	1.9752	0.1415	2.1167
	Urban Road Maintenance	-	0.2456	-	0.2456
	Total Tax Rate	6.3796	8.0811	3.3723	17.8330
	Westington County	1	2.0547	0.0074	2.0101
051.73	Washington County	-	2.8517	0.0674	2.9191
	Beaverton School District	5.9430	-	2.0827	8.0257
	City of Tigard	-	2.7620	0.3306	3.0926
	Metro	-	0.1911	0.3974	0.5885
	NW Regional ESD	0.1514	-	-	0.1514
	Port of Portland	-	0.0690	-	0.0690
	Portland Community College	0.2783	-	0.3970	0.6753
	Tri-Met	-	-	-	-
	Tualatin Soil & Water District	-	0.0841	-	0.0841
	Tualatin Valley Fire & Rescue	-	1.9503	0.1415	2.0918
	Urban Renewal - Tigard	-	0.1135	-	0.1135
	Total Tax Rate	6.3727	8.0217	3.4166	17.8110
	Assessed Value	\$20,982,310	0.0217	5.4100	17.8110
)51.76	Washington County	-	2.8884	0.0674	2.9558
	Beaverton School District	5.9430	-	2.0827	8.0257
	Metro	J.J430	0.1926	0.3974	0.5900
	NW Regional ESD	0.1538	-	-	0.1538
	Port of Portland	-	0.0701	-	0.1538
	Portland Community College	0.2828	0.0701	0.3970	0.6798
		-	-	-	-
	Tri-Met				
	Tualatin Soil & Water District	-	0.0854	-	0.0854
	Tualatin Valley Fire & Rescue	-	1.9752	0.1415	2.1167
	Tualatin Valley Water District	-	-	-	-
				2 - 2 - 2 - 2	
	Total Tax Rate	6.3796	5.2117	3.0860	14.6773

ax Code	District	School	Government	Unlimited	Total
051.78	Washington County	-	2.8884	0.0674	2.9558
051.78	Beaverton School District	5.9430	-	2.0827	8.0257
	Clean Water Services	-	-	-	-
	Enhanced Sheriff Patrol	_	1.3165	-	1.3165
	Metro	_	0.1926	0.3974	0.5900
	NW Regional ESD	0.1538	<u> </u>	-	0.1538
	Port of Portland	-	0.0701	-	0.0701
	Portland Community College	0.2828	_	0.3970	0.6798
	Tri-Met	-	-	-	-
	Tualatin Soil & Water District	_	0.0854	-	0.0854
	Tualatin Valley Fire & Rescue	_	1.9752	0.1415	2.1167
	Urban Road Maintenance	_	0.2456	-	0.2456
	Total Tax Rate	6.3796	6.7738	3.0860	16.2394
	Assessed Value	\$311,334,868	_II	I	
051.81	Washington County	-	2.8093	0.0674	2.8767
	Beaverton School District	5.9430	_	2.0827	8.0257
	City of Hillsboro	-	5.2614	-	5.2614
	Clean Water Services	-	_	-	_
	Metro	-	0.1893	0.3974	0.5867
	NW Regional ESD	0.1485	-	-	0.1485
	Port of Portland	-	0.0677	-	0.0677
	Portland Community College	0.2730	-	0.3970	0.6700
	Tri-Met	-	-	-	-
	Tualatin Soil & Water District	-	0.0825	-	0.0825
	Urban Renewal - Hillsboro	-	0.2279	-	0.2279
	Total Tax Rate	6.3645	8.6381	2.9445	17.9471
	Assessed Value	\$5,715,290			
051.82	Washington County	-	2.8202	0.0674	2.8876
	Beaverton School District	5.7983	-	2.0785	7.8768
	City of Beaverton	-	4.0977	0.1816	4.2793
	Hillsboro School District Bond	-	-	-	-
	Metro	-	0.1897	0.3974	0.5871
	NW Regional ESD	0.1491	-	-	0.1491
	Port of Portland	-	0.0680	-	0.0680
	Portland Community College	0.2743	-	0.3970	0.6713
	Tri-Met	-	-	-	-
	Tualatin Soil & Water District	-	0.0829	-	0.0829
	Tualatin Valley Fire & Rescue	-	1.9289	0.1415	2.0704
	Urban Renewal - Beaverton	-	0.4124	-	0.4124
	Total Tax Rate	6.2217	9.5998	3.2634	19.0849
	Assessed Value	\$403,170			1010040

ax Code	District	School	Government	Unlimited	Total
051.83	Washington County	-	2.8884	0.0674	2.9558
	Beaverton School District	5.9430	-	2.0827	8.0257
	Hillsboro School District Bond	-	-	-	-
	Metro	-	0.1926	0.3974	0.5900
	NW Regional ESD	0.1538	-	-	0.1538
	Port of Portland	-	0.0701	-	0.0701
	Portland Community College	0.2828	-	0.3970	0.6798
	Tri-Met	-	-	-	-
	Tualatin Soil & Water District	-	0.0854	-	0.0854
	Tualatin Valley Fire & Rescue	-	1.9752	0.1415	2.1167
	Total Tax Rate	6.3796	5.2117	3.0860	14.6773
	Assessed Value	\$1,896,370			
051.84	Washington County	-	2.8202	0.0674	2.8876
	Beaverton School District	5.7983	-	2.0785	7.8768
	Hillsboro School District Bond	-	-	-	-
	Metro	-	0.1897	0.3974	0.5871
	NW Regional ESD	0.1491	_	-	0.1491
	Port of Portland	_	0.0680	-	0.0680
	Portland Community College	0.2743	_	0.3970	0.6713
	Tri-Met	_	_	-	_
	Tualatin Soil & Water District	_	0.0829	-	0.0829
	Tualatin Valley Fire & Rescue	-	1.9289	0.1415	2.0704
	Total Tax Rate	6.2217	5.0897	3.0818	14.3932
	Assessed Value	\$8,830,840			
054.05			2.0547	0.0074	2.0404
051.85	Washington County	- 5.9430	2.8517	0.0674	2.9191
	Beaverton School District	5.9430		2.0827	8.0257
	City of Tigard Clean Water Services	-	2.7620	0.3306	3.0926
		-			-
	Metro	- 0.1514	0.1911	0.3974	0.5885
	NW Regional ESD	0.1514	-	-	0.1514
	Port of Portland	-	0.0690	-	0.0690
	Portland Community College	0.2783	-	0.3970	0.6753
	Tri-Met	-	-	-	-
	Tualatin Soil & Water District	-	0.0841	-	0.0841
	Tualatin Valley Fire & Rescue	-	1.9503	0.1415	2.0918
	Urban Renewal - Tigard	-	0.1135	-	0.1135
	Total Tax Rate	6.3727	8.0217	3.4166	17.8110
		0.3727	0.021/	3.4100	17.0110

x Code	District	School	Government	Unlimited	Total
051.90	Washington County	-	2.8202	0.0674	2.8876
	Beaverton School District	5.7983	_	2.0785	7.8768
	City of Beaverton	-	4.0977	0.1816	4.2793
	Clean Water Services	-	_	-	-
	Metro	-	0.1897	0.3974	0.5871
	NW Regional ESD	0.1491	_	-	0.1491
	Port of Portland	-	0.0680	-	0.0680
	Portland Community College	0.2743	-	0.3970	0.6713
	Tri-Met	-	-	-	-
	Tualatin Hills Park & Recreation	-	1.2672	0.2863	1.5535
	Tualatin Soil & Water District	-	0.0829	-	0.0829
	Tualatin Valley Fire & Rescue	-	1.9289	0.1415	2.0704
	Tualatin Valley Water District	-	-	-	-
	Urban Renewal - Beaverton	-	0.4525	-	0.4525
	Total Tax Rate	6.2217	10.9071	3.5497	20.6785
	Assessed Value	\$2,664,896	-	I	
51.91	Washington County	_	2.8202	0.0674	2.8876
	Beaverton School District	5.7983	-	2.0785	7.8768
	City of Beaverton	-	4.0977	0.1816	4.2793
	Clean Water Services	-	-	-	_
	Metro	-	0.1897	0.3974	0.5871
	NW Regional ESD	0.1491	-	_	0.1491
	Port of Portland	-	0.0680	-	0.0680
	Portland Community College	0.2743	_	0.3970	0.6713
	Tri-Met	-	_	-	-
	Tualatin Hills Park & Recreation	-	1.2672	0.2863	1.5535
	Tualatin Soil & Water District	-	0.0829	-	0.0829
	Tualatin Valley Fire & Rescue	-	1.9289	0.1415	2.0704
	Urban Renewal - Beaverton	-	0.4525	-	0.4525
	Total Tax Rate	6.2217	10.9071	3.5497	20.6785
I	Assessed Value	\$1,087,210,145		I	
51.92	Washington County	_	2.8202	0.0674	2.8876
	Beaverton School District	5.7983	-	2.0785	7.8768
	City of Beaverton	-	4.0977	0.1816	4.2793
	Clean Water Services	-	-	-	-
	Metro	_	0.1897	0.3974	0.5871
	NW Regional ESD	0.1491	-	-	0.1491
	Port of Portland	-	0.0680	-	0.0680
	Portland Community College	0.2743	-	0.3970	0.6713
	Tri-Met	-	_	-	-
	Tualatin Hills Park & Recreation	-	1.2672	0.2863	1.5535
	Tualatin Soil & Water District	-	0.0829	-	0.0829
	Tualatin Valley Fire & Rescue	-	1.9289	0.1415	2.0704
	West Slope Water District	-	-	-	-
	Urban Renewal - Beaverton	-	0.4525	-	0.4525
	Total Tax Rate	6.2217	10.9071	3.5497	20.6785

Tax Code	District	School	Government	Unlimited	Total
			0.0000	0.0574	2 2 2 2 2
051.93	Washington County	-	2.8202		2.8876
RAILROAD	Beaverton School District	5.7983	-		7.8768
	City of Beaverton	-	4.0977	Petail Unlimited 0.0674 2.0785 0.1816 0.3974 0.3974 0.3970 0.2863 0.2863 0.0674 2.0285 0.3970 0.2863 0.0674 2.0827 0.0674 2.0827 0.3970 0.3974 0.3974 0.0674 2.0827 0.3970 0.3971 0.3974 0.3974 0.3974 0.3974 1 0.3970 1 0.3970 1 0.3970 1 0.3970 1 1 1 1 1 1 1 1 1 1 1 1 1 1 1	4.2793
	Clean Water Services	-	-	-	-
	Metro	-	0.1897	0.3974	0.5871
	NW Regional ESD	0.1491	-	-	0.1491
	Port of Portland	-	0.0680	-	0.0680
	Portland Community College	0.2743	-	0.3970	0.6713
	Tri-Met	-	-	-	-
	Tualatin Hills Park & Recreation	-	1.2672	0.2863	1.5535
	Tualatin Soil & Water District	-	0.0829	-	0.0829
	Urban Renewal - Beaverton	-	0.3638	-	0.3638
	Total Tax Rate	6.2217	8.8895	3.4082	18.5194
	Assessed Value	\$239,000			
053.00	Westington County		2 000 4	0.0074	2.0550
052.00	Washington County	-	2.8884		2.9558
AILROAD	Beaverton School District	5.9430	-	2.0827	8.0257
	Clean Water Services	-	-	-	-
	Enhanced Sheriff Patrol	-	1.3165	-	1.3165
	Metro	-	0.1926	0.3974	0.5900
	NW Regional ESD	0.1538	-	-	0.1538
	Port of Portland	-	0.0701	-	0.0701
	Portland Community College	0.2828	-		0.6798
	Tri-Met	-	-	-	-
	Tualatin Hills Park & Recreation	-	1.3073	0.2863	1.5936
	Tualatin Soil & Water District	-	0.0854	-	0.0854
	Tualatin Valley Water District	-	-	-	-
	Urban Road Maintenance	-	0.2456		0.2456
	Total Tax Rate	6.3796	6.1059	3.2308	15.7163
	Assessed Value	\$2,043,170			
			2 222 4	0.007.1	2 2550
052.01	Washington County	-	2.8884		2.9558
AILROAD	Beaverton School District	5.9430	-		8.0257
	Clean Water Services	-	-	-	-
	Enhanced Sheriff Patrol	-	1.3165	-	1.3165
	Metro	-	0.1926	0.3974	0.5900
	NW Regional ESD	0.1538	-	-	0.1538
	Port of Portland	-	0.0701	-	0.0701
	Portland Community College	0.2828	-		0.6798
	Tri-Met	-	-	-	-
	Tualatin Hills Park & Recreation	-	1.3073	0.2863	1.5936
	Tualatin Soil & Water District	-	0.0854	-	0.0854
	Urban Road Maintenance	-	0.2456	-	0.2456
	Total Tax Rate	6.3796	6.1059	2 2209	15.7163

x Code	District	School	Government	Unlimited	Total
)52.13	Washington County	-	2.8884	0.0674	2.9558
	Beaverton School District	5.9430	-		8.0257
	Clean Water Services	-	-	-	-
	Metro	-	0.1926	0.3974	0.5900
	NW Regional ESD	0.1538	-	-	0.1538
	Port of Portland	-	0.0701	-	0.0701
	Portland Community College	0.2828	-	0.3970	0.6798
	Tri-Met	-	-	-	-
	Tualatin Soil & Water District	-	0.0854	-	0.0854
	Tualatin Valley Fire & Rescue	-	1.9752	0.1415	2.1167
	Tualatin Valley Water District	-	-	-	-
		6.0706	5 2447	2.0000	44 (772)
	Total Tax Rate Assessed Value	6.3796 \$587,297	5.2117	3.0860	14.6773
52.18	Washington County	-	2.8884	0.0674	2.9558
	Beaverton School District	5.9430	-	2.0827	8.0257
	Clean Water Services	-	-	-	-
	Enhanced Sheriff Patrol	-	1.3165	-	1.3165
	Metro	-	0.1926	0.3974	0.5900
	NW Regional ESD	0.1538	-	-	0.1538
	Port of Portland	-	0.0701	-	0.0701
	Portland Community College	0.2828	-	0.3970	0.6798
	Tri-Met	-	-	-	-
	Tualatin Soil & Water District	-	0.0854	-	0.0854
	Tualatin Valley Fire & Rescue	-	1.9752	0.1415	2.1167
	Tualatin Valley Water District	-	-	-	-
	Urban Road Maintenance	-	0.2456	-	0.2456
	Total Tax Rate	6.3796	6.7738	3.0860	16.2394
	Assessed Value	\$2,339,391,320			
52.26	Washington County	-	2.8202	0.0674	2.8876
52.13	Beaverton School District	5.7983	-		7.8768
	City of Beaverton	-	4.0977	0.0674 2.0827 - 0.3974 - 0.3974 - 0.3970 - 0.3970 - 0.1415 - 0.1415 - 0.0674 2.0827 - 0.3974 - 0.3974 - 0.3974 - 0.3974 - 0.3970 - 1 0.1415 - 1 0 0.1415 - 1 0 0 0 0 0 0 0 0 0 0 0 0 0	4.2793
52.13	Clean Water Services	-	-	-	-
	Metro	-	0.1897	0.3974	0.5871
	NW Regional ESD	0.1491	-	-	0.1491
	Port of Portland	-	0.0680	-	0.0680
	Portland Community College	0.2743	-	0.3970	0.6713
	Tri-Met	-	-	-	-
	Tualatin Hills Park & Recreation	-	1.2672	0.2863	1.5535
	Tualatin Soil & Water District	-	0.0829	-	0.0829
	Tualatin Valley Fire & Rescue	-	1.9289	0.1415	2.0704
	Tualatin Valley Water District	-	-	-	-
	Urban Renewal - Beaverton	-	0.4525		0.4525
	Total Tax Rate	6.2217	10.9071	3.5497	20.6785

ax Code	District	School	Government	Unlimited	Total
052.28	Washington County	-	2.8884	0.0674	2.9558
	Beaverton School District	5.9430	-	2.0827	8.0257
	City of Portland	-	4.4749	2.8381	7.3130
	Metro	-	0.1824	0.3570	0.5394
	NW Regional ESD	0.1538	-	-	0.1538
	Port of Portland	-	0.0627	-	0.0627
	Portland Community College	0.2489	-	0.3527	0.6016
	Tri-Met	-	-	-	-
	Tualatin Soil & Water District	-	0.0854	-	0.0854
	Urban Renewal - Portland	-	0.9878	0.2018	1.1896
	Total Tay Data	6.3457	9 6916	E 9007	20.0270
	Total Tax Rate Assessed Value	\$58,585,370	8.6816	5.8997	20.9270
		<i>\$36,363,377</i>			
052.31	Washington County	-	2.8517	0.0674	2.9191
052.31 AILROAD	Beaverton School District	5.9430	-	2.0827	8.0257
	City of Tigard	-	2.7620	0.3306	3.0926
	Clean Water Services	-	_	-	-
	Metro	-	0.1911	0.3974	0.5885
	NW Regional ESD	0.1514	_	-	0.1514
	Port of Portland	-	0.0690	-	0.0690
	Portland Community College	0.2783	_	0.3970	0.6753
	Tri-Met	-	_	-	_
	Tualatin Soil & Water District	-	0.0841	-	0.0841
	Urban Renewal - Tigard	-	0.0886	-	0.0886
	Ŭ				
	Total Tax Rate	6.3727	6.0465	3.2751	15.6943
	Assessed Value	\$7,000	· · · · ·		
052.35	Washington County	-	2.8884	0.0674	2.9558
	Beaverton School District	5.9430	-	2.0827	8.0257
	City of Portland	-	4.4749	2.8381	7.3130
	Metro	-	0.1824	0.3570	0.5394
	NW Regional ESD	0.1538	-	-	0.1538
	Port of Portland	-	0.0627	-	0.0627
	Portland Community College	0.2489	-	0.3527	0.6016
	Tri-Met	-	-	-	-
	Tualatin Hills Park & Recreation	-	1.3073	0.2863	1.5936
	Tualatin Soil & Water District	-	0.0854	-	0.0854
	Tualatin Valley Water District	-	-	-	-
	Urban Renewal - Portland	-	0.9878	0.2018	1.1896
	Total Tax Rate	6.3457	9.9889	6.1860	22.5206

x Code	District	School	Government	Unlimited	Total
		1			
52.36	Washington County	-	2.8884	0.0674	2.9558
	Beaverton School District	5.9430	-	2.0827	8.0257
	City of Portland	-	4.4749	2.8381	7.3130
	Metro	-	0.1824	0.3570	0.5394
	NW Regional ESD	0.1538	-	-	0.1538
	Port of Portland	-	0.0627	-	0.0627
	Portland Community College	0.2489	-	0.3527	0.6016
	Raleigh Water District	-	-	-	-
	Tri-Met	-	-	-	-
	Tualatin Hills Park & Recreation	-	1.3073	0.2863	1.5936
	Tualatin Soil & Water District	-	0.0854	-	0.0854
	Urban Renewal - Portland	-	0.9878	0.2018	1.1896
	Total Tax Rate	6.3457	9.9889	6.1860	22.5206
	Assessed Value	\$5,303,949			
53.40	Markington County		2 000 4	0.0074	2.0550
52.40	Washington County	-	2.8884	0.0674	2.9558
	Beaverton School District	5.9430	-	2.0827	8.0257
	City of Portland	-	4.4749	2.8381	7.3130
	Metro	-	0.1824	0.3570	0.5394
	NW Regional ESD	0.1538	-	-	0.1538
	Port of Portland	-	0.0627	-	0.0627
	Portland Community College	0.2489	-	0.3527	0.6016
	Tri-Met	-	-	-	-
	Tualatin Soil & Water District	-	0.0854	-	0.0854
	Tualatin Valley Water District	-	-	-	-
	Urban Renewal - Portland	-	0.9878	0.2018	1.1896
	Total Tax Rate	6.3457	8.6816	5.8997	20.9270
	Assessed Value		0.0010	5.6357	20.9270
	Assesseu vulue	\$14,484,520			
52.43	Washington County	-	2.8202	0.0674	2.8876
DS2.40	Beaverton School District	5.7983	<u> </u>	2.0785	7.8768
	City of Beaverton	-	4.0977	0.1816	4.2793
	Clean Water Services	_	-	-	-
	Metro	-	0.1897	0.3974	0.5871
	NW Regional ESD	0.1491	-	-	0.1491
	Port of Portland	-	0.0680	-	0.0680
	Portland Community College	0.2743	-	0.3970	0.6713
	Raleigh Water District	-		-	-
	Tri-Met	_		-	
	Tualatin Hills Park & Recreation	-	1.2672	0.2863	1.5535
	Tualatin Soil & Water District	_	0.0829	-	0.0829
	Tualatin Valley Fire & Rescue	_	1.9289	0.1415	2.0704
	Urban Renewal - Beaverton	-	0.4525	-	0.4525
	Total Tax Rate	6.2217	0.4525 10.9071	3.5497	0.4525 20.6785
	iotal lax hate	0.221/	10.5071	5.5457	20.0705

ax Code	District	School	Government	Unlimited	Total
		1			
52.44	Washington County	-	2.8884	0.0674	2.9558
	Beaverton School District	5.9430	-	2.0827	8.0257
	NW Regional ESD	0.1538	-	-	0.1538
	Port of Portland	-	0.0701	-	0.0701
	Portland Community College	0.2828	-	0.3970	0.6798
	Tri-Met	-	-	-	-
	Tualatin Hills Park & Recreation	-	1.3073	0.2863	1.5936
	Tualatin Soil & Water District	-	0.0854	-	0.0854
	Tualatin Valley Fire & Rescue	-	1.9752	0.1415	2.1167
	Total Tax Rate	6.3796	6.3264	2.9749	15.6809
	Assessed Value	\$6,253,460		I	
052.45	Washington County	-	2.8884	0.0674	2.9558
	Beaverton School District	5.9430	-	2.0827	8.0257
	NW Regional ESD	0.1538	-	-	0.1538
	Port of Portland	-	0.0701	-	0.0701
	Portland Community College	0.2828	-	0.3970	0.6798
	Tri-Met	-	-	-	-
	Tualatin Soil & Water District	-	0.0854	-	0.0854
	Tualatin Valley Fire & Rescue	-	1.9752	0.1415	2.1167
	Total Tax Rate	6.3796	5.0191	2.6886	14.0873
	Assessed Value	\$2,430,520	5.0151	2.0000	14.0075
052.46	Washington County	-	2.8884	0.0674	2.9558
	Beaverton School District	5.9430	-	2.0827	8.0257
52.44	NW Regional ESD	0.1538	-	-	0.1538
	Port of Portland	-	0.0701	-	0.0701
	Portland Community College	0.2828	-	0.3970	0.6798
	Tri-Met	-	-	-	-
	Tualatin Soil & Water District	-	0.0854	-	0.0854
	Tualatin Valley Fire & Rescue	-	1.9752	0.1415	2.1167
	Tualatin Valley Water District	-	-	-	-
	Total Tax Rate	6.3796	5.0191	2.6886	14.0873

x Code	District	School	Government	Unlimited	Total
)52.48	Washington County	-	2.8884	0.0674	2.9558
	Beaverton School District	5.9430	_	2.0827	8.0257
	NW Regional ESD	0.1538	_	-	0.1538
	Port of Portland	_	0.0701	-	0.0701
	Portland Community College	0.2828	_	0.3970	0.6798
	Tualatin Soil & Water District	_	0.0854	-	0.0854
	Tualatin Valley Fire & Rescue	-	1.9752	0.1415	2.1167
	Total Tax Rate	6.3796	5.0191	2.6886	14.0873
152 54	Washington County		2.8884	0.0674	2.9558
	Beaverton School District	5.9430	-		8.0257
	Clean Water Services	-	<u> </u>	0.0674 2.0827 - - 0.3970 - 0.1415	-
	Enhanced Sheriff Patrol	_	1.3165		1.3165
	Metro	_	0.1926	0 3974	0.5900
	North Bethany Service District	_	1.2500	-	1.2500
	NW Regional ESD	0.1538	-	-	0.1538
	Port of Portland	-	0.0701	-	0.0701
	Portland Community College	0.2828	-	0 3970	0.6798
	Tri-Met	-	<u> </u>	-	-
	Tualatin Hills Park & Recreation	_	1.3073	0 2863	1.5936
	Tualatin Soil & Water District	_	0.0854		0.0854
	Tualatin Valley Fire & Rescue	_	1.9752	0.1415	2.1167
	Tualatin Valley Water District	_			-
	Urban Road Maintenance	-	0.2456	-	0.2456
	Total Tax Rate	6.3796	9.3311	3.3723	19.0830
	Assessed Value	\$699,018,457			
52.55	Washington County	-	2.8884		2.9558
	Beaverton School District	5.9430	-		8.0257
	Clean Water Services	-	-		-
52.54	Enhanced Sheriff Patrol	-	1.3165		1.3165
	Metro	-	0.1926	0.3974	0.5900
	North Bethany Service District	-	1.2500	-	1.2500
	NW Regional ESD	0.1538	-	-	0.1538
	Port of Portland	-	0.0701		0.0701
	Portland Community College	0.2828	-		0.6798
	Tri-Met	-	-		-
	Tualatin Soil & Water District	-	0.0854		0.0854
	Tualatin Valley Fire & Rescue	-	1.9752		2.1167
	Tualatin Valley Water District	-	-		-
	Urban Road Maintenance	-	0.2456		0.2456
	Total Tax Rate	6.3796	8.0238	3.0860	17.4894

ax Code	District	School	Government	Unlimited	Total
		1			
052.56	Washington County	-	2.8884	0.0674	2.9558
	Beaverton School District	5.9430	-	2.0827	8.0257
	North Bethany Service District	-	1.2500	-	1.2500
	NW Regional ESD	0.1538	-	-	0.1538
	Port of Portland	-	0.0701	-	0.0701
	Portland Community College	0.2828	-	0.3970	0.6798
	Tri-Met	-	-	-	-
	Tualatin Hills Park & Recreation	-	1.3073	0.2863	1.5936
	Tualatin Soil & Water District	-	0.0854	-	0.0854
	Tualatin Valley Fire & Rescue	-	1.9752	0.1415	2.1167
	Total Tax Rate	6.3796	7.5764	2.9749	16.9309
	Assessed Value	\$282,680			
052.57	Washington County	-	2.8884	0.0674	2.9558
	Beaverton School District	5.9430	-	2.0827	8.0257
	North Bethany Service District	-	1.2500	-	1.2500
	NW Regional ESD	0.1538	-	-	0.1538
	Port of Portland	-	0.0701	-	0.0701
	Portland Community College	0.2828	-	0.3970	0.6798
	Tri-Met	-	-	-	-
	Tualatin Soil & Water District	-	0.0854	-	0.0854
	Tualatin Valley Fire & Rescue	-	1.9752	0.1415	2.1167
	Total Tax Rate	6.3796	6.2691	2.6886	15.3373
I	Assessed Value	\$3,954,250			
052.58	Washington County	-	2.8884	0.0674	2.9558
	Beaverton School District	5.9430	-	2.0827	8.0257
	North Bethany Service District	-	1.2500	-	1.2500
	NW Regional ESD	0.1538	-	-	0.1538
	Port of Portland	-	0.0701	-	0.0701
	Portland Community College	0.2828	-	0.3970	0.6798
	Tri-Met	-	-	-	-
	Tualatin Soil & Water District	-	0.0854	-	0.0854
	Tualatin Valley Fire & Rescue	-	1.9752	0.1415	2.1167
	Tualatin Valley Water District	-	-	-	-
	Total Tax Rate	6.3796	6.2691	2.6886	15.3373

ax Code	District	School	Government	Unlimited	Total
52.66	Washington County	-	2.8884	0.0674	2.9558
	Beaverton School District	5.9430	-	2.0827	8.0257
	North Bethany Service District	-	1.2500	-	1.2500
	NW Regional ESD	0.1538	-	-	0.1538
	Port of Portland	-	0.0701	-	0.0701
	Portland Community College	0.2828	-	0.3970	0.6798
	Tri-Met	-	-	-	-
	Tualatin Soil & Water District	-	0.0854	-	0.0854
	Tualatin Valley Fire & Rescue	-	1.9752	0.1415	2.1167
	Tualatin Valley Water District	-	-	-	-
	Total Tax Rate	6.3796	6.2691	2.6886	15.3373
	Assessed Value	\$724,040			
				• · · · · · · ·	
52.71	Washington County	-	2.8202	0.0674	2.8876
	Beaverton School District	5.7983	-	2.0785	7.8768
	City of Beaverton	-	4.0977	0.1816	4.2793
	Metro	-	0.1897	0.3974	0.5871
	NW Regional ESD	0.1491	-	-	0.1491
	Port of Portland	-	0.0680	-	0.0680
	Portland Community College	0.2743	-	0.3970	0.6713
	Tualatin Soil & Water District	-	0.0829	-	0.0829
	Tualatin Valley Fire & Rescue	-	1.9289	0.1415	2.0704
	Urban Renewal - Beaverton	-	0.4124	-	0.4124
	Total Tax Rate	6.2217	9.5998	3.2634	19.0849
	Assessed Value	\$5,466,500	· · · · · · · · · · · · · · · · · · ·	·	
		1			
)52.72	Washington County	-	2.8202	0.0674	2.8876
52.66	Beaverton School District	5.7983	-	2.0785	7.8768
	City of Beaverton	-	4.0977	0.1816	4.2793
	Hillsboro School District Bond	-	-	-	-
	Metro	-	0.1897	0.3974	0.5871
	NW Regional ESD	0.1491	-	-	0.1491
	Port of Portland	-	0.0680	-	0.0680
	Portland Community College	0.2743	-	0.3970	0.6713
	Tualatin Soil & Water District	-	0.0829	-	0.0829
	Tualatin Valley Fire & Rescue	-	1.9289	0.1415	2.0704
	Urban Renewal - Beaverton	-	0.4124	-	0.4124
	Total Tax Rate	6.2217	9.5998	3.2634	19.0849

x Code	District	School	Government	Unlimited	Total
		1			
52.73	Washington County	-	2.8202	0.0674	2.8876
	Beaverton School District	5.7983	-	2.0785	7.8768
	City of Beaverton	-	4.0977	0.1816	4.2793
	Clean Water Services	-	-	-	-
	Metro	-	0.1897	0.3974	0.5871
	NW Regional ESD	0.1491	-	-	0.1491
	Port of Portland	-	0.0680	-	0.0680
	Portland Community College	0.2743	-	0.3970	0.6713
	Tualatin Soil & Water District	-	0.0829	-	0.0829
	Tualatin Valley Fire & Rescue	-	1.9289	0.1415	2.0704
	Urban Renewal - Beaverton	-	0.4124	-	0.4124
	Total Tax Rate Assessed Value	6.2217 \$439,580	9.5998	3.2634	19.0849
		<i>ϕ</i> ,			
52.75	Washington County	-	2.8202	0.0674	2.8876
	Beaverton School District	5.7983	-	2.0785	7.8768
	City of Beaverton	-	4.0977	0.1816	4.2793
	Clean Water Services	-	-	-	-
	Metro	-	0.1897	0.3974	0.5871
	NW Regional ESD	0.1491	-	-	0.1491
	Port of Portland	-	0.0680	-	0.0680
	Portland Community College	0.2743	-	0.3970	0.6713
	Tualatin Hills Park & Recreation	-	1.2672	0.2863	1.5535
	Tualatin Soil & Water District	-	0.0829	-	0.0829
	Tualatin Valley Fire & Rescue	-	1.9289	0.1415	2.0704
	Urban Renewal - Beaverton	-	0.4525	-	0.4525
	Total Tax Rate	6.2217	10.9071	3.5497	20.6785
	Assessed Value	\$49,082,741	10.5071	3.3437	20.0705
		<i>943,002,74</i> 1			
52.76	Washington County	-	2.8202	0.0674	2.8876
52.73	Beaverton School District	5.7983	-	2.0785	7.8768
	City of Beaverton	-	4.0977	0.1816	4.2793
	Hillsboro School District Bond	-	-	-	-
	Metro	-	0.1897	0.3974	0.5871
	NW Regional ESD	0.1491	-	-	0.1491
	Port of Portland	-	0.0680	-	0.0680
	Portland Community College	0.2743	-	0.3970	0.6713
	Tualatin Hills Park & Recreation	-	1.2672	0.2863	1.5535
	Tualatin Soil & Water District	-	0.0829	-	0.0829
	Tualatin Valley Fire & Rescue	-	1.9289	0.1415	2.0704
	Urban Renewal - Beaverton	-	0.4525	-	0.4525
	Total Tax Rate	6.2217	10.9071	3.5497	20.6785

x Code	District	School	Government	Unlimited	Total
		1			
52.77	Washington County	-	2.8202	0.0674	2.8876
52.77	Beaverton School District	5.7983	-	2.0785	7.8768
	City of Beaverton	-	4.0977	0.1816	4.2793
	Hillsboro School District Bond	-	-	-	-
	Metro	-	0.1897	0.3974	0.5871
	NW Regional ESD	0.1491	-	-	0.1491
	Port of Portland	-	0.0680	-	0.0680
	Portland Community College	0.2743	-	0.3970	0.6713
	Tualatin Hills Park & Recreation	-	-	-	-
	Tualatin Soil & Water District	-	0.0829	-	0.0829
	Tualatin Valley Fire & Rescue	-	1.9289	0.1415	2.0704
	Urban Renewal - Beaverton	-	0.4124	-	0.4124
	Total Tax Rate	6.2217	9.5998	3.2634	19.0849
	Assessed Value	\$5,579,010			
			2 000 4	0.0674	2.0550
058.02	Washington County	-	2.8884	0.0674	2.9558
	Cornelius Rural Fire District	-	0.6164	-	0.6164
	Hillsboro School District	4.9749	-	2.2755	7.2504
	NW Regional ESD	0.1538	-	-	0.1538
	Port of Portland	-	0.0701	-	0.0701
	Portland Community College	0.2828	-	0.3970	0.6798
	Tualatin Soil & Water District	-	0.0854	-	0.0854
	Total Tax Rate	5.4115	3.6603	2.7399	11.8117
	Assessed Value	\$15,655,490	I		
58.03	Washington County	-	2.8884	0.0674	2.9558
52.77	Hillsboro School District	4.9749	-	2.2755	7.2504
	NW Regional ESD	0.1538	-	-	0.1538
	Port of Portland	-	0.0701	-	0.0701
	Portland Community College	0.2828	-	0.3970	0.6798
	Tualatin Soil & Water District	-	0.0854	-	0.0854
	Tualatin Valley Fire & Rescue	-	1.9752	0.1415	2.1167
	Total Tax Rate	E /11E	E 0101	2.8814	12 2120
	Total Tax Rate	5.4115	5.0191	2.8814	13.3120

ax Code	District	School	Government	Unlimited	Total
058.04	Washington County	-	2.8884	0.0674	2.9558
	Gaston Rural Fire District	_	1.7621	-	1.7621
	Hillsboro School District	4.9749	_	2.2755	7.2504
	NW Regional ESD	0.1538	_	-	0.1538
	Port of Portland	-	0.0701	-	0.0701
	Portland Community College	0.2828	_	0.3970	0.6798
	Tualatin Soil & Water District	-	0.0854	-	0.0854
	Total Tax Rate	5.4115	4.8060	2.7399	12.9574
	Assessed Value	\$15,950,110	10000	21/055	12:0074
		+			
058.05	Washington County	-	2.8884	0.0674	2.9558
	Hillsboro School District	4.9749		2.2755	7.2504
	NW Regional ESD	0.1538	_	-	0.1538
	Port of Portland	-	0.0701	_	0.0701
	Portland Community College	0.2828	-	0.3970	0.6798
	Tri-Met	-	_	-	-
	Tualatin Soil & Water District	-	0.0854	-	0.0854
	Tualatin Valley Fire & Rescue	-	1.9752	0.1415	2.1167
	Total Tax Rate	5.4115	5.0191	2.8814	13.3120
	Assessed Value	\$17,249,900			
058.06	Washington County	-	2.8093	0.0674	2.8767
	City of Hillsboro	-	5.2614	-	5.2614
	Clean Water Services	-	-	-	-
	Hillsboro School District	4.7805	-	2.2755	7.0560
	Metro	-	0.1893	0.3974	0.5867
	NW Regional ESD	0.1485	-	-	0.1485
	Port of Portland	-	0.0677	-	0.0677
	Portland Community College	0.2730	-	0.3970	0.6700
	Tri-Met	-	-	-	-
	Tualatin Soil & Water District	-	0.0825	-	0.0825
	Urban Renewal - Hillsboro	-	0.4223	-	0.4223
	Total Tax Rate	5.2020	8.8325	3.1373	17.1718

x Code	District	School	Government	Unlimited	Total
	Westington County		2,000,4	0.0674	2.0550
158.07	Washington County	-	2.8884	0.0674	2.9558
58.07	Cornelius Rural Fire District		0.6164		0.6164
	Hillsboro School District	4.9749	-	2.2755	7.2504
	NW Regional ESD	0.1538	-	-	0.1538
	Port of Portland	-	0.0701	-	0.0701
	Portland Community College	0.2828	-	0.3970	0.6798
	Tri-Met	-	-	-	-
	Tualatin Soil & Water District		0.0854	-	0.0854
	Total Tax Rate	5.4115	3.6603	2.7399	11.8117
	Assessed Value				
058.08	Washington County	-	2.8093	0.0674	2.8767
ax Code 058.07	City of Hillsboro	_		-	5.2614
	Hillsboro School District	4,7805	_	2.2755	7.0560
	NW Regional ESD		-	_	0.1485
	Port of Portland	_	0.0677	-	0.0677
	Portland Community College	0.2730		0.3970	0.6700
	Tri-Met	_	_	-	-
	Tualatin Soil & Water District	_	0.0825	-	0.0825
	Urban Renewal - Hillsboro	-	0.4190	-	0.4190
	Total Tax Rate	5.2020	8.6399	2.7399	16.5818
	Assessed Value	Image: state structure Image: structure Image: structure Image: structure ···· ···· ···· ···· ···· ···· ···· ···· ···· ···· ···· ···· ···· ···· ···· ···· ···· ···· ···· ···· ···· ···· ···· ···· ···· ···· ···· ···· ···· ···· ···· ···· ···· </td <td></td> <td></td>			
70.02	Washington County	-	2.8884	0.0674	2.9558
	Hillsboro School District	4.9749	-	2.2755	7.2504
	NW Regional ESD	0.1538	-	-	0.1538
58.07	Port of Portland	-	0.0701	-	0.0701
	Portland Community College	0.2828		0.3970	0.6798
	Tualatin Soil & Water District	-	0.0854	-	0.0854
	Total Tax Rate	5.4115	3.0439	2.7399	11.1953

ax Code	District	School	Government	Unlimited	Total
070.03	Washington County	-	2.8884	0.0674	2.9558
	Hillsboro School District	4.9749	-	2.2755	7.2504
	NW Regional ESD	0.1538	-	-	0.1538
	Port of Portland	-	0.0701	-	0.0701
	Portland Community College	0.2828	-	0.3970	0.6798
	Tualatin Soil & Water District	-	0.0854	-	0.0854
	Tualatin Valley Fire & Rescue	-	1.9752	0.1415	2.1167
	Total Tax Rate	5.4115	5.0191	2.8814	13.3120
	Assessed Value	\$126,226,129	1	I	
070.04	Washington County		2.8884	0.0674	2.9558
	Hillsboro School District	4.9749	-	2.2755	7.2504
	NW Regional ESD	0.1538	_	-	0.1538
	Port of Portland	-	0.0701		0.0701
	Portland Community College	0.2828	-	0.3970	0.6798
	Tualatin Soil & Water District	-	0.0854	-	0.0854
	Total Tax Rate	5.4115	3.0439	2.7399	11.1953
	Assessed Value	\$37,765,538	5.0435	2.7355	11.1333
70.05	Washington County	-	2.8884	0.0674	2.9558
	Hillsboro School District	4.9749	-	2.2755	7.2504
	NW Regional ESD	0.1538	<u> </u>	-	0.1538
	Port of Portland	-	0.0701	-	0.0701
	Portland Community College	0.2828	-	0.3970	0.6798
	Tualatin Soil & Water District	-	0.0854	-	0.0854
	Tualatin Valley Fire & Rescue	-	1.9752	0.1415	2.1167
	Total Tax Rate	5.4115	5.0191	2.8814	13.3120

70.07	Washington County Clean Water Services Hillsboro School District NW Regional ESD Port of Portland Portland Community College	- - 4.9749 0.1538	2.8884	0.0674	
70.07	Clean Water Services Hillsboro School District NW Regional ESD Port of Portland	- 4.9749	2.8884	0.0674	
	Hillsboro School District NW Regional ESD Port of Portland	4.9749	_		2.9558
	NW Regional ESD Port of Portland		-	-	-
-	Port of Portland	n 1520	-	2.2755	7.2504
-			-	-	0.1538
-	Portland (ommunity / ollogo	-	0.0701	-	0.0701
		0.2828	-	0.3970	0.6798
-	Tualatin Soil & Water District	-	0.0854	-	0.0854
_	Tualatin Valley Fire & Rescue		1.9752	0.1415	2.1167
-					
	Total Tax Rate	5.4115	5.0191	2.8814	13.3120
	Assessed Value	\$178,700			
70.13	Washington County	-	2.8884	0.0674	2.9558
	Banks Rural Fire District	-	2.0531	0.4538	2.5069
	Hillsboro School District	4.9749	-	2.2755	7.2504
	NW Regional ESD	0.1538	-	-	0.1538
	Port of Portland	-	0.0701	-	0.0701
	Portland Community College	0.2828	-	0.3970	0.6798
-	Tualatin Soil & Water District		0.0854	-	0.0854
	Total Tax Rate	5.4115	5.0970	3.1937	13.7022
	Assessed Value	\$13,941,700			
70.14	Washington County	-	2.5120	0.0674	2.5794
	City of North Plains	-	1.8077	-	1.8077
	Clean Water Services	-	-	-	-
	Hillsboro School District	4.1419	-	2.2755	6.4174
	NW Regional ESD	0.1281	-	-	0.1281
	Port of Portland	-	0.0584	-	0.0584
	Portland Community College	0.2355	-	0.3970	0.6325
	Tualatin Soil & Water District	-	0.0712	-	0.0712
	Tualatin Valley Fire & Rescue	-	1.7198	0.1415	1.8613
	Urban Renewal - North Plains	-	1.9272	-	1.9272
	Total Tax Rate	4.5055	8.0963	2.8814	15.4832

x Code	District	School	Government	Unlimited	Total
				<u>.</u>	
070.15	Washington County	-	2.5120	0.0674	2.5794
	City of North Plains	-	1.8077	-	1.8077
	Clean Water Services	-	-	-	-
	Hillsboro School District	4.1419	-	2.2755	6.4174
	NW Regional ESD	0.1281	-	-	0.1281
	Port of Portland	-	0.0584	-	0.0584
	Portland Community College	0.2355	-	0.3970	0.6325
	Tualatin Soil & Water District	-	0.0712	-	0.0712
	Tualatin Valley Fire & Rescue	-	1.7198	0.1415	1.8613
	Urban Renewal - North Plains	-	1.9272	-	1.9272
	Total Tax Rate	4.5055	8.0963	2.8814	15.4832
	Assessed Value	\$73,669,906			
070.17	Washington County	-	2.5120	0.0674	2.5794
RAILROAD	City of North Plains	-	1.8077	-	1.8077
	Clean Water Services	_		-	_
	Hillsboro School District	4,1419	_	2.2755	6.4174
	NW Regional ESD		_	-	0.1281
	Port of Portland	-	0.0584	-	0.0584
	Portland Community College	0.2355	_	0.3970	0.6325
	Tualatin Soil & Water District	-	0.0712	-	0.0712
	Urban Renewal - North Plains	-		-	1.6718
	Total Tax Rate	4.5055	6.1211	2.7399	13.3665
	Assessed Value	\$128,000		I	
		& Water District - 0.0712 ry Fire & Rescue - 1.7198 al - North Plains - 1.9272 e 4.5055 8.0963 re \$73,669,906 - county - 2.5120 Plains - 1.8077 Services - - bol District 4.1419 - ESD 0.1281 - nd - 0.0584 munity College 0.2355 - & Water District - 1.6718 e \$128,000 - county - 2.5120 Plains - 1.6718 e \$128,000 - e \$128,000 - e \$128,000 - county - 2.5120 Plains - 1.8077 pol District 4.1419 - e \$128,000 - e \$128,000 - county - 2.5120			
070.22	Washington County	-		0.0674	2.5794
070.17	City of North Plains			-	1.8077
	Hillsboro School District			2.2755	6.4174
	NW Regional ESD			-	0.1281
	Port of Portland			-	0.0584
	Portland Community College			0.3970	0.6325
	Tualatin Soil & Water District			-	0.0712
	Tualatin Valley Fire & Rescue			0.1415	1.8613
	Urban Renewal - North Plains	-	1.9272	-	1.9272
	Total Tax Rate	4.5055	8.0963	2.8814	15.4832

x Code	District	School	Government	Unlimited	Total
		1			
070.23	Washington County	-	2.5120	0.0674	2.5794
	City of North Plains	-	1.8077	-	1.8077
	Hillsboro School District	4.1419	-	2.2755	6.4174
	NW Regional ESD	0.1281	-	-	0.1281
	Port of Portland	-	0.0584	-	0.0584
	Portland Community College	0.2355	-	0.3970	0.6325
	Tualatin Soil & Water District	-	0.0712	-	0.0712
	Tualatin Valley Fire & Rescue	-	1.7198	0.1415	1.8613
	Urban Renewal - North Plains	-	1.9272	-	1.9272
	Total Tax Rate	4.5055	8.0963	2.8814	15.4832
	Assessed Value	\$42,870		· · · · ·	
88.02	Washington County	-	2.8884	0.0674	2.9558
	NW Regional ESD	0.1538	_	-	0.1538
	Port of Portland	_	0.0701	-	0.0701
	Portland Community College	0.2828	-	0.3970	0.6798
	Sherwood School District	4.8123	_	3.8313	8.6436
	Tualatin Soil & Water District		0.0854	-	0.0854
	Tualatin Valley Fire & Rescue	_	1.9752	0.1415	2.1167
	Total Tax Rate	5.2489	5.0191	4.4372	14.7052
	Assessed Value	\$364,545,315		I	
88.03	Washington County	-	2.8884	0.0674	2.9558
	NW Regional ESD	0.1538	-	-	0.1538
	Port of Portland	-	0.0701	-	0.0701
	Portland Community College	0.2828	-	0.3970	0.6798
	Sherwood School District	4.8123	-	3.8313	8.6436
	Tualatin Soil & Water District	-	0.0854	-	0.0854
	Tualatin Valley Fire & Rescue	-	1.9752	0.1415	2.1167
	Total Tax Rate	5.2489	5.0191	4.4372	14.7052

ax Code	District	School	Government	Unlimited	Total
088.04	Washington County	-	2.8884	0.0674	2.9558
RAILROAD	NW Regional ESD	0.1538	-	-	0.1538
	Port of Portland	-	0.0701	-	0.0701
	Portland Community College	0.2828	-	0.3970	0.6798
	Sherwood School District	4.8123	-	3.8313	8.6436
	Tualatin Soil & Water District	-	0.0854	-	0.0854
	Total Tax Rate	5.2489	3.0439	4.2957	12.5885
	Assessed Value	\$533,678	5.0459	4.2957	12.3005
		<i>233,078</i>			
088.08	Washington County	-	2.7113	0.0674	2.7787
	City of Wilsonville	-	2.0673	-	2.0673
	Metro	-	0.1753	0.3974	0.5727
	NW Regional ESD	0.1373	-	-	0.1373
	Port of Portland	-	0.0575	-	0.0575
	Portland Community College	0.2606	-	0.3970	0.6576
	Sherwood School District	4.3438	-	3.8313	8.1751
	Tualatin Soil & Water District	-	0.0787	-	0.0787
	Tualatin Valley Fire & Rescue	-	1.6997	0.1415	1.8412
	Urban Renewal - Wilsonville	-	1.4497	-	1.4497
	Total Tax Rate	4.7417	8.2395	4.8346	17.8158
	Assessed Value	\$148,874,655			
088.09	Washington County	-	2.8884	0.0674	2.9558
	Clean Water Services	-	-	-	-
	Enhanced Sheriff Patrol	-	1.3165	-	1.3165
	Metro	-	0.1926	0.3974	0.5900
	NW Regional ESD	0.1538	-	-	0.1538
	Port of Portland	-	0.0701	-	0.0701
	Portland Community College	0.2828	-	0.3970	0.6798
	Sherwood School District	4.8123	-	3.8313	8.6436
	Tri-Met	-	-	-	-
	Tualatin Soil & Water District	-	0.0854	-	0.0854
	Tualatin Valley Fire & Rescue	-	1.9752	0.1415	2.1167
	Urban Road Maintenance	-	0.2456	-	0.2456
	Total Tax Rate	5.2489	6.7738	4.8346	16.8573

ax Code	District	School	Government	Unlimited	Total
088.10					
	Washington County	-	2.7198	0.0624	2.7822
	City of Sherwood	-	3.0502	0.1281	3.1783
	Clean Water Services	-	-	-	-
	Metro	-	0.1854	0.3676	0.5530
	NW Regional ESD	0.1423	-	-	0.1423
	Port of Portland	-	0.0649	-	0.0649
	Portland Community College	0.2616	-	0.3673	0.6289
	Sherwood School District	4.4514	-	3.5440	7.9954
	Tri-Met	-	-	-	-
	Tualatin Soil & Water District	-	0.0790	-	0.0790
	Tualatin Valley Fire & Rescue	-	1.8608	0.1309	1.9917
	Urban Renewal - Sherwood	-	1.3154	-	1.3154
	Total Tax Rate	4.8553	9.2755	4.6003	18.7311
	Assessed Value	\$1,741,511,723			
88.11	Washington County	-	2.8884	0.0674	2.9558
	Enhanced Sheriff Patrol	-	1.3165	-	1.3165
	Metro	-	0.1926	0.3974	0.5900
	NW Regional ESD	0.1538	-	-	0.1538
	Port of Portland	-	0.0701	-	0.0701
	Portland Community College	0.2828	-	0.3970	0.6798
	Sherwood School District	4.8123	_	3.8313	8.6436
	Tri-Met	4.0125	_	5.0515	-
	Tualatin Soil & Water District		0.0854		0.0854
	Tualatin Valley Fire & Rescue		1.9752	0.1415	2.1167
	Urban Road Maintenance		0.2456	-	0.2456
			0.2430		0.2450
			6 7720	4.0246	46.0570
	Total Tax Rate Assessed Value	5.2489	6.7738	4.8346	16.8573
	Assessed value	\$165,164			
88.12	Washington County	-	2.7198	0.0624	2.7822
ILROAD	City of Sherwood	-	3.0502	0.1281	3.1783
	Clean Water Services	-	-	-	-
	Metro	-	0.1854	0.3676	0.5530
	NW Regional ESD	0.1423	-	-	0.1423
	Port of Portland	-	0.0649	-	0.0649
	Portland Community College	0.2616	-	0.3673	0.6289
	Sherwood School District	4.4514	-	3.5440	7.9954
	Tri-Met	-	-	-	-
	Tualatin Soil & Water District	-	0.0790	-	0.0790
	Urban Renewal - Sherwood		1.1904		1.1904
	Total Tax Rate	4.8553	7.2897	4.4694	16.6144

ax Code	District	School	Government	Unlimited	Total
088.13	Washington County	-	2.8884	0.0674	2.9558
	Metro	-	0.1926	0.3974	0.5900
	NW Regional ESD	0.1538	-	-	0.1538
	Port of Portland	-	0.0701	-	0.0701
	Portland Community College	0.2828	-	0.3970	0.6798
	Sherwood School District	4.8123	-	3.8313	8.6436
	Tri-Met	-	-	-	-
	Tualatin Soil & Water District	-	0.0854	-	0.0854
	Tualatin Valley Fire & Rescue	-	1.9752	0.1415	2.1167
	Total Tax Rate	5.2489	5.2117	4.8346	15.2952
	Assessed Value	\$133,355,676			
088.14	Washington County	-	2.8884	0.0674	2.9558
	NW Regional ESD	0.1538	-	-	0.1538
	Port of Portland	-	0.0701	-	0.0701
	Portland Community College	0.2828	-	0.3970	0.6798
	Sherwood School District	4.8123	-	3.8313	8.6436
	Tri-Met	-	-	-	-
	Tualatin Soil & Water District	-	0.0854	-	0.0854
	Tualatin Valley Fire & Rescue	-	1.9752	0.1415	2.1167
	Total Tax Rate	5.2489	5.0191	4.4372	14.7052
	Assessed Value	\$45,774,773	· · · ·	·	
088.15	Washington County	-	2.8884	0.0674	2.9558
	City of Tualatin	-	2.2665	0.5914	2.8579
	Clean Water Services	-	-	-	-
	Metro	-	0.1926	0.3974	0.5900
	NW Regional ESD	0.1538	-	-	0.1538
	Port of Portland	-	0.0701	-	0.0701
	Portland Community College	0.2828	-	0.3970	0.6798
	Sherwood School District	4.8123	-	3.8313	8.6436
	Tri-Met	-	-	-	-
	Tualatin Soil & Water District	-	0.0854	-	0.0854
	Tualatin Valley Fire & Rescue		1.9752	0.1415	2.1167
	Total Tax Rate	5.2489	7.4782	5.4260	18.1531

ax Code	District	School	Government	Unlimited	Total
088.16	Washington County	-	2.8884	0.0674	2.9558
RAILROAD	City of Tualatin	-	2.2665	0.5914	2.8579
	Clean Water Services	-	-	-	-
	Metro	-	0.1926	0.3974	0.5900
	NW Regional ESD	0.1538	-	-	0.1538
	Port of Portland	-	0.0701	-	0.0701
	Portland Community College	0.2828	-	0.3970	0.6798
	Sherwood School District	4.8123	-	3.8313	8.6436
	Tri-Met	-	-	-	-
	Tualatin Soil & Water District	-	0.0854	-	0.0854
	Total Tax Rate	5.2489	5.5030	5.2845	16.0364
	Assessed Value	\$166,000	· · · ·	· · · · ·	
088.17	Washington County	-	2.8884	0.0674	2.9558
AILROAD	Clean Water Services	_	_	-	_
	Enhanced Sheriff Patrol	_	1.3165	-	1.3165
	Metro	-	0.1926	0.3974	0.5900
	NW Regional ESD	0.1538	_	-	0.1538
	Port of Portland	-	0.0701	-	0.0701
	Portland Community College	0.2828	_	0.3970	0.6798
	Sherwood School District	4.8123	_	3.8313	8.6436
	Tri-Met	-	_	-	-
	Tualatin Soil & Water District	-	0.0854	-	0.0854
	Urban Road Maintenance	_	0.2456	-	0.2456
					0.2150
	Total Tax Rate	5.2489	4.7986	4.6931	14.7406
	Assessed Value	\$198,000			
		+			
088.18	Washington County	-	2.7113	0.0674	2.7787
	City of Wilsonville	_	2.0673	-	2.0673
	Metro		0.1753	0.3974	0.5727
	NW Regional ESD	0.1373	-	-	0.1373
	Port of Portland	-	0.0575	-	0.0575
	Portland Community College	0.2606	-	0.3970	0.6576
	Sherwood School District	4.3438		3.8313	8.1751
	Tri-Met	-		-	-
	Tualatin Soil & Water District	_	0.0787	-	0.0787
	Tualatin Valley Fire & Rescue		1.6997	0.1415	1.8412
	Urban Renewal - Wilsonville	-	1.4497	-	1.4497
			1.4457		-1.4497
	Total Tax Rate	4.7417	8.2395	4.8346	17.8158
		4./41/	0.2355	4.0340	17.0138

ax Code	District	School	Government	Unlimited	Total
088.20	Washington County	-	2.7198	0.0624	2.7822
	City of Sherwood	-	3.0502	0.1281	3.1783
	Clean Water Services	-	-	-	-
	Metro	-	0.1854	0.3676	0.5530
	NW Regional ESD	0.1423	-	-	0.1423
	Port of Portland	-	0.0649	-	0.0649
	Portland Community College	0.2616	-	0.3673	0.6289
	Sherwood School District	4.4514	-	3.5440	7.9954
	Tri-Met	-	-	-	-
	Tualatin Soil & Water District	-	0.0790	-	0.0790
	Tualatin Valley Fire & Rescue	-	1.8608	0.1309	1.9917
	Urban Renewal - Sherwood		1.3154		1.3154
	Total Tax Rate	4.8553	9.2755	4.6003	18.7311
	Assessed Value	\$3,903,590			
088.21	Washington County	-	2.7198	0.0624	2.7822
	City of Sherwood	-	3.0502	0.1281	3.1783
	NW Regional ESD	0.1423	-	-	0.1423
	Port of Portland	-	0.0649	-	0.0649
	Portland Community College	0.2616	-	0.3673	0.6289
	Sherwood School District	4.4514		3.5440	7.9954
	Tri-Met	-	<u> </u>	-	-
	Tualatin Soil & Water District		0.0790	_	0.0790
	Tualatin Valley Fire & Rescue		1.8608	0.1309	1.9917
	Urban Renewal - Sherwood	-	1.2784	-	1.2784
			1.2764		1.2704
	Total Tax Rate	4.8553	9.0531	4.2327	18.1411
	Assessed Value	\$1,510,794			
088.22	Washington County	-	2.7198	0.0624	2.7822
	City of Sherwood	-	3.0502	0.1281	3.1783
	NW Regional ESD	0.1423	-	-	0.1423
	Port of Portland	-	0.0649	-	0.0649
	Portland Community College	0.2616	-	0.3673	0.6289
	Sherwood School District	4.4514	-	3.5440	7.9954
	Tualatin Soil & Water District	-	0.0790	-	0.0790
	Tualatin Valley Fire & Rescue		1.8608	0.1309	1.9917
	Urban Renewal - Sherwood	-	1.2784	-	1.2784
	Total Tax Rate	4.8553	9.0531	4.2327	18.1411

x Code	District	School	Government	Unlimited	Total
088.25	Washington County	-	2.7198	0.0624	2.7822
	City of Sherwood	-	3.0502	0.1281	3.1783
	Metro	-	0.1854	0.3676	0.5530
	NW Regional ESD	0.1423	-	-	0.1423
	Port of Portland	-	0.0649	-	0.0649
	Portland Community College	0.2616	-	0.3673	0.6289
	Sherwood School District	4.4514	-	3.5440	7.9954
	Tri-Met	-	-	-	-
	Tualatin Soil & Water District	-	0.0790	-	0.0790
	Tualatin Valley Fire & Rescue	-	1.8608	0.1309	1.9917
	Urban Renewal - Sherwood	-	1.3154	-	1.3154
	Total Tax Rate	4.8553	9.2755	4.6003	18.7311
	Assessed Value	\$1,069,701			
		1			
88.26	Washington County	-	2.7198	0.0624	2.7822
	City of Sherwood	-	3.0502	0.1281	3.1783
	NW Regional ESD	0.1423	-	-	0.1423
	Port of Portland	-	0.0649	-	0.0649
	Portland Community College	0.2616	-	0.3673	0.6289
	Sherwood School District	4.4514	-	3.5440	7.9954
	Tri-Met	-	-	-	-
	Tualatin Soil & Water District	-	0.0790	-	0.0790
	Tualatin Valley Fire & Rescue	-	1.8608	0.1309	1.9917
	Urban Renewal - Sherwood	-	1.2784	-	1.2784
	Total Tax Rate	4.8553	9.0531	4.2327	18.1411
I	Assessed Value	\$278,700		l.	
88.28	Washington County	-	2.8884	0.0674	2.9558
	City of Tualatin	-	2.2665	0.5914	2.8579
	Metro	-	0.1926	0.3974	0.5900
	NW Regional ESD	0.1538	-	-	0.1538
	Port of Portland	-	0.0701	-	0.0701
	Portland Community College	0.2828	-	0.3970	0.6798
	Sherwood School District	4.8123	-	3.8313	8.6436
	Tri-Met	-	-	-	-
	Tualatin Soil & Water District	-	0.0854	-	0.0854
	Tualatin Valley Fire & Rescue	-	1.9752	0.1415	2.1167
	Total Tax Rate	5.2489	7.4782	5.4260	18.1531

ax Code	District	School	Government	Unlimited	Total
088.29	Washington County	-	2.8884	0.0674	2.9558
	Clean Water Services	-	-	-	-
	Metro	-	0.1926	0.3974	0.5900
	NW Regional ESD	0.1538	-	-	0.1538
	Port of Portland	-	0.0701	-	0.0701
	Portland Community College	0.2828	-	0.3970	0.6798
	Sherwood School District	4.8123	-	3.8313	8.6436
	Tri-Met	-	-	-	-
	Tualatin Soil & Water District	-	0.0854	-	0.0854
	Tualatin Valley Fire & Rescue	-	1.9752	0.1415	2.1167
	Total Tax Rate	5.2489	5.2117	4.8346	15.2952
I	Assessed Value	\$135,820			
088.30	Washington County	-	2.7198	0.0624	2.7822
	City of Sherwood	-	3.0502	0.1281	3.1783
	Clean Water Services	_	_	-	_
	Metro	_	0.1854	0.3676	0.5530
	NW Regional ESD	0.1423	_	-	0.1423
	Port of Portland	_	0.0649	-	0.0649
	Portland Community College	0.2616	_	0.3673	0.6289
	Sherwood School District	4.4514	_	3.5440	7.9954
	Tri-Met	_	_	-	_
	Tualatin Soil & Water District	_	0.0790	-	0.0790
	Tualatin Valley Fire & Rescue	_	1.8608	0.1309	1.9917
	Urban Renewal - Sherwood	-	1.3154	-	1.3154
	Total Tax Rate	4.8553	9.2755	4.6003	18.7311
I	Assessed Value	\$466,572,923		l	
88.31	Washington County	-	2.7198	0.0624	2.7822
ILROAD	City of Sherwood	-	3.0502	0.1281	3.1783
	Clean Water Services	-	-	-	-
	Metro	-	0.1854	0.3676	0.5530
	NW Regional ESD	0.1423	-	-	0.1423
	Port of Portland	-	0.0649	-	0.0649
	Portland Community College	0.2616	-	0.3673	0.6289
	Sherwood School District	4.4514	-	3.5440	7.9954
	Tri-Met	-	-	-	-
	Tualatin Soil & Water District	-	0.0790	-	0.0790
	Urban Renewal - Sherwood	-	1.1904	-	1.1904
	Total Tax Rate	4.8553	7.2897	4.4694	16.6144

ax Code	District	School	Government	Unlimited	Total
088.32	Washington County	-	2.7198	0.0624	2.7822
	City of Sherwood	-	3.0502	0.1281	3.1783
	Clean Water Services	-	-	-	-
	Metro	-	0.1854	0.3676	0.5530
	NW Regional ESD	0.1423	-	-	0.1423
	Port of Portland	-	0.0649	-	0.0649
	Portland Community College	0.2616	-	0.3673	0.6289
	Sherwood School District	4.4514	-	3.5440	7.9954
	Tualatin Soil & Water District	-	0.0790	-	0.0790
	Tualatin Valley Fire & Rescue	-	1.8608	0.1309	1.9917
	Urban Renewal - Sherwood	-	1.3154	-	1.3154
		4.0550	0.0755	4 6000	40 7044
	Total Tax Rate	4.8553	9.2755	4.6003	18.7311
	Assessed Value	\$380,000			
000 22	Washington County	_	2 7109	0.0634	2 2022
088.33	Washington County	-	2.7198		2.7822
	City of Sherwood	-	3.0502	0.1281	3.1783
	Clean Water Services	-	-	-	-
	NW Regional ESD Port of Portland	0.1423	-		0.1423
			0.0649		0.0649
	Portland Community College	0.2616	-		0.6289
	Sherwood School District	4.4514	-		7.9954
	Tualatin Soil & Water District	-	0.0790		0.0790
	Tualatin Valley Fire & Rescue	-	1.8608		1.9917
	Urban Renewal - Sherwood	-	1.2784	-	1.2784
	Total Tax Rate	4.8553	9.0531	4.2327	18.1411
	Assessed Value	\$599,000	<u> I </u>		
				0.1281 - 0.3676 0.3673 3.5440 - 0.1309 0.0624 0.1281 0.0624 0.1281 0.3673 3.5440 0.3673 3.5440 0.1309 0.1309	
099.34	Washington County		2 7112	0.0074	2 7707
000.34	Washington County City of Wilsonville	-	2.7113 2.0673		2.7787 2.0673
		-			
	Metro NW Regional ESD		0.1753		0.5727 0.1373
	Port of Portland	0.1373	0.0575		0.0575
	Portland Community College	0.2606	-		0.6576
	Sherwood School District	4.3438			8.1751
				5.0315	
	Tri-Met	-	-	-	-
	Tualatin Soil & Water District	-	0.0787	-	0.0787
	Tualatin Valley Fire & Rescue Urban Renewal - Wilsonville	-	1.6997 1.4497		1.8412 1.4497
			1.4497		1.4497
	Total Tay Pata	A 7417	0.0005	1 9246	17 01 50
	Total Tax Rate	4.7417	8.2395	4.8346	17.8158

x Code	District	School	Government	Unlimited	Total
088.35	Washington County	-	2.7113	0.0674	2.7787
	City of Wilsonville	-	2.0673	-	2.0673
	Metro	-	0.1753	0.3974	0.5727
	NW Regional ESD	0.1373	-	-	0.1373
	Port of Portland	-	0.0575	-	0.0575
	Portland Community College	0.2606	-	0.3970	0.6576
	Sherwood School District	4.3438	-	3.8313	8.1751
	Tualatin Soil & Water District	-	0.0787	-	0.0787
	Tualatin Valley Fire & Rescue	-	1.6997	0.1415	1.8412
	Urban Renewal - Wilsonville	-	1.4497	-	1.4497
	Takal Tau Daka	4 7447	8.2395	4.8346	17.0150
	Total Tax Rate Assessed Value	4.7417	8.2395	4.8340	17.8158
	Assessed value	\$1,000			
88.38	Washington County	-	2.7113	0.0674	2.7787
	City of Wilsonville	-	2.0673	-	2.0673
	Clackamas ESD	0.3006	_	-	0.3006
	Metro	-	0.1753	0.3974	0.5727
	Port of Portland	-	0.0575	-	0.0575
	Portland Community College	0.2606	-	0.3970	0.6576
	Sherwood School District	4.3438	_	3.8313	8.1751
	Tualatin Soil & Water District	-	0.0787	_	0.0787
	Tualatin Valley Fire & Rescue	_	1.6997	0.1415	1.8412
	Urban Renewal - Wilsonville	_	1.5013	-	1.5013
	T		0.0044	4.0246	40.0007
	Total Tax Rate	4.9050	8.2911	4.8346	18.0307
	Assessed Value	\$28,571,562			
88.39	Washington County	-	2.8884	0.0674	2.9558
·	NW Regional ESD	0.1538	-	-	0.1538
	Port of Portland	-	0.0701	-	0.0701
	Portland Community College	0.2828	-	0.3970	0.6798
	Sherwood School District	4.8123	_	3.8313	8.6436
	Tualatin Soil & Water District	-	0.0854	-	0.0854
	Tualatin Valley Fire & Rescue	-	1.9752	0.1415	2.1167
				4 1070	
	Total Tax Rate	5.2489	5.0191	4.4372	14.7052

ax Code	District	School	Government	Unlimited	Total
088.40	Washington County	-	2.7113	0.0674	2.7787
	City of Wilsonville	-	2.0673	-	2.0673
	Metro	-	0.1753	0.3974	0.5727
	NW Regional ESD	0.1373	-	-	0.1373
	Port of Portland	-	0.0575	-	0.0575
	Portland Community College	0.2606	-	0.3970	0.6576
	Sherwood School District	4.3438	-	3.8313	8.1751
	Tualatin Soil & Water District	-	0.0787	-	0.0787
	Tualatin Valley Fire & Rescue	-	1.6997	0.1415	1.8412
	Urban Renewal - Wilsonville	-	1.4497	-	1.4497
	Total Tax Rate	4.7417	8.2395	4.8346	17.8158
	Assessed Value	\$108,669,694			
088.43	Washington County	<u> </u>	2.8884	0.0674	2.9558
	Metro	_	0.1926	0.3974	0.5900
	NW Regional ESD	0.1538	-	-	0.1538
	Port of Portland	_	0.0701	-	0.0701
	Portland Community College	0.2828	_	0.3970	0.6798
	Sherwood School District	4.8123	_	3.8313	8.6436
	Tualatin Soil & Water District	-	0.0854	-	0.0854
	Tualatin Valley Fire & Rescue	-	1.9752	0.1415	2.1167
	Total Tax Rate	5.2489	5.2117	4.8346	15.2952
	Assessed Value	\$4,670,306	5,211,	10010	1012002
		<i>+ y - <i>y - y - y - y - <i>y - y - y - y - y - y - <i>y - y - y - y - <i>y - y - <i>y - y - y - y - y - y - <i>y - y - <i>y - y - y - <i>y - y - y - <i>y - y - <i>y - <i>y - y - y - <i>y - y - <i>y - y - y - <i>y - y - y - y - y - <i>y - y - y - y - <i>y - y- y</i></i></i></i></i></i></i></i></i></i></i></i></i></i></i></i></i></i></i></i>			
088.44	Washington County	-	2.7113	0.0674	2.7787
	City of Wilsonville	-	2.0673	-	2.0673
	Metro	-	0.1753	0.3974	0.5727
	NW Regional ESD	0.1373	-	-	0.1373
	Port of Portland	-	0.0575	-	0.0575
	Portland Community College	0.2606	-	0.3970	0.6576
	Sherwood School District	4.3438	-	3.8313	8.1751
	Tri-Met	-	-	-	-
	Tualatin Soil & Water District	-	0.0787	-	0.0787
	Tualatin Valley Fire & Rescue	-	1.6997	0.1415	1.8412
	Urban Renewal - Wilsonville	-	1.4497	-	1.4497
	Total Tax Rate	4.7417	8.2395	4.8346	17.8158

x Code	District	School	Government	Unlimited	Total
00.45	Westington County		2.7113	0.0674	2 7707
088.45	Washington County	-		0.0674	2.7787
	City of Wilsonville	-	2.0673	-	2.0673
	Metro	-	0.1753	0.3974	0.5727
	NW Regional ESD	0.1373	-	-	0.1373
	Port of Portland	-	0.0575	-	0.0575
	Portland Community College	0.2606	-	0.3970	0.6576
	Sherwood School District	4.3438	-	3.8313	8.1751
	Tualatin Soil & Water District	-	0.0787	-	0.0787
	Tualatin Valley Fire & Rescue	-	1.6997	0.1415	1.8412
	Urban Renewal - Wilsonville	-	1.4497	-	1.4497
	Total Tax Rate	4.7417	8.2395	4.8346	17.8158
	Assessed Value	\$1,500,290	-11	I	
)88.46	Washington County	-	2.7113	0.0674	2.7787
	City of Wilsonville	-	2.0673	-	2.0673
	NW Regional ESD	0.1373	-	-	0.1373
	Port of Portland	-	0.0575	-	0.0575
	Portland Community College	0.2606	-	0.3970	0.6576
	Sherwood School District	4.3438	-	3.8313	8.1751
	Tualatin Soil & Water District	-	0.0787	-	0.0787
	Tualatin Valley Fire & Rescue	-	1.6997	0.1415	1.8412
	Urban Renewal - Wilsonville	-	1.4324	-	1.4324
	Total Tax Rate	4.7417	8.0469	4.4372	17.2258
	Assessed Value	\$106,000	0.0403	1.1372	17.2250
088.46					
01.01	Washington County		2.7113	0.0674	2.7787
	City of Wilsonville	-	2.0673	-	2.0673
	Metro	-	0.1753	0.3974	0.5727
	NW Regional ESD	0.1373	-	-	0.1373
	Port of Portland	-	0.0575	-	0.0575
	Portland Community College	0.2606	-	0.3970	0.6576
	Tualatin Soil & Water District	-	0.0787	-	0.0787
	Tualatin Valley Fire & Rescue	_	1.6997	0.1415	1.8412
	West Linn School District	5.3157	-	3.3312	8.6469
	Urban Renewal - Wilsonville	-	2.0339	-	2.0339
	Total Tax Rate	5.7136	8.8237	4.3345	18.8718

x Code	District	School	Government	Unlimited	Total			
101.02	Washington County	-	2.8884	0.0674	2.9558			
	Clackamas ESD	0.3687	-	-	0.3687			
	Metro	-	0.1926	0.3974	0.5900			
	Port of Portland	-	0.0701	-	0.0701			
	Portland Community College	0.2828	-	0.3970	0.6798			
	Tri-Met	-	-	-	-			
	Tualatin Soil & Water District	-	0.0854	-	0.0854			
	Tualatin Valley Fire & Rescue	-	1.9752	0.1415	2.1167			
	West Linn School District	6.3684		3.3312	9.6996			
	Total Tax Rate	7.0199	5.2117	4.3345	16.5661			
	Assessed Value	\$23,282,800						
01.03	Washington County	-	2.7113	0.0674	2.7787			
	City of Wilsonville	-	2.0673	-	2.0673			
	Clackamas ESD	0.3006	-	-	0.3006			
	Metro	-	0.1753	0.3974	0.5727			
	Port of Portland	-	0.0575	-	0.0575			
	Portland Community College	0.2606	-	0.3970	0.6576			
	Tualatin Soil & Water District	-	0.0787	-	0.0787			
	Tualatin Valley Fire & Rescue	-	1.6997	0.1415	1.8412			
	West Linn School District	5.3157	-	3.3312	8.6469			
	Urban Renewal - Wilsonville	-	2.0855	-	2.0855			
	Total Tax Rate	5.8769	8.8753	4.3345	19.0867			
	Total lax Rate 5.8769 8.8753 4.3345 19.0867 Assessed Value \$72,615,967							
01.04	Washington County	-	2.8884	0.0674	2.9558			
01.02	Clackamas ESD	0.3687	-	-	0.3687			
	Metro	-	0.1926	0.3974	0.5900			
	Port of Portland	-	0.0701	-	0.0701			
	Portland Community College	0.2828	-	0.3970	0.6798			
	Tualatin Soil & Water District	-	0.0854	-	0.0854			
	Tualatin Valley Fire & Rescue	-	1.9752	0.1415	2.1167			
	West Linn School District	6.3684	-	3.3312	9.6996			
	Total Tax Rate	7.0199	5.2117	4.3345	16.5661			

ax Code	District	School	Government	Unlimited	Total
101.05	Washington County	-	2.7113	0.0674	2.7787
	City of Wilsonville	-	2.0673	-	2.0673
	Clackamas ESD	0.3006	-	-	0.3006
	Metro	-	0.1753	0.3974	0.5727
	Port of Portland	-	0.0575	-	0.0575
	Portland Community College	0.2606	-	0.3970	0.6576
	Tri-Met	-	-	-	-
	Tualatin Soil & Water District	-	0.0787	-	0.0787
	Tualatin Valley Fire & Rescue	-	1.6997	0.1415	1.8412
	West Linn School District	5.3157	-	3.3312	8.6469
	Urban Renewal - Wilsonville	-	2.1399	-	2.1399
	Total Tax Rate	5.8769	8.9297	4.3345	19.1411
l	Assessed Value	\$174,171			
				1	
104.17	Washington County	-	2.8884	0.0674	2.9558
	City of Portland	-	4.4749	2.8381	7.3130
	Metro	-	0.1824	0.3570	0.5394
	Multnomah ESD	-	-	-	-
	Port of Portland	-	0.0627	-	0.0627
	Portland Community College	0.2489	-	0.3527	0.6016
	Portland School District	6.6281	-	2.1309	8.7590
	Tri-Met	-	-	-	-
	Tualatin Soil & Water District	-	0.0854	-	0.0854
	Urban Renewal - Portland	-	1.9486	0.2018	2.1504
	Total Tax Rate	6.8770	9.6424	5.9479	22.4673
	Assessed Value	\$872,314			
04.17					
104.18	Washington County	_	2.8884	0.0674	2.9558
	City of Portland	-	4.4749	2.8381	7.3130
	Metro	-	0.1824	0.3570	0.5394
	Multnomah ESD	-	-	-	-
	Port of Portland	-	0.0627	-	0.0627
	Portland Community College	0.2489	-	0.3527	0.6016
	Portland School District	6.6281	_	2.1309	8.7590
	Tri-Met	-	_	-	-
	Tualatin Soil & Water District	_	0.0854	-	0.0854
	Tualatin Valley Water District	-	-	_	-
	Urban Renewal - Portland	-	1.9486	0.2018	2.1504
	Total Tax Rate	6.8770	9.6424	5.9479	22.4673

ax Code	District	School	Government	Unlimited	Total
104.21	Washington County	-	2.8884	0.0674	2.9558
	Clean Water Services	-	-	-	-
	Enhanced Sheriff Patrol	-	1.3165	-	1.3165
	Metro	-	0.1926	0.3974	0.5900
	Multnomah ESD	-	_	-	_
	Port of Portland	_	0.0701	-	0.0701
	Portland Community College	0.2828	_	0.3970	0.6798
	Portland School District	7.2681	_	2.4017	9.6698
	Tri-Met	-	_	-	-
	Tualatin Hills Park & Recreation		1.3073	0.2863	1.5936
	Tualatin Soil & Water District	-	0.0854	-	0.0854
	Tualatin Valley Fire & Rescue		1.9752	0.1415	2.1167
	Urban Road Maintenance		0.2456	0.1415	0.2456
		-	0.2430	-	0.2450
	West Slope Water District	7 5500	- 0.0011	3.6913	10 2222
	Total Tax Rate Assessed Value	7.5509	8.0811	3.0913	19.3233
	Assessed value	\$136,525,217			
.04.24	Washington County	-	2.8202	0.0674	2.8876
	City of Beaverton	-	4.0977	0.1816	4.2793
	Clean Water Services	-	-	-	-
	Metro	-	0.1897	0.3974	0.5871
	Multnomah ESD	-	-	-	_
	Port of Portland	-	0.0680	-	0.0680
	Portland Community College	0.2743	_	0.3970	0.6713
	Portland School District	7.2681	_	2.4017	9.6698
	Tri-Met	-	_	-	-
	Tualatin Hills Park & Recreation		1.2672	0.2863	1.5535
	Tualatin Soil & Water District		0.0829	-	0.0829
	Tualatin Valley Fire & Rescue		1.9289	0.1415	2.0704
	Tualatin Valley Water District		-	-	-
				-	
	Urban Renewal - Beaverton	7.5424	0.2989	-	0.2989
	Total Tax Rate Assessed Value	\$166,340	10.7535	3.8729	22.1688
		<i>\(_\)</i>			
04.25	Washington County	-	2.8202	0.0674	2.8876
	City of Beaverton	-	4.0977	0.1816	4.2793
	Clean Water Services	-	-	-	-
	Metro	-	0.1897	0.3974	0.5871
	Multnomah ESD	-	-	-	-
	Port of Portland	-	0.0680	-	0.0680
	Portland Community College	0.2743	-	0.3970	0.6713
	Portland School District	7.2681	-	2.4017	9.6698
	Tri-Met	-	-	-	-
	Tualatin Hills Park & Recreation	-	1.2672	0.2863	1.5535
	Tualatin Soil & Water District	-	0.0829	-	0.0829
	Tualatin Valley Fire & Rescue	-	1.9289	0.1415	2.0704
	West Slope Water District	-	-	-	-
	Urban Renewal - Beaverton	-	0.2989	-	0.2989
	Total Tax Rate	7.5424	10.7535	3.8729	22.1688

ax Code	District	School	Government	Unlimited	Total			
47.00		1	2 000 4	0.0074	2.0550			
117.02	Washington County	-	2.8884	0.0674	2.9558			
	NW Regional ESD	0.1538	-	-	0.1538			
	Port of Portland	-	0.0701	- 0.3970	0.0701			
	Portland Community College Scappoose School District	0.2828	-	1.4182	0.6798			
	Tualatin Soil & Water District	4.5725	0.0854	1.4102	0.0854			
	Total Tax Rate	5.4091	3.0439	1.8826	10.3356			
	Assessed Value	\$7,718,926						
11.01	Washington County	-	2.8884	0.0674	2.9558			
	City of Gaston	-	6.6146	-	6.6146			
	Gaston Rural Fire District	-	1.7621	-	1.7621			
	Gaston School District	5.0494	-	1.9735	7.0229			
	NW Regional ESD	0.1538	-	-	0.1538			
	Port of Portland	-	0.0701	-	0.0701			
	Portland Community College	0.2828	-	0.3970	0.6798			
	Tualatin Soil & Water District	-	0.0854	-	0.0854			
	Total Tax Rate	5.4860	11.4206	2.4379	19.3445			
	Assessed Value \$40,610							
11.02	Washington County	-	2.8884	0.0674	2.9558			
	Forest Grove Rural Fire District	-	1.2766	-	1.2766			
	Gaston School District	5.0494	-	1.9735	7.0229			
	NW Regional ESD	0.1538	-	-	0.1538			
	Port of Portland	-	0.0701	-	0.0701			
	Portland Community College	0.2828	-	0.3970	0.6798			
	Tualatin Soil & Water District	-	0.0854	-	0.0854			
	Total Tax Rate	5.4860	4.3205	2.4379	12.2444			

x Code	District	School	Government	Unlimited	Total
511.03	Washington County	-	2.8884	0.0674	2.9558
	Gaston Rural Fire District	-	1.7621	-	1.7621
	Gaston School District	5.0494	-	1.9735	7.0229
	NW Regional ESD	0.1538	-	-	0.1538
	Port of Portland	-	0.0701	-	0.0701
	Portland Community College	0.2828	-	0.3970	0.6798
	Tualatin Soil & Water District	-	0.0854	-	0.0854
	Total Tax Rate	5.4860	4.8060	2.4379	12.7299
	Assessed Value	\$184,881,938			
		, , , , , , , , , , , , , , , , , , , ,			
			2 222 4	0.0074	0.0550
11.05	Washington County	-	2.8884	0.0674	2.9558
	Gaston Rural Fire District	-	1.7621		1.7621
	Gaston School District	5.0494	- -	1.9735	7.0229
	NW Regional ESD Port of Portland	0.1538		-	0.1538
		-	0.0701	-	0.0701
	Portland Community College Tualatin Soil & Water District	0.2828	0.0854	0.3970	0.6798
	Total Tax Rate	5.4860	4.8060	2.4379	12.7299
	Assessed Value	\$1,040,060	10000	211075	1217 233
11.06	Washington County		2.8884	0.0674	2.9558
	Gaston School District	5.0494	-	1.9735	7.0229
	NW Regional ESD	0.1538	_	-	0.1538
	Port of Portland	-	0.0701	-	0.0701
	Portland Community College	0.2828	-	0.3970	0.6798
	Tualatin Soil & Water District	-	0.0854	-	0.0854
	Total Tax Rate	5.4860	3.0439	2.4379	10.9678

x Code	District	School	Government	Unlimited	Total			
511.07	Washington County	-	2.8884	0.0674	2.9558			
	Gaston School District	5.0494	-	1.9735	7.0229			
	NW Regional ESD	0.1538	-	-	0.1538			
	Port of Portland	-	0.0701	-	0.0701			
	Portland Community College	0.2828	-	0.3970	0.6798			
	Tualatin Soil & Water District	-	0.0854	-	0.0854			
	Total Tax Rate	5.4860	3.0439	2.4379	10.9678			
l	Assessed Value	\$3,202,616						
11.08	Washington County	-	2.8884	0.0674	2.9558			
	Clean Water Services	-	-	-	-			
	Gaston Rural Fire District	-	1.7621	-	1.7621			
	Gaston School District	5.0494	-	1.9735	7.0229			
	NW Regional ESD	0.1538	-	-	0.1538			
	Port of Portland	-	0.0701	-	0.0701			
	Portland Community College	0.2828	-	0.3970	0.6798			
	Tualatin Soil & Water District	-	0.0854	-	0.0854			
	Total Tax Rate	5.4860	4.8060	2.4379	12.7299			
l	Total lax Rate 5.4860 4.8060 2.4379 12.7299 Assessed Value -							
11.09	Washington County	-	2.8884	0.0674	2.9558			
	City of Gaston	-	6.6146	-	6.6146			
	Clean Water Services	-	-	-	-			
	Gaston Rural Fire District	-	1.7621	-	1.7621			
	Gaston School District	5.0494	-	1.9735	7.0229			
	NW Regional ESD	0.1538	-	-				
	Port of Portland	-	0.0701	-	0.0701			
	Portland Community College Tualatin Soil & Water District	0.2828	- 0.0854	0.3970	0.6798			
				-	0.0034			
	Total Tax Rate	5.4860	11.4206	2.4379	19.3445			

City	Code Area	School (Operating)	General Gov (Operating)	Excluded From Limitation	Tax Rate Total
	001.03	5.4115	5.2117	3.2788	13.9020
	001.04	5.4115	5.0191	2.8814	13.3120
	001.06	5.4115	5.0191	2.8814	13.3120
	001.07	5.4115	6.5812	2.8814	14.8741
Hillsboro	001.12	5.2020	8.8325	3.1373	17.1718
	001.13	5.4115	6.7738	3.2788	15.4641
	001.15	5.4115	6.7738	3.2788	15.4641
Hillsboro	001.16	5.2020	8.6399	2.7399	16.5818
Hillsboro	001.17	5.2020	8.8325	3.1373	17.1718
Hillsboro	001.19	5.2020	8.8325	3.1373	17.1718
	001.20	5.4115	5.2117	3.2788	13.9020
	001.23	5.4115	5.0191	2.8814	13.3120
	001.24	5.4115	5.0191	2.8814	13.3120
	001.25	5.4115	5.0191	2.8814	13.3120
	001.26	5.4115	3.0439	2.7399	11.1953
	001.27	5.4115	6.7738	3.2788	15.4641
	001.28	5.4115	6.7738	3.2788	15.4641
Hillsboro	001.34	5.2020	10.1398	3.4236	18.7654
	001.36	5.4115	8.0811	3.5651	17.0577
	001.37	5.4115	8.0811	3.5651	17.0577
Hillsboro	001.38	5.2020	9.0781	3.1373	17.4174
Hillsboro	001.39	5.2020	10.1398	3.4236	18.7654
	001.41	5.4115	3.0439	2.7399	11.1953
	001.44	5.4115	5.0191	2.8814	13.3120
North Plains	001.49	4.5055	8.0963	2.8814	15.4832
North Plains	001.50	4.5055	8.0963	2.8814	15.4832
Hillsboro	001.53	5.2020	8.8325	3.1373	17.1718
North Plains	001.54	4.5055	8.0963	2.8814	15.4832
Hillsboro	001.58	5.2020	8.8325	3.1373	17.1718

City	Code Area	School (Operating)	General Gov (Operating)	Excluded From Limitation	Tax Rate Total
Hillsboro	001.61	5.2020	8.8325	3.1373	17.1718
Hillsboro	007.01	5.2020	8.8325	3.1373	17.1718
	007.02	5.4115	3.6603	2.7399	11.8117
	007.03	5.4115	4.3205	2.7399	12.4719
	007.04	5.4115	4.3205	2.7399	12.4719
	007.05	5.4115	4.8060	2.7399	12.9574
	007.10	5.4115	3.2365	3.1373	11.7853
	007.11	5.4115	5.4150	3.1373	13.9638
	007.12	5.4115	5.0191	2.8814	13.3120
	007.13	5.4115	5.0970	3.1937	13.7022
	007.16	5.4115	6.7738	3.2788	15.4641
	007.17	5.4115	6.5812	2.8814	14.8741
	007.18	5.4115	3.8529	3.1373	12.4017
Cornelius	007.19	5.4040	7.7146	3.1373	16.2559
	007.20	5.4115	5.2117	3.2788	13.9020
	007.21	5.4115	5.2117	3.2788	13.9020
	007.22	5.4115	5.0191	2.8814	13.3120
	007.23	5.4115	3.8529	3.1373	12.4017
	007.25	5.4115	3.6603	2.7399	11.8117
Cornelius	007.26	5.4040	7.5220	2.7399	15.6659
	007.27	5.4115	5.0191	2.8814	13.3120
Cornelius	007.28	5.4040	7.5220	2.7399	15.6659
Cornelius	007.29	5.4040	7.7146	3.1373	16.2559
Hillsboro	007.30	5.2020	8.8325	3.1373	17.1718
Hillsboro	007.31	5.2020	8.6399	2.7399	16.5818
	007.32	5.4115	6.7738	3.2788	15.4641
	007.33	5.4115	6.5812	2.8814	14.8741
Hillsboro	007.34	5.2020	8.6399	2.7399	16.5818
Hillsboro	007.42	5.2020	8.8325	3.1373	17.1718

City	Code Area	School (Operating)	General Gov (Operating)	Excluded From Limitation	Tax Rate Total
	007.44	5.4115	5.2117	3.2788	13.9020
Hillsboro	007.45	5.2020	8.8325	3.1373	17.1718
	007.46	5.4115	5.2117	3.2788	13.9020
	007.47	5.4115	5.0191	2.8814	13.3120
	007.48	5.4115	5.0191	2.8814	13.3120
Hillsboro	007.49	5.2020	8.8325	3.1373	17.1718
Hillsboro	007.50	5.2020	8.6399	2.7399	16.5818
Cornelius	007.52	5.4040	9.6898	3.2788	18.3726
Hillsboro	007.53	5.2020	8.6399	2.7399	16.5818
	007.55	5.4115	5.4150	3.1373	13.9638
Cornelius	007.56	5.4040	7.7146	3.1373	16.2559
Cornelius	007.57	5.4040	7.7146	3.1373	16.2559
Banks	013.06	5.2520	9.6168	2.7729	17.6417
	013.07	5.4518	5.0970	2.7729	13.3217
Banks	013.08	5.2520	9.6168	2.7729	17.6417
Banks	013.09	5.2520	9.6168	2.7729	17.6417
	013.10	5.4518	3.0439	2.3191	10.8148
	013.11	5.4518	3.0439	2.3191	10.8148
	013.12	5.4518	4.3205	2.3191	12.0914
	013.13	5.4518	5.0191	2.4606	12.9315
	013.14	5.4518	5.0970	2.7729	13.3217
	013.15	5.4518	5.0970	2.7729	13.3217
	013.16	5.4518	4.3205	2.3191	12.0914
	013.17	5.4518	3.6603	2.3191	11.4312
Banks	013.19	5.2520	9.6168	2.7729	17.6417
Banks	013.20	5.2520	7.5637	2.3191	15.1348
	013.21	5.4518	4.3205	2.3191	12.0914
Banks	013.25	5.2520	9.6168	2.7729	17.6417
	015.01	5.3508	3.0439	3.0671	11.4618

City	Code Area	School (Operating)	General Gov (Operating)	Excluded From Limitation	Tax Rate Total
	015.02	5.3508	3.0439	3.0671	11.4618
	015.03	5.3508	4.3205	3.0671	12.7384
	015.04	5.3508	3.8529	3.4645	12.6682
	015.05	5.3508	3.6603	3.0671	12.0782
	015.06	5.3508	4.8060	3.0671	13.2239
	015.07	5.3508	5.0970	3.5209	13.9687
Cornelius	015.08	5.3126	7.5622	3.0576	15.9324
	015.09	5.3508	6.0752	3.4645	14.8905
	015.10	5.3508	4.5131	3.4645	13.3284
	015.11	5.3508	5.4150	3.4645	14.2303
Cornelius	015.12	5.3126	7.7548	3.4550	16.5224
Forest Grove	015.13	5.2357	8.7423	3.0392	17.0172
	015.14	5.3508	5.8826	3.0671	14.3005
	015.15	5.3508	4.5131	3.4645	13.3284
	015.16	5.3508	5.2224	3.0671	13.6403
	015.17	5.3508	4.5131	3.4645	13.3284
Forest Grove	015.18	5.2357	8.9349	3.4366	17.6072
Forest Grove	015.19	5.2357	8.9349	3.4366	17.6072
	015.20	5.3508	6.0752	3.4645	14.8905
	015.21	5.3508	5.8826	3.0671	14.3005
Forest Grove	015.22	5.2357	8.9349	3.4366	17.6072
	015.23	5.3508	3.6603	3.0671	12.0782
Forest Grove	015.24	5.2357	8.7423	3.0392	17.0172
Forest Grove	015.25	5.2357	8.7423	3.0392	17.0172
	015.26	5.3508	4.8060	3.0671	13.2239
	015.27	5.3508	4.3205	3.0671	12.7384
	015.28	5.3508	3.8529	3.4645	12.6682
Cornelius	015.29	5.3126	7.7548	3.4550	16.5224
	015.31	5.3508	4.3205	3.0671	12.7384

City	Code Area	School (Operating)	General Gov (Operating)	Excluded From Limitation	Tax Rate Total
Forest Grove	015.33	5.2357	8.9349	3.4366	17.6072
Cornelius	015.38	5.3126	7.7548	3.4550	16.5224
Rivergrove	017.01	5.1222	6.8517	3.0310	15.0049
Tualatin	017.02	5.1222	9.1182	3.6224	17.8628
Tualatin	017.03	5.1222	9.1182	3.6224	17.8628
Rivergrove	017.04	5.1222	6.8517	3.0310	15.0049
	017.05	5.1222	8.4138	3.0310	16.5670
	017.06	5.1222	8.4138	3.0310	16.5670
Lake Oswego	017.07	4.8190	10.2824	2.9963	18.0977
Tigard	023.02	6.3205	8.0175	2.7373	17.0753
	023.04	6.4258	5.1091	2.4067	13.9416
Tualatin	023.05	6.4258	5.5930	3.2540	15.2728
	023.06	6.4258	5.1091	2.4067	13.9416
Tigard	023.08	6.3205	8.0175	2.7373	17.0753
	023.11	6.4258	8.1711	3.0904	17.6873
Tigard	023.12	6.3205	8.2101	3.1347	17.6653
Tigard	023.13	6.3205	8.2101	3.1347	17.6653
	023.14	6.4258	5.3017	2.8041	14.5316
	023.16	6.4258	5.3017	2.8041	14.5316
	023.17	6.4258	5.3017	2.8041	14.5316
Tigard	023.18	6.3205	8.0175	2.7373	17.0753
Tualatin	023.19	6.4258	7.5682	3.3955	17.3895
	023.23	6.4258	6.8638	2.8041	16.0937
	023.24	6.4258	6.8638	2.8041	16.0937
Tualatin	023.25	6.4258	7.5682	3.3955	17.3895
Portland	023.60	6.3919	8.7716	5.6178	20.7813
Beaverton	023.61	6.4126	9.5409	2.9857	18.9392
	023.64	6.4258	6.8638	2.8041	16.0937
Tigard	023.66	6.3205	8.2101	3.1347	17.6653

City	Code Area	School (Operating)	General Gov (Operating)	Excluded From Limitation	Tax Rate Total
Tigard	023.71	6.4258	5.3017	2.8041	14.5316
Tigard	023.73	6.3205	8.2101	3.1347	17.6653
Tigard	023.74	6.3205	8.2101	3.1347	17.6653
Tigard	023.75	6.3205	8.2101	3.1347	17.6653
Tualatin	023.76	6.4258	7.5682	3.3955	17.3895
	023.78	6.4258	6.8638	2.8041	16.0937
Tigard	023.79	6.3205	9.7722	3.1347	19.2274
Tigard	023.80	6.3205	8.2101	3.1347	17.6653
Tigard	023.81	6.3205	8.2101	3.1347	17.6653
Tigard	023.82	6.3205	8.2101	3.1347	17.6653
Tigard	023.83	6.3205	6.2349	2.9932	15.5486
King City	023.86	6.4258	7.4578	2.8041	16.6877
Durham	023.87	6.4258	5.7944	2.8041	15.0243
Tigard	023.89	6.3205	8.4557	3.1347	17.9109
	023.90	6.4258	4.8886	2.6626	13.9770
King City	023.92	6.4258	7.4578	2.8041	16.6877
Tigard	023.93	6.3205	8.2101	3.1347	17.6653
King City	023.94	6.4258	7.2421	2.8041	16.4720
	029.02	5.4115	5.0191	2.8814	13.3120
	029.04	5.4115	5.2117	3.2788	13.9020
	029.05	5.4115	5.0191	2.8814	13.3120
	029.06	5.4115	5.0191	2.8814	13.3120
Hillsboro	029.07	5.2020	10.3946	3.1373	18.7339
	029.09	5.4115	5.0191	2.8814	13.3120
Hillsboro	029.10	5.2020	8.8325	3.1373	17.1718
Hillsboro	029.12	5.2020	8.6399	2.7399	16.5818
Hillsboro	029.13	5.2020	8.8325	3.1373	17.1718
Hillsboro	029.14	5.2020	8.8325	3.1373	17.1718
	029.15	5.4115	5.2117	3.2788	13.9020

City	Code Area	School (Operating)	General Gov (Operating)	Excluded From Limitation	Tax Rate Total
	029.17	5.4115	6.7738	3.2788	15.4641
	029.20	5.4115	6.7738	3.2788	15.4641
	029.21	5.4115	5.2117	3.2788	13.9020
	029.24	5.4115	3.2365	3.1373	11.7853
	029.26	5.4115	6.7738	3.2788	15.4641
Hillsboro	029.28	5.2020	10.8077	3.2788	19.2885
	029.29	5.4115	8.0811	3.5651	17.0577
Hillsboro	029.32	5.2020	8.8325	3.1373	17.1718
	039.02	5.4115	5.0191	2.8814	13.3120
	039.03	5.4115	5.0191	2.8814	13.3120
	039.04	5.4115	5.2117	3.2788	13.9020
Beaverton	039.05	5.3983	9.4509	3.4604	18.3096
	039.06	5.4115	5.0191	2.8814	13.3120
	039.07	5.4115	5.2117	3.2788	13.9020
	039.08	5.4115	5.0191	2.8814	13.3120
	039.09	5.4115	5.0191	2.8814	13.3120
	039.12	5.4115	6.5190	3.5651	15.4956
	039.13	5.4115	5.5079	2.8814	13.8008
	039.14	5.4115	6.5190	3.5651	15.4956
	039.15	5.4115	6.3264	3.1677	14.9056
	046.01	5.2411	3.0439	0.9360	9.2210
	046.05	5.2411	5.0191	1.0775	11.3377
	046.06	5.2411	5.0191	1.0775	11.3377
	049.03	5.4487	3.0439	2.0330	10.5256
	049.05	5.4487	3.0439	2.0330	10.5256
	049.06	5.4487	5.0970	2.4868	13.0325
	050.93	5.1296	9.3311	3.3723	17.8330
Tigard	050.94	5.1227	9.2717	3.4166	17.8110
	051.01	8.0085	6.7634	3.4050	18.1769

City	Code Area	School (Operating)	General Gov (Operating)	Excluded From Limitation	Tax Rate Total
	051.02	5.1296	8.0134	3.0860	16.2290
	051.04	5.1296	8.0134	3.0860	16.2290
	051.05	5.1296	8.0134	3.0860	16.2290
	051.06	5.1296	9.3207	3.3723	17.8226
	051.08	5.1296	8.0134	3.0860	16.2290
Tigard	051.34	5.1227	9.2717	3.4166	17.8110
Tigard	051.36	5.1227	9.0791	3.0192	17.2210
	051.41	5.1296	7.7690	3.3723	16.2709
	051.42	5.1296	7.7690	3.3723	16.2709
Tigard	051.44	5.1227	9.2717	3.4166	17.8110
Hillsboro	051.47	5.1145	11.1954	3.2308	19.5407
	051.50	5.1296	9.3311	3.3723	17.8330
Beaverton	051.51	4.9717	12.1571	3.5497	20.6785
	051.52	5.1296	7.7690	3.3723	16.2709
	051.54	5.1296	6.4617	3.0860	14.6773
	051.56	5.1296	6.4617	3.0860	14.6773
	051.57	5.1296	7.7690	3.3723	16.2709
Beaverton	051.58	4.9717	12.1571	3.5497	20.6785
Beaverton	051.59	4.9717	11.9645	3.1523	20.0885
Beaverton	051.60	4.9717	10.8498	3.2634	19.0849
Beaverton	051.61	4.9717	10.8498	3.2634	19.0849
Beaverton	051.62	4.9717	12.1571	3.5497	20.6785
	051.63	5.1296	7.7690	3.3723	16.2709
	051.64	5.1296	9.3311	3.3723	17.8330
Hillsboro	051.69	5.1145	9.8881	2.9445	17.9471
	051.71	5.1296	9.3311	3.3723	17.8330
Tigard	051.73	5.1227	9.2717	3.4166	17.8110
	051.76	5.1296	6.4617	3.0860	14.6773
	051.78	5.1296	8.0238	3.0860	16.2394

City	Code Area	School (Operating)	General Gov (Operating)	Excluded From Limitation	Tax Rate Total
Hillsboro	051.81	5.1145	9.8881	2.9445	17.9471
Beaverton	051.82	4.9717	10.8498	4.1743	19.9958
	051.83	5.1296	6.4617	3.9969	15.5882
Beaverton	051.84	4.9717	10.8498	4.1743	19.9958
Tigard	051.85	5.1227	9.2717	3.4166	17.8110
Beaverton	051.90	4.9717	12.1571	3.5497	20.6785
Beaverton	051.91	4.9717	12.1571	3.5497	20.6785
Beaverton	051.92	4.9717	12.1571	3.5497	20.6785
Beaverton	051.93	4.9717	10.1819	3.4082	18.5618
	052.00	5.1296	7.3559	3.2308	15.7163
	052.01	5.1296	7.3559	3.2308	15.7163
	052.13	5.1296	6.4617	3.0860	14.6773
	052.18	5.1296	8.0238	3.0860	16.2394
Beaverton	052.26	4.9717	12.1571	3.5497	20.6785
Portland	052.28	5.0957	9.9316	5.8997	20.9270
Tigard	052.31	5.1227	7.2965	3.2751	15.6943
Portland	052.35	5.0957	11.2389	6.1860	22.5206
Portland	052.36	5.0957	11.2389	6.1860	22.5206
Portland	052.40	5.0957	9.9316	5.8997	20.9270
Beaverton	052.43	4.9717	12.1571	3.5497	20.6785
	052.44	5.1296	7.5764	2.9749	15.6809
	052.45	5.1296	6.2691	2.6886	14.0873
	052.46	5.1296	6.2691	2.6886	14.0873
	052.48	5.1296	6.2691	2.6886	14.0873
	052.54	5.1296	10.5811	3.3723	19.0830
	052.55	5.1296	9.2738	3.0860	17.4894
	052.56	5.1296	8.8264	2.9749	16.9309
	052.57	5.1296	7.5191	2.6886	15.3373
	052.58	5.1296	7.5191	2.6886	15.3373

City	Code Area	School (Operating)	General Gov (Operating)	Excluded From Limitation	Tax Rate Total
	052.66	5.1296	10.3885	2.9749	18.4930
Beaverton	052.71	4.9717	10.8498	3.2634	19.0849
Beaverton	052.72	4.9717	10.8498	4.1743	19.9958
Beaverton	052.73	4.9717	10.8498	3.2634	19.0849
Beaverton	052.75	4.9717	12.1571	3.5497	20.6785
Beaverton	052.76	4.9717	12.1571	4.4606	21.5894
Beaverton	052.77	4.9717	10.8498	4.1743	19.9958
	052.78	5.1296	9.1385	2.9749	17.2430
	058.02	5.4115	3.6603	2.7399	11.8117
	058.03	5.4115	5.0191	2.8814	13.3120
	058.04	5.4115	4.8060	2.7399	12.9574
	058.05	5.4115	5.0191	2.8814	13.3120
Hillsboro	058.06	5.2020	8.8325	3.1373	17.1718
	058.07	5.4115	3.6603	2.7399	11.8117
Hillsboro	058.08	5.2020	8.6399	2.7399	16.5818
	070.02	5.4115	3.0439	2.7399	11.1953
	070.03	5.4115	5.0191	2.8814	13.3120
	070.04	5.4115	3.0439	2.7399	11.1953
	070.05	5.4115	5.0191	2.8814	13.3120
	070.07	5.4115	5.0191	2.8814	13.3120
	070.13	5.4115	5.0970	3.1937	13.7022
North Plains	070.14	4.5055	8.0963	2.8814	15.4832
North Plains	070.15	4.5055	8.0963	2.8814	15.4832
North Plains	070.17	4.5055	6.1211	2.7399	13.3665
North Plains	070.22	4.5055	8.0963	2.8814	15.4832
North Plains	070.23	4.5055	8.0963	2.8814	15.4832
	088.02	5.2489	5.0191	4.4372	14.7052
	088.03	5.2489	5.0191	4.4372	14.7052
	088.04	5.2489	3.0439	4.2957	12.5885

City	Code Area	School (Operating)	General Gov (Operating)	Excluded From Limitation	Tax Rate Total
Wilsonville	088.08	4.7417	8.2395	4.8346	17.8158
	088.09	5.2489	6.7738	4.8346	16.8573
Sherwood	088.10	4.8553	9.2755	4.6003	18.7311
	088.11	5.2489	6.7738	4.8346	16.8573
Sherwood	088.12	4.8553	7.2897	4.4694	16.6144
	088.13	5.2489	5.2117	4.8346	15.2952
	088.14	5.2489	5.0191	4.4372	14.7052
Tualatin	088.15	5.2489	7.4782	5.4260	18.1531
Tualatin	088.16	5.2489	5.5030	5.2845	16.0364
	088.17	5.2489	4.7986	4.6931	14.7406
Wilsonville	088.18	4.7417	8.2395	4.8346	17.8158
Sherwood	088.20	4.8553	9.2755	4.6003	18.7311
Sherwood	088.21	4.8553	9.0531	4.2327	18.1411
Sherwood	088.22	4.8553	9.0531	4.2327	18.1411
Sherwood	088.25	4.8553	9.2755	4.6003	18.7311
Sherwood	088.26	4.8553	9.0531	4.2327	18.1411
Tualatin	088.28	5.2489	7.4782	5.4260	18.1531
	088.29	5.2489	5.2117	4.8346	15.2952
Sherwood	088.30	4.8553	9.2755	4.6003	18.7311
Sherwood	088.31	4.8553	7.2897	4.4694	16.6144
Sherwood	088.32	4.8553	9.2755	4.6003	18.7311
Sherwood	088.33	4.8553	9.0531	4.2327	18.1411
Wilsonville	088.34	4.7417	8.2395	4.8346	17.8158
Wilsonville	088.35	4.7417	8.2395	4.8346	17.8158
Wilsonville	088.38	4.9050	8.2911	4.8346	18.0307
	088.39	5.2489	5.0191	4.4372	14.7052
Wilsonville	088.40	4.7417	8.2395	4.8346	17.8158
	088.43	5.2489	5.2117	4.8346	15.2952
Wilsonville	088.44	4.7417	8.2395	4.8346	17.8158

City	Code Area	School (Operating)	General Gov (Operating)	Excluded From Limitation	Tax Rate Total
Wilsonville	088.45	4.7417	8.2395	4.8346	17.8158
Wilsonville	088.46	4.7417	8.0469	4.4372	17.2258
Wilsonville	101.01	5.7136	8.8237	4.3345	18.8718
	101.02	7.0199	5.2117	4.3345	16.5661
Wilsonville	101.03	5.8769	8.8753	4.3345	19.0867
	101.04	7.0199	5.2117	4.3345	16.5661
Wilsonville	101.05	5.8769	8.8753	4.3345	19.0867
Portland	104.17	7.2846	9.6424	5.9479	22.8749
Portland	104.18	7.2846	9.6424	5.9479	22.8749
	104.21	8.0085	8.0811	3.6913	19.7809
Beaverton	104.24	8.0000	10.7535	3.8729	22.6264
Beaverton	104.25	8.0000	10.7535	3.8729	22.6264
	117.02	5.4091	3.0439	1.8826	10.3356
Gaston	511.01	5.4860	11.4206	2.4379	19.3445
	511.02	5.4860	4.3205	2.4379	12.2444
	511.03	5.4860	4.8060	2.4379	12.7299
	511.05	5.4860	4.8060	2.4379	12.7299
	511.06	5.4860	3.0439	2.4379	10.9678
	511.07	5.4860	3.0439	2.4379	10.9678
	511.08	5.4860	4.8060	2.4379	12.7299
Gaston	511.09	5.4860	11.4206	2.4379	19.3445

School District Name	Tax Code Prefix
Banks School District	013
Beaverton School District	050, 051, 052
Forest Grove School District	015
Gaston School District	511
Hillsboro School District	001, 007, 029, 039, 058, 070
Lake Oswego School District	017
Newberg School District	046
Portland School District	051, 104
Scappoose School District	117
Sherwood School District	088
Tigard / Tualatin School District	023
Vernonia School District	049
West Linn / Wilsonville School	101

2020-21 School Districts in Washington County

2020-21 Cities in Washington County

City	Tax Code Areas	
Banks	013.06, 013.08, 013.09, 013.19, 013.20, 013.25	
Beaverton	023.61, 039.05, 051.51, 051.58, 051.59, 051.60, 051.61, 051.62, 051.82 051.84, 051.90, 051.91, 051.92, 051.93, 052.26, 052.43, 052.71, 052.72 052.73, 052.75, 052.76, 052.77, 104.24, 104.25	
Cornelius	007.19, 007.26, 007.28, 007.29, 007.52, 007.56, 007.57, 015.08, 015.12 015.29, 015.38	
Durham	023.87	
Forest Grove	015.13, 015.18, 015.19, 015.22, 015.24, 015.25, 015.33	
Gaston	511.01, 511.09	
Hillsboro	001.12, 001.16, 001.17, 001.19, 001.34, 001.38, 001.39, 001.53, 001.58 001.61, 007.01, 007.30, 007.31, 007.34, 007.42, 007.45, 007.49, 007.50 007.53, 029.07, 029.10, 029.12, 029.13, 029.14, 029.28, 029.32, 051.47 051.69, 051.81, 058.06, 058.08	
King City	023.86, 023.92	
King City (Phase-In)	023.94	
Lake Oswego	017.07	
North Plains	001.49, 001.50, 001.54, 070.14, 070.15, 070.17, 070.22, 070.23	
Portland	023.60, 052.28, 052.35, 052.36, 052.40, 104.17, 104.18	
Rivergrove	017.01, 017.04	
Sherwood	088.10, 088.12, 088.20, 088.21, 088.22, 088.25, 088.26, 088.30, 088.31 088.32, 088.33	
Tigard	023.02, 023.08, 023.12, 023.13, 023.18, 023.66, 023.71, 023.73, 023.7 023.75, 023.79, 023.80, 023.81, 023.82, 023.83, 023.89, 023.93, 050.9 051.34, 051.36, 051.44, 051.73, 051.85, 052.31	
Tualatin	017.02, 017.03, 023.05, 023.19, 023.25, 023.76, 088.15, 088.16, 088.28	
Wilsonville	088.08, 088.18, 088.34, 088.35, 088.38, 088.40, 088.44, 088.45, 088.44 101.01, 101.03, 101.05	

Page 252

Glossary of Terminology

Assessed Value (AV)

(See Taxable Assessed Value)

Assessment Date

January 1 at 1:00 a.m. each year. The "as of" date that becomes the basis for valuation of property.

Maximum Assessed Value (MAV)

Maximum Assessed Value (MAV) is generally equal to the prior year Taxable Assessed Value times 103% or the prior year MAV, whichever is greater. MAV was initially established for 1997-98 as equal to 90% of the property's Real Market Value in 1995-96.

Maximum Specially Assessed Value (MSAV)

Maximum Specially Assessed Value (MSAV) applies only to the specially assessed portion of specially assessed property. For 1997-98, it was equal to 90% of the 1995-96 Specially Assessed Value. For subsequent years it was equal to its prior year Maximum Specially Assessed Value times 103%. Beginning with 2002 for farmland and 2004 for forestland, the MSAV is calculated as the prior year assessed value of the specially assessed portion times 103% or the prior year MSAV, whichever is greater.

Measure 5 (M5)

Oregon Ballot Measure 5, passed in 1990, established constitutional limits on property taxes. After a period of implementation, total property taxes levied on any property were limited to a maximum of \$5 per thousand of Real Market Value for all education levies, and \$10 per thousand of Real Market Value for general government. Property taxes beyond these limits are not levied and are said to be "lost to compression."

Measure 5 Value (M5 Value)

Measure 5 value is the value used to calculate the Measure 5 limits. This value differs from Real Market Value for property that is assessed under a Special Assessment program (such as Farm and Forest property, and SIP). For non-specially assessed property, Measure 5 Value is equal to Real Market Value (RMV). For specially assessed property, Measure 5 Value is the sum of the Real Market Value of the market portion of the account plus the Specially Assessed Value (SAV) of the specially assessed portion of the account.

ORS 308.007

ORS 308.146

ORS 310.202

Glossary of Terminology

Measure 50

The voters of Oregon passed an initiative Petition in November 1996 called Ballot Measure 47. This change to the Oregon Constitution provided for a "cut and cap" of property tax assessed values in the State. The cut was a roll back of the value of each property to its 1995 assessed value minus ten percent. The value cap restricted annual increases in assessed value to three percent unless certain changes to the property were made, such as new construction.

The 1997 Legislature found parts of Measure 47 to be unworkable and offered a substitute. Measure 50 provided for the same outcomes as well as additional provisions to enable a smoother implementation. The voters approved Measure 50 as a substitute for Measure 47 in May 1997. The changes in the property tax system were implemented in the 1997/98 tax year. These changes are found under Article XI, Section 11 in the Oregon Constitution.

Real Market Value (RMV)

ORS 308.205

Real Market Value is the value a property would sell for in a competitive market if the property were used in its highest and best use. RMV is the amount in cash that could reasonably be expected to be paid by an informed buyer to an informed seller, each acting without compulsion in an arm's length transaction occurring as of the assessment date for the tax year.

Specially Assessed Value (SAV)

Specially Assessed Value (SAV) applies only to the specially assessed portion of a property. It is the value, specially assessed according to statute, of the specially assessed portion of the account only. Specially assessed property is assessed at less than its full value. Farm use special assessments apply to land used primarily to make a profit in farming. Forestland special assessments apply to land used for growing timber.

Taxable Assessed Value (TAV)

ORS 308.146

Taxable Assessed Value (TAV) is the value to which the billing rates are applied to calculate taxes. For most properties, Taxable Assessed Value is the lesser of Maximum Assessed Value (MAV) or Measure 5 Value (M5). For property that is partially or wholly specially assessed, Taxable Assessed Value is the lesser of: (A) the lesser of MSAV or SAV by land class of the specially assessed portion, plus the lesser of RMV or MAV of the market portion; or (B) account RMV.



155 N. First Ave., Suite 130, Hillsboro, OR 97124 503-846-8741 | www.co.washington.or.us